


### Meeting Summary Merced Wild and Scenic River Plan El Portal Community Workshop

October 27, 2011





# **EXECUTIVE SUMMARY**

# Introduction

The Merced River Plan will provide overarching guidance for river protection and public use within the Merced Wild and Scenic River corridor inside Yosemite National Park. The overall goal of the plan is to "protect and enhance the values for which the river was designated wild and scenic leaving the river unimpaired for future generations." The El Portal Community Workshop was one of six meetings held in October and November 2011 to gather community input on preliminary management considerations and options. This input will be used to develop management alternatives for the Merced River. Draft alternatives will be available for public review in Spring 2012 and will be analyzed in the Environmental Impact Statement to be released in Summer 2012. Community input received during scoping in 2007 and 2009 through 2011; and during the community workshops in Spring 2011 will be considered in developing alternatives. The alternatives will also reflect the findings of the numerous scientific and socio-cultural studies that have occurred over the past year. Ultimately, each alternative must reflect the goals of the Merced River Plan

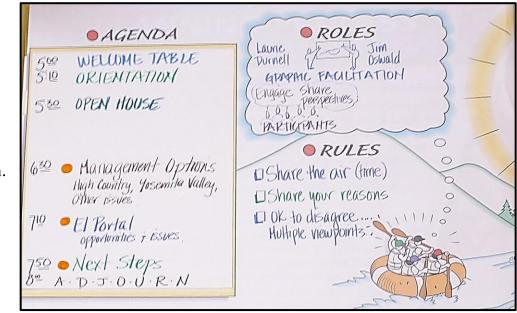
and protect and enhance the river's outstandingly remarkable biological, geologic/hydrologic, cultural, scenic and recreational values, as well as water quality and the river's free flowing condition.

# Merced River Plan: El Portal Workshop

The El Portal Community Workshop for the Merced River Plan was held on October 27, 2011 from 5:00 p.m. to 8:00 p.m. Approximately 25 participants attended the workshop. Most were residents of El Portal, California.

The El Portal workshop had four parts:

• Part 1: Welcome and Orientation (detailed description begins in Appendix 1: Meeting





Notes on page A1-1). This part of the workshop included an overview of the agenda; a description of the workbook including the planning process, Merced River Plan goals, and outstandingly remarkable values; and an explanation of the display board exercise.

- Part 2: Open House Participants reviewed the display boards and the Merced Wild and Scenic River Planning Workbook and commented on the Merced River management options. Participants also used colored dots to identify which options they wanted to discuss in the group discussions. Comments received on the various management options are included in Appendix 2: Display Board Comments beginning on page A2-1.
- Part 3: Small Group Discussion Participants gathered in small groups to discuss the management options of greatest interest to them based upon the placement of their colored dots. The topics that emerged as most important to this group are listed below. Their small group comments are incorporated into this Executive Summary and are included in their entirety in Appendix 1: Meeting Notes, page A1-3.
  - Merced Lake High Sierra Camp (Management Consideration 4)
  - Camping (Management Considerations 7, 12, 14 and 23)
  - Camp 6 Intersection (Management Consideration 15)
  - Meadow Restoration and Informal Trails (Management Considerations 16, 17 and 21)
- Part 4: Large Group Discussion The final part of the meeting was a group discussion about El Portal and the management issues and opportunities unique to the community. The large group comments are incorporated into this Executive Summary and are included in their entirety in Appendix 1: Meeting Notes, page A1-7.

The following sections summarize the key topics of discussion and include comments received on each topic via the display boards, and the small and large group discussions.

### Merced Lake High Sierra Camp

Opinions on the future of Merced Lake High Sierra camp were diverse. Some supported retaining the camp because it concentrates use and provides a wilderness experience for those who may never experience the wilderness in any other way. Others felt the amenities and/or

"Merced Lake High Sierra Camp provides a wilderness experience for those who may never experience wilderness in any other way."

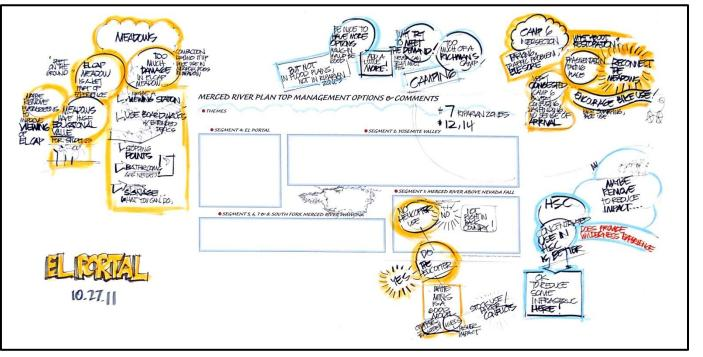


number of beds should be reduced to lessen impacts on vegetation and the designated wilderness.

#### **Stock and Helicopter Use**

Most of the comments about stock use focused on the impacts to riparian areas. Those in favor of reducing stock use suggested rerouting stock trails outside of sensitive areas. A few people were in favor of stock use, stating that it was a historic use, but also agreed that it was important to route stock trails around sensitive riparian areas.

There was mixed support for the use of supply helicopters. Some felt it was a good idea, especially if it reduced stock use on the trails. Several



participants cited other parks where this has been successful. Others felt strongly that it was an inappropriate use for the wilderness.

### Camping

There was overall support for more camping with the general opinion that there is not enough affordable lodging in Yosemite and camping is affordable. Most agreed that it is impossible to meet the demand for camping but there should be more campsites. Several people noted that the existing campsites are over capacity and that new camping should be walk-in, tent only and not require a reservation. One person noted that "even a few more campsites will increase public support for any other changes made in people think their

*"If you increase camping just a little, it will make people think their chances of getting a campsite are better."* 



the plan." Some were concerned that locating new campgrounds in the west valley or at the old Rivers Campground would increase traffic and congestion.

### Circulation, Parking and Bicycle Use

There were disparate comments on these topics but no single point of consensus emerged except that circulation and parking are significant issues. There was some support for various shuttle types. Some felt that all workers should take a shuttle into the Valley. Others felt the bus system should be improved by running more frequently and for longer hours with more stops. This would encourage more use. Most felt that buses entering the valley should also be hybrids. A



number of people stated that the park should do everything it can to promote bicycle use.

### **Meadow Restoration and Informal Trails**

The focus of this discussion was El Cap Meadow. Most people agreed that the meadow was a place where people like to congregate, watch the climbers, picnic, and view El Capitan from the grass. They felt that any improvements added to protect the meadow (boardwalks, etc.) should not preclude use of the meadow. Most agreed there need to be restrooms. Several people



suggested removing some of the trees so El Cap can be viewed from the road. This would reduce the number of people going into the meadow. There was less support for restoration of El Cap Meadow than for making it a place for people.

### **El Portal**

#### Sense of Community

Participants stressed the importance of maintaining El Portal's strong sense of community in whatever changes are proposed.

#### Housing

Participants felt there was a need for more housing in El Portal but it needs to be appropriate. High density housing is inappropriate. The existing housing is a good example of high density that doesn't destroy the community feel.

### Land Use

Several people suggested moving all non-essential office space out of El Portal in order to solve the housing, parking, and commuting issues.

### Parking and Transportation

There was a general sentiment to avoid having visitor parking in El Portal stating that if people have already driven as far as El Portal they are unlikely to stop and take a bus. A few comments addressed improving the bus system by increasing frequency and hours of operation. If the buses ran more frequently, they would not need to be so large.





### **APPENDIX 1: MEETING NOTES**

### Part 1: Welcome and Orientation

Laurie Durnell of The Grove Consultants International welcomed the group. She stated that the meeting purpose was to gather feedback from the group on some of the management options for the Merced River. Information gathered at this meeting will be used to develop management alternatives for the Merced River.

Laurie provided an overview of the agenda and meeting ground rules and stated that her role as a neutral facilitator was to make sure that all meeting participants were heard. She provided an overview of the workbook including plan goals; the color coding system used throughout the workbook and on the meeting boards; the planning process; and the challenge of balancing the four goals. She stated that comments on the management options would be accepted until November 30, 2011. Participants may write their comments on the last two pages of the workbook and may be submitted at the meeting, at any ranger station or by mail.

Laurie described the preliminary site concepts for various areas in the river corridor and encouraged people to comment on these. She stated that in the Merced River planning process, the community is being involved in developing the options and alternatives. This is a significant difference between the Merced River planning process and other park planning processes where the options and alternatives are developed by staff and brought to the community for feedback.

Jim Oswald, also of The Grove, explained the interactive portion of the workshop. Each participant was to use red and green dots to indicate which management options were most important to discuss at the meeting. Green dots indicated options a participant thought were going in the right direction. Red dots indicated options a participant felt was not appropriate for the park. Participants were asked to explain their dot placement using red and green sticky notes and were also asked to add any options that were not included on the boards. The group then was given approximately an hour to comment on the interactive boards.



National Park Service U.S. Department of the Interior



### Comments

Members of the El Portal Town Planning Advisory Committee requested more meetings like this to address community issues:

- "One night is not enough to digest everything here."
- "Issues addressed in this plan must align with what is happening in El Portal so community uses are not cut out due to decisions made in this plan."
- "The concepts are very detailed."

# Part 2: Open House

Participants spent approximately an hour placing dots and comments on the display boards. Each board addressed one of the river segments and

included an area to comment on the potential management options for that segment. Not all management options received comments. Any comments received on the management options are included in Appendix 2. Comments and dots were also placed on the preliminary site plans for Abbeville Trailer Court and Old El Portal. These are also included in Appendix 2.





Merced River Plan / El Portal Meeting Summary / October 29, 2011 / Appendix 1: Meeting Notes



### Part 3: Small Group Discussions

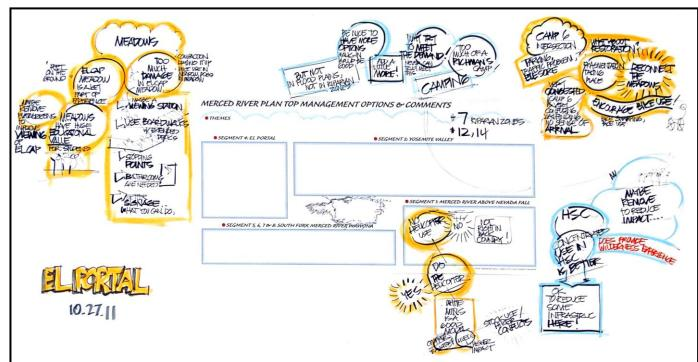
Meeting participants gathered in groups of approximately 5 to 7 people. Based upon the concentration of dots various management options received, the following topics were identified for the small group discussion:

- Merced Lake High Sierra Camp (Management Consideration 4)
- Camping (Management Considerations 7, 12, 14 and 23)
- Camp 6 Intersection (Management Consideration 15)
- Meadow Restoration and Informal Trails (Management Considerations 16, 17 and 21)

Each small group discussed an issue for several minutes and then summarized their comments to the larger group. The graphic above summarizes the small group comments.

### Merced Lake High Sierra Camp

- "Not a lot of support for increased helicopter use but if it decreases stock use it's a good trade off."
- "Concentrated use at Merced Lake High Sierra Camp is OK.



Merced River Plan / El Portal Meeting Summary / October 29, 2011 / Appendix 1: Meeting Notes



Better than the first option. Consider a sacrifice area. Some people who are going there will never have another wilderness experience. People who are looking for a pristine wilderness experience will go elsewhere. Amenities will decrease the number of people and stock."

- "Strong support for increased helicopter option. Use of helicopters in White Mountains provides a good model for Yosemite. Impact of helicopter is transitory but impact of mules is long lasting."
- "Soundscape is an issue jets, motorcycles."
- "Either or isn't an issue. Is it appropriate to have park facilities in the back country?"
- *"Reduce or limit HSC to remove impacts to ground vegetation and the sight of camp on John Muir Trail. Camps are magnets for backpackers."*
- "Trail head quotas large number of people going to one spot limits people from going to other areas."
- "Can see both viewpoints reducing number of beds is good, less of a magnet but it's a way for people who don't normally experience high country to experience it."
- "No helicopters."
- "Stock use is necessary to support camp, it's an historic use, but a conflict with hikers. Build a special trail for stock through sensitive areas."

Following the discussion of Segment 1 and the Merced Lake High Sierra Camp, the discussion evolved into a group discussion on the remaining topics:

### Camping

- "Yosemite will become a rich person's park. If people want to camp and can't afford to stay in facilities, camping is limited."
- "Will never meet demand for campsites and will always have more than six people per site. If you increase camping just a little, it will make people think 'Oh my chances are better.'"
- "Even though you increase campsites you will always be over limit."



- "Need to enforce six person limits."
- "Great to have more camping options available. Have more walk in campgrounds for people who don't plan ahead."
- "Increase camping but not in riparian areas. Camping is one of the best experiences in the park."

### **Camp 6 Intersection**

- "Default parking area where housing area was taken down because people were killed by falling trees. Sensitive area along river, beautiful. Eyesore, traffic problem and it didn't exist before."
- "There aren't enough parking lots. Plan doesn'tshow Camp 6 as being restored."
- *"Fragmentation. View from glacier point look at parking lots and fragmentation. Reconnect meadows and natural processes."*
- "Summer gridlock 2 hours from entry to village. Left turn at Camp 6 intersection no sense of arrival. To right buses. Visitor center is unattainable unless you park. Most visitors go all the way to village and think 'I guess we're here.' No sense of arrival."
- "Do whatever we can to encourage bike use."
- "Have free bikes and bike swapping stations."

### **Meadow Restoration and Informal Trails**

- "Sad to see destruction in El Cap Meadow."
- "Viewing station or boardwalk. Road going down El Cap straightaway is big problem with meadow. Water isn't getting across. Compaction from road."
- "Bicycling across meadow. Dogs. Impact of large visitation."



Merced River Plan / El Portal Meeting Summary / October 29, 2011 / Appendix 1: Meeting Notes



- "El Cap meadow is inspiring. Continue to provide an opportunity for people to put their feet on ground and lie down."
- "Stoneman Meadow boardwalks really helped."
- "In El Cap would boardwalks not let people picnic in meadow? People should be able to picnic, lay down on a blanket."
- "Need viewing platform to watch climbers areas of meadows impacted by people wanting to watch climbers."
- "Meadows as teaching tool for Yosemite Institute. Great place to bring students. Use fencing and boardwalks. Extension of boardwalk as viewing platform is good. Provides an opportunity. Transitional stopping place."
- "El Cap Meadow people want to stay in meadow to stare at El Cap. Put in bathrooms (a number of people voiced agreement). Think of it as El Cap Lawn. Pretty deteriorated. This meadow is special for something other than vegetation."
- "Better signage about where to go. Few designated areas for people to walk. Use this area for picnics, etc."
- "Makes sense to eliminate trees so people can see El Cap from the road. This will help people not go into meadow."



### Part 4: Large Group Discussion – El Portal

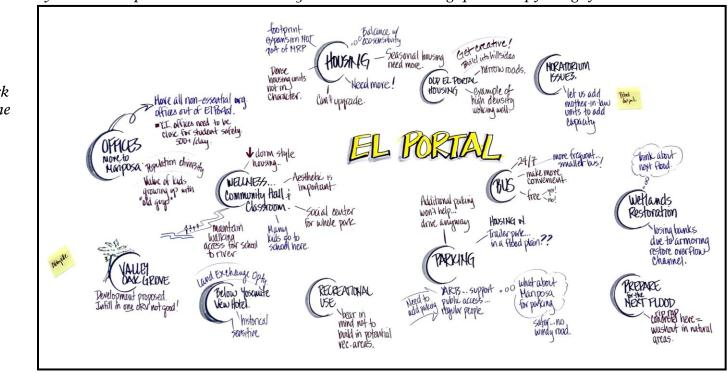
The last segment of the meeting addressed issues of concern in El Portal. Jim Donovan of the National Park Service presented the preliminary site concepts and stated that these concepts were a reflection of comments heard during scoping. Laurie Durnell of The Grove then asked the group to comment on the most significant issues that the planning staff should be aware of as they proceed with developing the alternatives. Several common themes brought up by the group are summarized in the graphic below:

### El Portal's Sense of Community

• "We value the community feel and the deep seated long term care of the park in El Portal. Bring wellness to the community – revamp the community hall. Revamp old schoolhouse – it's a good classroom/meeting space. Keep feeling of Old El Portal.

Dorm style housing isn't appropriate."

- "Let El Portal support the park but don't lose the feel of the community."
- "Consider the nexus between schools and daycare."





### **Need for Housing**

- "Housing in El Portal a good example of high density without a lot of destruction."
- "Areas ignored due to archeological impacts could be restored in a sensitive way. Building into hillside instead of taking down hillside. Opening up lots. Get around the regulations."
- "There are 80 private houses in El Portal. It is important to have kids go to school where there are older people. Often in a company town you don't have that. El Portal has a diverse population."
- "Need for more housing in El Portal. Needs to be well placed. Shortage no opportunity. There was a staff of 12 and two seasonal beds they had to find housing in people's homes, etc."
- "Not supportive of condensed housing in El Portal community center. Plan should enhance what is here."
- "No matter what we say, are those dense housing units going to be built anyways?"
- "Building of private homes this shouldn't be a part of Merced River Plan. Moratorium on expanding homes in El Portal."
- "If we are looking at adding housing then encourage current owners to add mother in law units. If we want to add capacity, let owners add."

### Land Use

- "Moving office space to Mariposa makes sense DNC, NPS and Yosemite Institute."
- "Housing, parking, commuting, and busing interrelated move all non-essential offices to Mariposa or Oakhurst. This will solve parking, housing, and commuting issues. Needs to come with good busing. Move offices out then people can find own housing."

### Parking and Transportation

• "YARTS – critical to have parking here – controversial in trailer court area. Might lose habitat and trees but it protects park. Need parking. Consider social equity and environmental justice so regular people can take the bus into the park. This is a tradeoff."



- "Parking proposal for trailer park in a flood plain why put more housing in there?"
- "Parking and transit from here to park. Why does parking have to be here and not in Mariposa. Why should people drive the extra miles up here. Give the business to Mariposa. Don't want this business here."
- "Parking will adding parking do any good? If people have already driven here will they stop and park."
- "Look at bus system. To encourage people not to drive it must be 24-7 and run frequently. Needs to be more convenient to take the bus. Should be free."
- "If bus is that frequent, vehicles don't have to be so big."
- "El Portal Elementary School. Maintain walking access to river from El Portal Elementary School."

### **Resource Protection and Enhancement**

- "In the former river plan there was a potential land exchange downstream. This is the only place in entire river canyon where a railroad wasn't built. Help preserve that area."
- "Positive part of El Portal plan restoring wetlands and El Portal Channel old river and flood overflow channel. Losing bank down below when there are floods. Restoring that channel would be helpful in a flood. Investigate this. Wetlands get groundwater from river."
- "Restore Greenmeyer Sand Pit too."
- "History repeats itself. Be proactive and prepare for next flood. Grouted riprap sends energy down to the next natural area that then washes out."
- "Ogder's Oil site is also in a flood plain not a good location."

### **Other Comments**

• "County wants to do an overview of possible recreation sites. Don't put things on sites that could have a better use for recreation."



• "Town planning advisory committee – part of the county with NPS representatives. Only committee members show up. Have a meeting before the comment deadline and look at more detail at planning issues. Look at bulletin board for agendas and meeting times."



## **APPENDIX 2: DISPLAY BOARD COMMENTS**

### **SEGMENT 1: Merced River Above Nevada Fall**

#### Visitor Use Management Program

Management Consideration 1: Segment 1 Wilderness Trails: High Encounter Rates Management Option 1A: Reallocate wilderness permits to reduce use on this trail.

• "The Half Dome permit system may reduce crowding at Little Yosemite Valley."

#### Management Consideration 2: Recreational User Conflicts General Comments

- "Helicopter use is not supported by all."
- "Stock use is an historic use in the park but need properly built trails that bypass sensitive areas."
- "Against reducing beds at high camps. Having camps opens up use to older people that don't want to carry heavy packs."
- "Build a causeway or alternative stock route around wet meadow areas."
- "Can stock be given their own trail or brought to camps via a different route? Save riparian trail for hikers."
- "Limiting any impacts on trails by stock would be welcome. Seeing stock, scat, and the trail impacts from heavy animals does not contribute to a wilderness experience."

Management Option 2C: Reduce the extent of trails maintained for stock in this area, thus reducing the number of stock needed to maintain them.

- "This seems to go against the idea of wilderness."
- "Helicopters are used in the White Mountains effectively and you only have to do it a couple of times. Less overall impact on visitor experience and wilderness than mule trains."



#### Land Uses and Associated Development

#### Management Consideration 4: Merced Lake High Sierra Camp: Wilderness and ORV Impacts General Comments:

- "People like to be near infrastructure they camp near bear boxes, etc."
- "Consider Merced Lake High Sierra Camp a sacrifice area."
- "Merced Lake High Sierra Camp reducing amenities is supported."
- "Concentrated use at Merced Lake High Sierra Camp OK, better than dispersing use."
- "If increased helicopter use, decrease stock on trails and stock impacts to experience and trail."
- "In favor of reducing number of beds."
- "Keep Merced Lake High Sierra Camp separate from quotas for backpackers. No reduction in backpackers."

### **SEGMENT 2.1: East Yosemite Valley**

#### **General Yosemite Valley Comments**

- "Maintain pullouts for climber access."
- "Create infrastructure to make "free-hikes" as easy and user friendly as possible."
- "Do everything possible to encourage bike use. Free bikes, bike lanes."
- "Bike lanes on roads, not on walkways."
- "Housing in El Portal and Valley; bikes; Segment 2.1; Bus noise; Parking and changing trailer court access for climbing."
- "Reduce or eliminate stock use in the valley or up to Nevada Falls. It is dangerous on steep trails and breathing in horse and mule dung dust is absolutely disgusting."
- "What is difference between "day use reservation" and day use permit? On page 27 it is presented as two separate questions."



- "Require all vehicles to follow muffler laws. No un-muffled motorcycles."
- "I support closing the gates when visitor numbers are too high."
- "Assumption that the public will always visit in cars."
- "Parking demand is a result of inadequate public transit. Employee transport?"
- "Make entrance stations two lanes. Prohibit workers from parking in Yosemite Valley. Provide free commuter buses for all agency workers (NPS, Yosemite Institute, Yosemite Conservancy etc.) with buses and small vans."

### **Ecological and Natural Resource Values**

Management Consideration 6: Clarks Bridge to El Camp Bridge: Large Woody Debris Management General Comments:

- "What about floating large wood downstream to un-impacted locations?"
- "Is rafting the main reason for removal of large wood?"
- "Allow boating, educate the public about dangers, discontinue DNC boating and keep large woody debris natural."

#### Management Consideration 7: Riparian Zone: Campsites

Management Option 7B: Delineate parking and tent pads and locate as far from the river as possible. Design river access points in resilient locations.

• "What is meant by delineation? Fences? I don't like that idea because I'm not confident it would keep people out effectively."



#### Visitor Use Management Program

#### Management Consideration 9: Valley: Camping Demand

Management Option 9B: Identify new campground locations or expand existing campgrounds outside of the valley.

• "Like at White Wolf? Not in support of more <u>in</u> the valley."

#### **Other Comments:**

- "Even a few more camping areas will increase public support for any other changes made under the plan."
- "We will never be able to meet camping demand in the valley but it would be nice to provide some more sites. The sites we already have are over capacity because more than six people per site camp on a regular basis. I'm sure this will still occur if we add more sites. Is the park prepared to actually enforce the limits to not go over user capacity?"

### SEGMENT 2.2: Yosemite Village Area

#### **Ecological and Natural Resource Values**

Management Consideration 11: Housekeeping Camp: Riparian and Flood Plain Impacts

Management Option 11B: Keep all sites, delineate river access in resilient locations and restore riparian area.

• "At least some of this may have already been done."

Management Consideration 12: Upper and Lower Rivers Campground Areas: 1997 Flood Impacts

Management Option 12A: Provide visitor use opportunities only in the northern part of the former campgrounds.

• "This sounds great but realistically, many campgrounds will be out of the ordinary high water mark/riparian zone?"

Management Option 12B: Restore visitor use opportunities throughout the entire area of the former campgrounds.



• "It would be great to use the rivers area for visitor use since it's just been a construction zone for years. However, it will add a great deal more people trying to get through the Camp 6 intersection."

#### Visitor Use Management Program

#### Management Consideration 14: Valley: Camping Demand

#### General Comments:

• "Add more camping but not RV. Make it walk in and not reservation based. Tent only."

#### Land Uses and Associated Development

#### Management Consideration 15: Camp 6 Intersection: Congestion

General Comments:

- "Camp 6 overflow parking was a housing area that was supposed to be restored. Then it became a construction staging area. Now there is no option to change the use and restore."
- "We need a better bus system that operates 24/7 during peak season and runs every 15 to 30 minutes between 8AM and 7PM from Mariposa to the Valley. The bus needs to be frequent enough so people won't feel their time is impacted if they take it that's the only way."
- "All buses that come into Yosemite National Park should be mandated hybrid. Decrease noise pollution."
- "Bring employee housing in the Valley up to code and make it aesthetic."
- "Encourage bikes! Supply free-bikes and have drop off stations."
- *"Consider removing Camp 6."*

Management Option 15A: Design a roundabout and pedestrian undercrossing to address intersection performance.



- "How do you plan to prevent the under crossing from flooding in winter and spring when this intersection is normally pretty wet from the creek?"
- "Love the idea of a roundabout but would it confuse American visitors? Europeans would probably be fine."

### Segment 2.3: Yosemite Lodge Area

#### **Ecological and Natural Resource Values**

#### Management Consideration 17: Swinging Bridge: Riparian Impacts

Management Option 17A: Redesign picnic area in its current location to better manage visitor use.

• "I am not in favor of parking on the south side of Southside Drive due to safety considerations."

#### Management Option 17B: Retain existing picnic area. Designate as formal river access point.

• "Excellent access directly across bridge. Huge sand bar."

#### Other Comments:

- *"Fences never work."*
- "Keep Swinging Bridge picnic area and improve Sentinel access and delineation."
- "No development/boardwalks in El Cap Meadow."

#### Visitor Use Management Program

#### Management Consideration 18: Yosemite Valley: Paddling and Floating

• "Allow paddling, no permits but do not allow commercial/concession paddling. Educate for personal paddling. Keep LWD and the river natural."



#### Management Consideration 19: Valley: Camping Demand

Management Option 19A: Develop new campgrounds in one or more areas.

• "Don't like East of Yosemite Lodge but others seem like reasonable locations."

#### Management Option 19C: Do not add more camping in Yosemite Valley.

• "More non reservation camping and tent only."

#### Land Uses and Associated Development

#### Management Consideration 20: Yosemite Lodge: Intersection Congestion

• "Would the electronically controlled intersection take into account vehicles at one time? Traffic density."

### Segment 2.4: West Yosemite Valley

#### **Ecological and Natural Resource Values**

#### Management Consideration 21: El Cap Meadow: Informal Social Trails General Comments:

- "Please no boardwalks in or development in this magical meadow."
- "Maintain pullouts for climber access."
- "Have a bike lane and free-bike station. Do everything we can to encourage biking."
- "El Cap Meadow seems ecologically irrelevant but is one of the best places for a picnic. Needs bathrooms"
- "All shuttle stops need a bathroom. Yosemite Valley is up to its ears in poop. Especially El Cap Meadow. Ick!"
- "Visitors should be allowed to pull off road and swim. Boulders limit parking so where are the visitors to park?"



• "El Cap Meadow is always going to have use. It's El Cap!"

#### Visitor Use Management Program

#### Management Consideration 22: West of Pohono Bridge: River Access

• "Illegal to cut off river access when no public need to do so."

#### Management Consideration 23: Valley: Camping Demand

Management Option 23A: Develop new campgrounds in one or more areas.

- "Keep public camping at east end."
- "Camping on west end will make traffic worse unless frequent shuttles offered."

#### Management Option 23C: Do not add more camping to Yosemite Valley.

• "Add walk in campground for tent only camping."

#### Land Uses and Associated Development

Management Consideration 25: Sentinel Beach Picnic Area: Visitor Experience

Management Option 25B: Remove raft take-out access to accommodate expansion of picnicking.

- "DNC raft takeout is bad. Buses bad get rid of raft buses. Can you imagine picnicking near an idling bus?"
- "How would parking delineation occur?"

Management Option 25C: Relocate picnic/day use sites to accommodate raft take-out only.

• "Seems like bus idling could be easily solved- make it illegal to do so."



### Segment 4: El Portal

**General Comments** 

- "El Portal Community Hall Make two-story with rooms upstairs for music lessons, Boy Scouts and office space for El Portal Community Association."
- "Have a bike lane between trailer court and Old El Portal and between Old El Portal and new El Portal."

Management Consideration 27: Infrastructure: Valley Oaks Impacts

• "Need to support recruitment in original habitat location."

Land Uses and Associated Development

Management Consideration 28: Maintenance Administrative Complex: Roadside Parking

Management Option 28B: Relocate parking from river's edge. Build new parking east of Foresta Road at the Administrative Facility.

• "Add BMPs to this option too."

### Segments 5, 6, 7 and 8: South Fork Merced River Wawona

No comments were placed on the interactive boards for these river segments.




### **Yosemite Lodge Concept Comments**

1 – Redesign and relocate but do not excavate Mother Earth.

### Yosemite Village and Camp Six "T" Intersection Option Comments

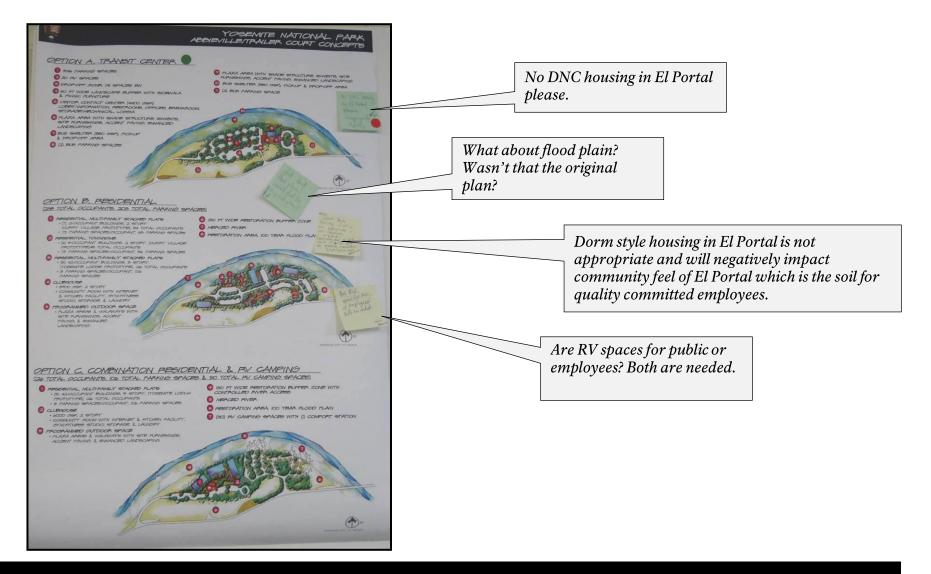
These actions do very little to restore function, reduce fragmentation, or keep development out of floodplain.



Merced River Plan / El Portal Meeting Summary / October 29, 2011 / Appendix 2: Display Board Comments

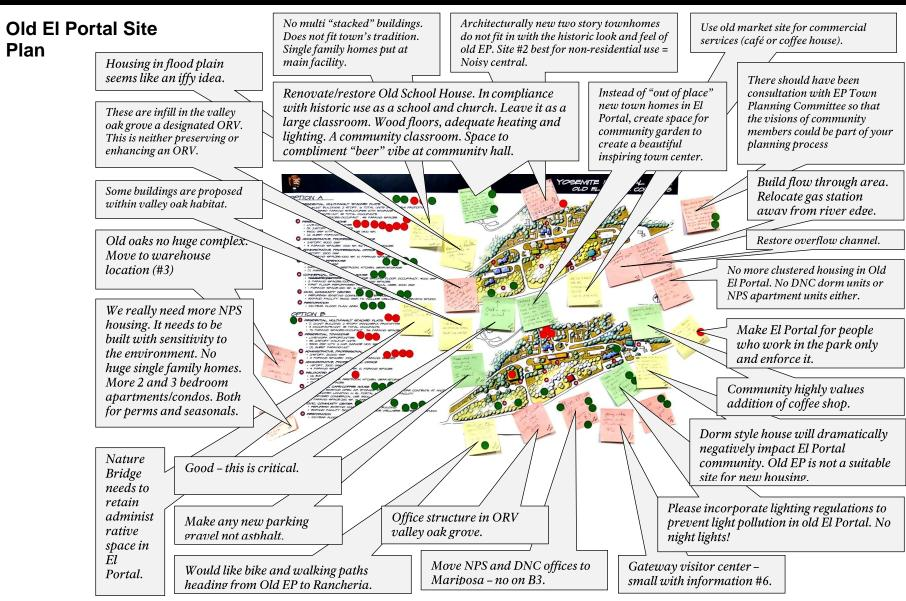


### **Abbeville Trailer Court Site Plans**



#### National Park Service U.S. Department of the Interior






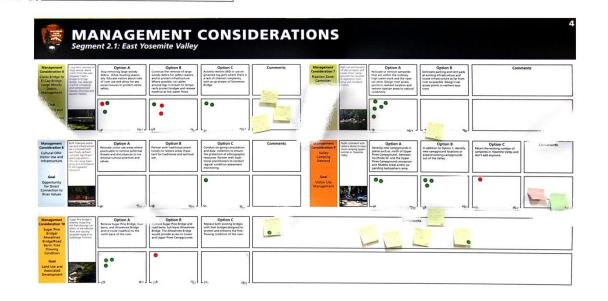
Merced River Plan / El Portal Meeting Summary / October 29, 2011 / Appendix 2: Display Board Comments

..

Goal and Use and Associated








Option D Convert MLHSC to out camp, in which ALL st


Merced River Plan / El Portal Meeting Summary / October 29, 2011 / Appendix 2: Display Board Comments

•

page A2-13




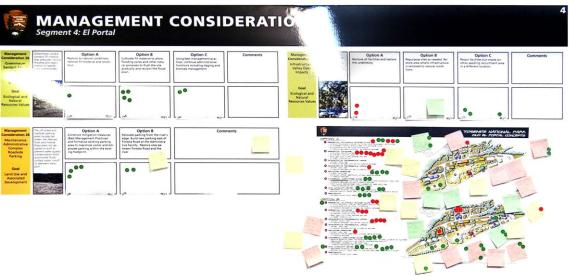




Merced River Plan / El Portal Meeting Summary / October 29, 2011 / Appendix 2: Display Board Comments







Merced River Plan / El Portal Meeting Summary / October 29, 2011 / Appendix 2: Display Board Comments

page A2-15



