# Yellowstone Bird Program 2009 Annual Report



Peregrine falcon with three young

Lisa M. Baril Biological Science Technician

Leslie Henry Biological Science Technician

**Douglas W. Smith** Senior Wildlife Biologist



Suggested citation:

Baril, L.M., L. Henry, D.W. Smith. 2010. Yellowstone Bird Program 2009 Annual Report. National Park Service, Yellowstone Center for Resources, Yellowstone National Park, Wyoming, YCR-2010-04.

## **Executive Summary**

From April–July of 2009, we monitored 23 peregrine falcon eyries for evidence of breeding. Nineteen territories were occupied by a breeding pair, 14 of which were successful fledging 28 young. Four nest sites failed and 1 was documented as unknown. The remaining 4 territories were unoccupied. Nest success, productivity, and brood size averaged 78%, 1.56, and 2, respectively. All three measures indicate an increasing population that may act as a source for repopulation of other areas. The 2009 monitoring effort represents a significant improvement over 2008 in large part due to visiting raptor ecologist Joel Pagel, volunteer Katy Duffy, and a second seasonal bird staff member. Continued monitoring of peregrines will be essential to maintain the longterm dataset, comply with post-delisting monitoring plans, and evaluate potential climate change effects on this sensitive species which serves as barometer for environmental contaminants and avian communities. Potential future research includes collecting eggshell fragments, addled eggs, and feather samples from nest sites for chemical contamination analysis-a renewed threat to continued peregrine recovery due to contaminants including DDT/DDE, PCBs, Dioxins, and polybrominated diphenly ethers (PBDEs).

Bald eagle surveys were conducted via fixed-wing aircraft. We found 15 occupied bald eagle nests, 40% of which successfully fledged a total of eight eaglets. While the overall bald eagle population remains relatively stable in Yellowstone National Park (YNP), decreased reproductive success has been observed for eagles nesting in the Yellowstone Lake area in recent years, possibly due to reductions in cutthroat trout abundance, human disturbance, climate change, or other unidentified variables. In 2009, none of the nine nests in the Yellowstone Lake area fledged young while the six nests elsewhere in YNP were all successful. The 26-year average productivity of 0.68 is slightly below the 0.7 estimated to maintain a stable population. The low nest success in the Yellowstone Lake area significantly influences this measure.

Osprey surveys were conducted in conjunction with bald eagle surveys. We monitored 27 nests of which 48% successfully fledged a total of 28 young. Reproductive measures for osprey declined throughout Yellowstone from 1987–2003; however, osprey reproduction has increased since 2003 parkwide. Only four osprey pairs nested on Yellowstone Lake and, similar to bald eagles, none were successful. The 23-year average productivity for YNP is 0.78, significantly lower than the 0.95 minimum estimated productivity required to maintain a stable population. A study to examine the relationship between prey availability (i.e. fish) and osprey and bald eagle nest success between the lake trout influenced region of Yellowstone Lake and elsewhere in the park unaffected by lake trout predation of cutthroat trout is currently underway.

Trumpeter swans were monitored during the midwinter and autumn tri-state count in YNP, the Paradise Valley, and on

Hebgen Lake. We counted 144 swans total during the midwinter survey, including 88 adults and two cygnets in Yellowstone. We counted 24 swans total during the autumn survey, including four adults and no cygnets in Yellowstone. We were unable to survey Riddle Lake, the Firehole, and Madison Rivers due to dense fog; however, since swans are closely monitored throughout the breeding season we are confident that a pair of swans present on Riddle Lake were not included in the count, and that swans were not present on the Firehole and Madison Rivers. During the breeding season we found two pairs of nesting swans, one on Grebe Lake and the other on Riddle Lake; however, both nests failed during the incubation stage for unknown reasons. Due to the low population and productivity in YNP all areas where swans currently nest or any area where a pair of swans is observed early in the breeding season that may indicate future nesting will be closed until August 15.

We surveyed colonial nesting birds on the Molly Islands, including Caspian terns, American white pelicans, double-crested cormorants, and California gulls. The nesting success of doublecrested cormorants and American white pelicans appears to be stable despite large year-to-year variability in weather and lake water levels. American white pelicans fledged 54 young, while double-crested cormorants fledged 30 young. However, nest initiation and success by Caspian terns and California gulls are decreasing on the islands, with neither species initiating nests during 2009. Common loons were surveyed at 11 historically occupied sites during late July and August. We counted 12 adults at six of the lakes surveyed and four loonlets at three of the lakes. The number of adults observed in YNP remains stable; however, nesting pairs and fledglings have decreased since 1987.

We surveyed three routes for the breeding bird survey, which is an international survey designed to index bird population trends over time. We observed 79 species and 1844 individual birds across the three routes during 2009. We also continued a three-year field study of willow-songbird relationships initiated by Montana State University to establish a long-term songbird dataset and fill a gap in the knowledge of songbird bird communities in the park.

We began new surveys in areas that had recently experienced forest fire. Given possible affects of global warming and a drying climate more frequent forest fires may occur and several species of birds, especially cavity nesters, use burned trees as habitat. To address this change we initiated transects to sample birds in areas 3–5 years after a burn.

The YNP bird program participated in the first Bioblitz to occur in YNP which was held in August. Participants recorded 80 species across the survey region during the 24-hour event.

Finally, notable birds observed in YNP this year included a hooded warbler, Vaux's swift, Ross's goose, and white-winged dove—all of which were far outside of their normal range.

## **Table Of Contents**

Executive Summary
Introduction
2009 Breeding Season Weather
Climate Change
<b>Raptor Monitoring Program</b>
Visiting Raptor Ecologist6
Peregrine Falcon6
Monitoring Peregrine Falcons
Peregrine Falcon Reproduction7
Potential Future Peregrine Falcon Research
Bald Eagle
Bald eagle monitoring8
Bald eagle reproduction
Osprey9
Osprey monitoring
Osprey reproduction9
Osprey and Bald Eagle Research9
Other Raptors9
Wetland Bird Monitoring Program10
Trumpeter Swans
Monitoring Trumpeter Swans 10
Winter Count of Trumpeter Swans 10
Trumpeter swan reproduction11
Autumn Trumpeter Swan Count 11
Trumpeter Swan Management 11
Trumpeter Swan Research 12
Colony Nesting Birds12
Monitoring Colonial Nesting Birds12
Colonial Nesting Birds Reproduction12

Common Loon	13
Common loon Monitoring	13
Common loon survey results	13
Common Raven	13
Passerine and Woodpecker Monitoring Program	14
Willow Songbird Study	14
Willow-Songbird Monitoring	14
Willow-songbird monitoring results	15
Breeding Bird Surveys	15
Forest Burn Surveys	15
Forest burn monitoring strategy	15
Forest burn monitoring results	16
Bioblitz	17
Owl Surveys	17
Diurnal bird surveys	17
Survey results	17
Owls:	17
Diurnal Birds:	18
Observed Species 8/28-8/29	18
2009 Noteworthy Birds	18
Acknowledgments	19
Appendix A	19
Appendix B	20
Appendix C	20
Appendix D	21
Literature Cited	23

## Introduction

Over 300 species of bird have been observed in Yellowstone National Park (YNP) over the last 20 years, roughly half of those recorded as regular breeders. YNP is surprisingly rich in bird diversity given the harsh environmental conditions experienced here. The variation in elevation and broad array of habitat types found within YNP contributes to the region's relatively high diversity. The YNP bird program monitors a small portion of its breeding bird species with the broad goal of gathering information (e.g. reproduction, abundance, habitat use) on multiple species from a wide variety of avian taxonomic groups as well as to maintain long-term datasets (>20 years) for several species. Maintenance of long-term monitoring efforts will help inform us of any climate change effects on YNP's bird community and may guide future management decisions in mitigating the effects of climate change to conserve avian resources in the park. The bird program is divided into three broad classes meant to include species representative of YNP's diversity: the raptor monitoring program, the wetland bird monitoring program, and the passerine and woodpecker monitoring program.

Bald eagle, peregrine falcon, and osprey are monitored by the Raptor Monitoring Program. With the removal of the peregrine falcon and bald eagle from the Federal List of Endangered and Threatened Wildlife and Plants in 1999 and 2007 respectively, there are currently no federally listed bird species in YNP. However, monitoring efforts for these species will continue to contribute to YNP's long-term dataset and to meeting the monitoring obligations outlined in the US Fish and Wildlife Service (USFWS) post-delisting monitoring plans, per the Endangered Species Act.

The trumpeter swan, common loon, and colony nesting species, including the double-crested cormorant and American white pelican, are included in the wetland bird monitoring program. The trumpeter swan is of particular concern in YNP due to low population and reproductive success during the last several decades and is studied through collaborative efforts with Montana State University and Eastern Kentucky University to help establish causal factors for observed declines.

The breeding bird survey, willow-bird survey, and the newly added forest-burn survey are part of the passerine and woodpecker monitoring program. This program was recently expanded to fill the gap in knowledge regarding passerine and woodpecker abundance and habitat use in YNP since species in this group represent the majority of species found within YNP. This report summarizes data gathered for these programs during 2009.

## **2009 Breeding Season Weather**

Average monthly temperatures from April through August were consistent with the 30-year average monthly temperatures (Figure 1). Monthly precipitation was also consistent with the 30-year average for most months except during April and June when precipitation was 118% and 143% greater than normal (Figure 2). Date of ice break-up on Yellowstone Lake occurred on May 27, a week earlier than during 2008, but was consistent with the 30-year average date of May 23. Maximum Yellowstone Lake water levels occurred on July 2, consistent with the 30-year average date of maximum water level of June 29.



Figure 1. Monthly temperatures for the Lake weather station during the core breeding season (April–August). Data provided by Snowcap Hydrology, Bozeman, Montana.

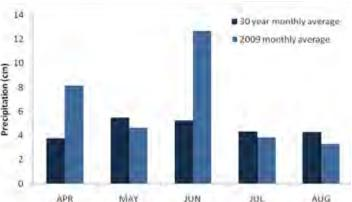


Figure 2. Monthly precipitation for the Lake weather station during the core breeding season (April–August). Data provided by Snowcap Hydrology, Bozeman, Montana.

## **Climate Change**

Dramatic changes in global climate caused by anthropogenic activities during the last century is undisputable. Earth surface temperatures have increased above and beyond that expected under natural climate change. In the Rocky Mountain region warmer temperatures have led to reduced winter snowpack, increased winter precipitation falling as rain (Barnett et al, 2008), earlier (Stewart et al., 2005) and greater (Lins and Slack, 1999) peak stream flows, and changes in the phenology of flowering plants (Cayan et al, 2001). Within YNP however, it is largely unknown how climate change has affected ecosystem processes. In order to protect YNP's resources it is vital to be able to detect changes in ecosystem function so that appropriate management action can be taken. Birds have been touted as bioindicators of climate change because of their sensitivity and relatively rapid response to shifts in seasonal weather patterns. For example, climate change has been shown to influence migration patterns, population size and distribution, and the timing of reproduction and nest success (Crick, 2004). Furthermore, climate change is expected to increase the frequency and intensity of extreme climatic events that may lead to increases in outbreaks of avian disease vectors such as mosquitoes and viruses like West Nile Virus.

Of particular concern are alpine and wetland bird species since these habitat types are expected to diminish as temperatures increase. Approximately 30% of bird species that breed in YNP depend on wetland habitat. The trumpeter swan and common loon are two wetland-dependant species that have experienced declines in population (swans) and reproduction in recent decades that may be attributed to climate change. While YNP has long-term reproduction information for several species, there is little data on nesting chronology, an important indicator of climate change and a component that will be added to future monitoring efforts. However, simply monitoring bird species for abundance, reproduction, and nesting chronology is insufficient for establishing if variation in those parameters is the result of climate change or other factors. Rigorous studies that establish cause and effect are necessary to reveal bird response to climate change in YNP.

Since 2005 Douglas W. Smith has tracked spring arrivals for 19 species in the Gardiner/Mammoth area to assess variation in migration that may be linked to climate change. These efforts represent observations of one person and will be expanded in future years but mean arrival date and first sighting are recorded in Appendix A.

Besides spring migration, changes during fall migration are also expected. Early October temperatures in 2009 were unseasonably cold (<20° F) during the songbird migration. A normal influx of Wilson's warbler's along with some orange-crowned and yellow-rumped warblers were caught and observed foraging amongst frozen and ice-covered vegetation which likely did not re-charge their body reserves for continuing migration. Whether this resulted in mortality is not known, but the cold was significant and surely reduced available food supplies, which may also be part of global climate change.

### **Raptor Monitoring Program**

#### Visiting Raptor Ecologist

From May 1–17 and from July 2–6, we were privileged to have Joel "Jeep" Pagel, PhD. share his knowledge and expertise on peregrine falcon ecology and monitoring here in Yellowstone National Park. Jeep, a raptor ecologist, has over 25 years experience watching and handling peregrine falcons in the Pacific Northwest, California and Nevada and has numerous publications on conservation and management of endangered, threatened, and delisted bird species. He graduated with a M.S. in wildlife management at the University of Wisconsin–Stevens Point in 1988 and received a Ph.D. in 2006 at the University of California– Davis, where his focus was in endangered species recovery. He is currently a raptor ecologist for USFWS in the Carlsbad, CA office and a research affiliate for The Bird Group, University of California–Santa Cruz.

The peregrine falcon was removed from the Federal List of Endangered and Threatened Wildlife and Plants on August 25, 1999. Its recovery is credited to restrictions on organochlorine pesticides in the United States and Canada, and implementation of various management actions, including protection of habitat near nest sites, as well as the release of approximately 6,000 captivereared falcons to augment the population. Subsequent to delisting, the USFWS drafted a monitoring plan to ensure the peregrine falcon maintains its recovered status (USFWS 2003). The goals of the post-delisting monitoring plan were to gather information on territory occupancy, nesting success, and productivity at three-year intervals from 2003 through 2015.

Since this year was an official monitoring year, the primary objective of Jeep's visit was to locate and document peregrine

falcon nest ledges or eyries in YNP and to provide training to personnel for this and future monitoring efforts. During his time in YNP, Jeep spent numerous hours in the field alone and with NPS staff locating, observing, and documenting peregrine activity. In a concerted multi-agency effort, we were able to assess territory occupancy, nest success, and productivity at 23 locations, and completed rapid assessment surveys at several other cliffs this year; a marked improvement over the previous year.

We intend to continue this interagency alliance by developing future projects designed to assess not only nest site occupancy, reproductive success, and trends in nesting substrate, but also to contribute to the evaluation of the overall health of the peregrine population in our area of the Northern Rockies. Collecting, and analyzing eggshell thickness and contaminant levels are an important tool to accomplish this, and Jeep is exceptionally experienced in this kind of work. We look forward to cooperating on this and other projects in the future.

We would like to thank several people for making Jeep's visit possible. Dr. Mike Green, National Coordinator of the peregrine monitoring effort, USFWS Division of Migratory Birds Portland Office and Kevin Kritz, USFWS Division of Migratory Birds, Denver Office.

#### Peregrine Falcon

Recovery of the peregrine falcon from near extirpation west of the Mississippi River, to re-population throughout North America has been an endangered species success story. Beginning in 1983, 36 hatch-year peregrine falcons were released by the National Park Service (NPS), USFWS and state wildlife agencies at several hack sites in and around YNP over a five-year period. Since that time the number of nesting pairs has steadily increased from one pair in 1984 to 32 pairs in 2007. This resurgence has been associated with increased surveys, and also looking at smaller substrate (i.e. total cliff height). The number of peregrines fledged from active eyries has also risen, with 50 peregrines fledged from 30 eyries in 2006. Their high nest success (82%) and productivity (1.9) over the last 26 years indicate that YNP is a growing population and a source for which to re-populate other areas in Idaho, Montana and Wyoming, and, depending on dispersal distances, other western states and provinces. YNP can now be considered a stronghold for peregrines, and provide baseline information to compare against other U.S. populations due to the relatively pristine conditions offered in the park. Continued monitoring is essential, not only for comparisons with other populations, but also because peregrine falcons and other raptors have proven to be robust indicators of environmental change that provide insights to land managers and the public into how organochlorine contaminants and climate change influence YNP's resources.

#### **Monitoring Peregrine Falcons**

Since de-listing of the peregrine falcon in 1999, Wyoming Game and Fish (WG&F) has traditionally contacted YNP with a list of 10 randomly selected territories to monitor within park boundaries each year. Most years, effort was expanded to monitor all known territories and to locate new territories. Continuing to monitor as many territories as possible each year will increase the success in re-finding eyries during official, post-delisting monitoring years. Also, these data will contribute to YNP's long-term dataset for this sensitive and bellwether species. Data from each official monitoring year has become part of the Rocky Mountain region's dataset and has been combined with regional and national data to determine trends in territory occupancy, nest success, and productivity. These data will inform USFWS management decisions regarding peregrine falcon recovery, and NPS management decisions over habitat protection and long term trends with avifauna in YNP.

During 2009 we monitored an additional 13 territories over the 10 required by WG&F and USFWS in Yellowstone for a total of 23 territories; one of which was monitored by the Montana Peregrine Institute. Observer effort totaled 360 hours of monitoring during the breeding season with an average of 16 observer hours spent per territory. Some nest sites required substantively more time due to access and 're-finding' difficulties. Future surveys may take less time due to staff becoming familiar with access routes and individual characteristics of each territory. The addition of a seasonal staff member, many volunteer hours by Katy Duffy (Old Faithful Interpretation), and visiting raptor ecologist, Joel Pagel Ph.D., made the success of this year's monitoring effort possible.

#### Peregrine Falcon Reproduction

Nineteen of the 23 monitored territories were occupied by a breeding pair (Table 1). Fourteen of these (78%) were successful, fledging a total of 28 young (Figure 3). For comparison, the 26-year average nest success is only slightly higher at 82%. Brood size averaged two young per successful nest and productivity averaged 1.56 young per nesting female during 2009 (Figure 4). The 26-year average brood size (2.32) and productivity (1.9) indicate a stable or increasing peregrine population for Yellowstone. One of the occupied territories was observed too late in the season to be sure of nesting status and was recorded as unknown. Four of the 23 monitored territories were considered unoccupied after at least two, four-hour visits where either a single adult or no falcons were observed.

#### Potential Future Peregrine Falcon Research

While organochlorines in peregrine falcon eggshell fragments and feather samples have significantly declined since restrictions were placed on use in the U.S. and Canada (USFWS, 2003), several studies reveal that compounds within the family of brominated flame retardants (BFRs), particularly polybrominated diphenly ethers (PBDEs) are emerging as new threats to peregrine falcons and other birds of prey (Law et al., 2003; Herzk

Occupied Territories	19(8)
Successful	14 (6)
Failed	4 (2)
Unknown	1 (0)
Young Fledged	28 (14)
Unoccupied Territories	4 (2)
Total Territories Monitored	23 (10)

Table 1. Summary of peregrine falcon monitoring results during the 2009 nesting season. Numbers read: total eyries monitored (WG&F randomly selected eyries).

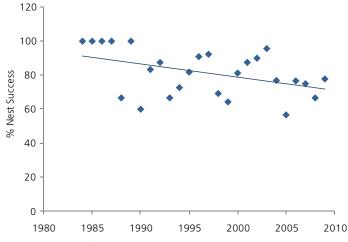
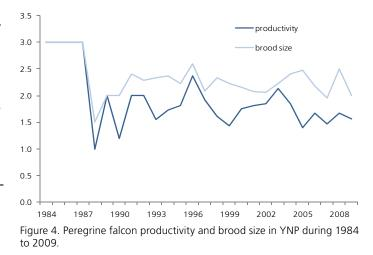


Figure 3. Peregrine falcon nest success in YNP during 1984 to 2009.



et al., 2005; Vorkamp et al., 2005; Chen et al., 2008; Fernie et al., 2009). PBDEs, developed in the 1970s, have been used in electronic equipment, textiles, paints, carpets, clothing, and a host of other common products to minimize the risk of fire. These chemicals easily leached into the environment putting both wildlife and humans at risk (Alaee et al., 2003).

From 1986–2003 PBDE concentrations have increased threefold in peregrine falcon eggshells from Greenland (Vorkamp et al., 2005) and even higher concentrations were found in peregrine falcon eggs from the northeastern U.S. (Chen et al., 2008), and most recently at the highest recorded levels in any animal from peregrines in urban habitat in California (Park et al. 2009). Biologically significant PBDEs were also found in the eggshells of ospreys, golden eagles, merlins, and white-tailed sea eagles in Norway (Herzke et al., 2005). The current concentration of PBDEs in the tissues of birds of prey has been found to adversely affect their reproductive biology. An experimental study revealed that environmentally relevant PBDE concentrations in the tissues of American kestrels, a smaller endemic falcon species once ubiquitous in north America, caused reduced and inappropriately timed copulation events, poorer egg quality, lower fertility, and reduced fledging success (Fernie et al., 2009).

Although there is growing evidence that PBDEs have accumulated in the tissues of peregrine falcons and other birds of prey and that this could adversely affect reproductive success and long



Mated pair of bald eagles near the Mammoth area.

term population resurgence, few studies of chemical contamination for North American peregrines exist, despite the fact that the U.S. is the world's largest producer and consumer of PBDE laden products (Alaee et al., 2003). YNP's peregrine population is an ideal candidate for obtaining baseline measures of PBDE concentrations to compare to other populations now and in the future because of its protected area status and long history of population monitoring. It is the mandate of the USFWS to identify potential and existing threats to peregrine falcons during the 15-year post-delisting assessment period and information collected from eggshell fragments and addled eggs in YNP could yield important information that may affect recovery and management plans. While we do not currently collect eggshell fragments and addled eggs in YNP for chemical analysis, we hope to add this important non-invasive component to YNP's peregrine falcon monitoring effort in the future.

#### Bald Eagle

#### **Bald Eagle Monitoring**

Bald eagle nests were located and monitored via fixed wing aircraft from April through July of 2009. Each of the five flights averaged approximately 4–5 hours; however, flight time was also devoted to osprey, trumpeter swan, and common loon monitoring. We monitored 15 bald eagle nests, 6 more nests than in 2008. Two of the nests observed in 2008 blew down during the winter prior to monitoring; however, despite extensive searching new nests in these areas were not found.

#### Bald Eagle Reproduction

Nest success averaged 40% parkwide, lower than the 60% nest success observed in 2008; however, 40% is within the range of natural variation observed for YNP (Figure 5). Average productivity was 0.53 young per nesting female and brood size was 1.33 young per successful nest (Figure 6). The 26-year average productivity and brood size is 0.68 and 1.42 respectively. Bald eagle populations are considered growing when productivity is at or above 1 and are stable at a productivity of at least 0.7 (Swenson et al., 1986). The 26-year average productivity of 0.68 is slightly lower than expected for a stable and healthy population. The harsh environment of YNP, especially during the early breeding season from February through April may account for low productivity here. Lower elevation nest sites may be sources



Aerial view of a bald eagle nest with eaglets.

from which YNP is populated. An alternative hypothesis is that declining cutthroat trout in Yellowstone Lake caused by non-native lake trout predation is partially responsible for declining bald eagle nest success and productivity for those birds nesting within the area influenced by lake trout. Nest success and productivity has declined on Yellowstone Lake since 1987 (Baril and Smith, 2008) and in 2009 all nine of the nests occurring on Yellowstone Lake failed; however, the remaining six nests occurring elsewhere in the park were successful.

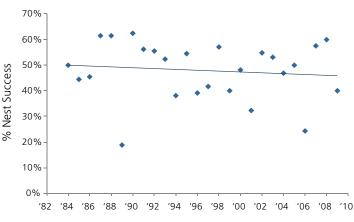


Figure 5. Bald eagle nest success in YNP during 1984 to 2009.

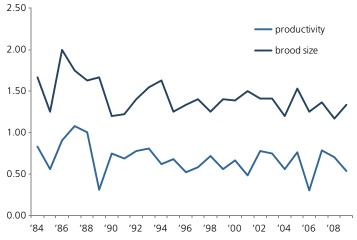
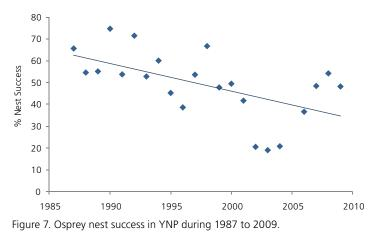


Figure 6. Bald eagle productivity and brood size in YNP during 1984 to 2009.



#### Osprey

#### Osprey Monitoring

We monitored 27 osprey nests in 2009 from mid-May through mid-August, three more nests than in 2008. With one exception, all nests active in 2008 were active this year also. Most osprey nests were monitored via fixed wing aircraft from May through August. Each of the four flights averaged approximately 4–5 hours; however, flight time was also devoted to bald eagle, trumpeter swan, and common loon monitoring. The remaining nests were ground checked due difficulty in observations from the plane.

#### **Osprey Reproduction**

Osprey nest success averaged 48% parkwide in 2009. The 23-year average nest success is 50%, slightly higher than this year's average, although overall nest success has declined significantly (Baril and Smith 2008). The lowest nest success observed parkwide occurred in 2003 with only 19% success but nest success has increased in recent years (Figure 7). Productivity and brood size averaged 1.04 and 2.15 respectively (Figure 8). By contrast, the 23-year average brood size and productivity was 1.56 and 0.78 respectively. Osprey productivity between 0.95-1.30 is representative of a stable population (Swenson, 1979); however, YNP's 23-year average is slightly below this threshold which would suggest population stability. YNP's harsh climate may limit productivity though other factors, such as the declining cutthroat trout population, may also play a significant role. This year only four pairs of osprey nested on Yellowstone Lake and none were successful. This represents not only a decline in reproductive measures for birds nesting on Yellowstone Lake, but also for nest attempts on the Lake.

#### Osprey and Bald Eagle Research

Previous analyses have shown that the osprey population in YNP has significantly decreased in all reproductive measures since 1987 (Baril and Smith, 2008). However, these declines have been more acute for ospreys nesting on Yellowstone Lake compared to elsewhere in YNP since 2003. This could be due to the availability of suitable sized fish available to osprey. We have also shown that while bald eagle nest success, productivity and brood size remain stable parkwide, the Yellowstone Lake population has declined significantly in both nest success and productivity since 1987 (Baril and Smith, 2008). Reductions in

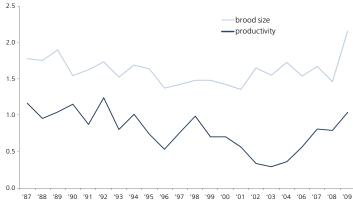


Figure 8. Osprey productivity and brood size in YNP during 1987 to 2009.

the abundance of native cutthroat trout in Yellowstone Lake due to non-native lake trout predation have likely contributed to decreases in osprey and bald eagle reproduction parameters. We are testing this hypothesis using historical visitor angler report cards and osprey and bald eagle reproductive measures. Results of this study will be submitted to a relevant peer reviewed journal for publication in the spring of 2010. This is a collaborative research effort between YNP's bird and fisheries programs.

#### Other Raptors

Other raptor species in YNP are not as intensively monitored, mostly because they are common and/or our capability to inventory and monitor them is limited. Casual observations of common raptors such as golden eagles and red-tailed hawks indicate that their populations are probably stable. A USFWS golden eagle monitoring flight occurred over the park this summer and saw no eagles compared to lower elevation areas where eagles are more abundant. Although it is hard to make conclusions from one overflight across the park (from the east entrance to West Yellowstone), it probably indicates that golden eagle density in YNP is low. Red-tailed hawk nests that are opportunistically monitored have produced young the last few years.

Other raptors that were frequently sighted were Swainson's hawk, northern harrier, sharp-shinned hawk, prairie falcon, kestrel and late each year after they migrate in from the north rough-legged hawks. Considered a rare sighting but also observed in 2009 were merlin, Cooper's hawk, northern goshawk, ferruginous hawk, and turkey vulture. Owl species recorded in 2009 were great horned owl, great gray owl, long-eared owl, boreal owl, northern saw-whet owl, and northern pgmy-owl.

Most of the species listed here represent the spectrum from very common to rare and little is known about actual population size or trend. Such a diverse raptor community is worthy of more investigation.

## Wetland Bird Monitoring Program

#### Trumpeter Swans

Trumpeter swans in the United States are divided into Interior, Pacific, and Rocky Mountain populations. The Rocky Mountain population extends from western Canada, south to Wyoming and Nevada (U.S. Fish and Wildlife Service (USFWS) 2007). Swans in YNP are part of the tri-state subpopulation located within the Rocky Mountain population in the area surrounding the junction of Idaho, Montana, and Wyoming (Figure 9). Once considered an imperiled species, the trumpeter swan population in North America is healthy, and is increasing at a regional scale in the Rocky Mountains. The tri-state sub-population also remains stable; however, the YNP portion of the sub-population is declining. Reasons for declines in YNP are unclear, but it is speculated that wetland loss as a result of extended drought, reduced immigration, competition with wintering migrants, and predation are contributing factors (Proffitt 2008).

Information on Yellowstone's resident swan and wintering swan population dates back to 1931 and 1971, respectively. These tri-state annual surveys are conducted in September and February as part of an interagency effort coordinated by the USFWS. The objectives of the September survey are to: 1) estimate the resident swan population, 2) estimate yearly swan productivity or fledging success and 3) use these data in conjunction with winter swan survey results to estimate the non-resident swan population. The objective of the midwinter survey in February is to determine the number of migrant swans wintering in the region. Paradise Valley was added to the autumn and midwinter survey in 1989 and 1999, while Hebgen Lake was added to the autumn and midwinter count in 2005 and 2000. Data for previous autumn counts on Hebgen Lake could not be located. In addition, YNP has conducted biweekly winter ground-based surveys for portions of the Yellowstone and Madison Rivers since 1987. Swans are also monitored during the nesting season in order to determine the number of non-breeders, territory occupancy, nest success (nests hatching young) as opposed to fledging success (cygnets surviving until September) which is accomplished via the autumn surveys.

Year	Hebg	Hebgen Lake		Paradise Valley		NP
	Adults	Cygnets	Adults	Cygnets	Adults	Cygnets
2000	220	31	16	6	87	13
2001	Not s	urveyed	28	1	53	11
2002	121	12	17	7	233	35
2003	462	40	23	5	146	34
2004	423	69	35	15	149	33
2005	367	72	18	6	124	30
2006	503	153	29	5	121	14
2007	340	31	41	3	144	25
2008	202	11	26	10	65	7
2009	4	0	38	12	88	2

Table 2. Results of the midwinter aerial surveys for trumpeter swans in YNP, the Paradise Valley, and on Hebgen Lake.

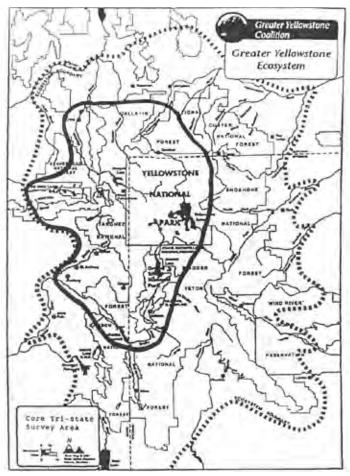


Figure 9. Map showing the core tri-state area trumpeter swan population in southeast Idaho, northwest Wyoming, and southwest Montana within the Rocky Mountain population (provided by the Greater Yellowstone Coalition, Bozeman, Montana).

#### Monitoring Trumpeter Swans

Trumpeter swans were monitored in 2009 via fixed wing aircraft on February 3 and September 15 as part of the tri-state midwinter and autumn surveys. Each flight was between 5.5 and 6 hours long. All areas of YNP, the Paradise Valley, and Hebgen Lake were surveyed during each flight. Swan locations were obtained with a geographic positioning system (GPS) and the numbers of observed adults and cygnets were recorded. During the breeding season (May–August), we surveyed YNP for nesting swans and territory occupancy via fixed-wing aircraft concurrent with surveys of bald eagles and osprey. Information gathered during flights was supplemented with ground observations. Nests were monitored until fledging or failure.

#### Winter Count of Trumpeter Swans

One observer counted a total of 144 swans (130 adults and 14 cygnets) in YNP, the Paradise Valley, and on Hebgen Lake during the aerial midwinter swan survey on February 3, 2009 (Table 2). Overall, this was the lowest number of swans counted in the YNP area since 2000 and represents a 73 % decrease in the nine-year average swan count (excluding 2001; Figure 10). The average total number of swans counted over the last nine years was 525 (excluding 2001).

YNP swans accounted for 62% of all swans observed during the survey, a 25% increase from 2008. Hebgen Lake swans accounted for only 3% of the total, while the remaining 35% were



Trumpeter swans fly over the Yellowstone river, near Fishing Bridge.

counted in the Paradise Valley. These three areas are in close proximity and likely represent a single wintering population. As winter progresses and ice-free lakes and rivers in YNP diminish, swans likely move from higher elevation sites in Yellowstone to lower elevation sites in Paradise Valley and Hebgen Lake. Thus, the number of swans observed in YNP is highly dependent on year-to-year variations in winter weather conditions.

#### **Trumpeter Swan Reproduction**

During the 2009 breeding season, and for the third year in a row, only two nest attempts were made in YNP. Both nest attempts failed during the incubation stage for unknown causes, thus no cygnets were produced this year. During April and May a single adult swan was observed moving between Floating Island Lake and Trumpeter Lakes, but was not seen thereafter. A pair of adult swans was observed moving between Beula Lake, Tern Lake, and the wetlands between Delusion Lake and Flat Mountain Arm (all historic nesting locations) several times throughout the breeding season; however, the pair did not attempt to breed. Trumpeter swans often establish pair bonds several years prior to breeding and this pair may attempt to breed in the future once a suitable territory has been selected.

Overall nest attempts in YNP have declined since 1987, ranging from 2–10 per year; however, since 2001 nest attempts have not exceeded 4 per year. The number of successful nests since 1987 has ranged from 0–5, with an average of 1.8 successful nests per year. The majority (53%) of nest attempts failing to hatch young in recent decades has been attributed to early season flooding and egg predation (Proffitt, 2008).

#### Autumn Trumpeter Swan Count

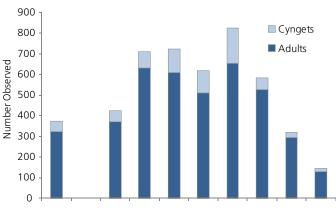
The annual autumn trumpeter swan count was conducted on September, 15 via fixed-wing aircraft. The survey area included the Paradise Valley, YNP, and Hebgen Lake. We counted 24 (17 adults and 7 cygnets) swans in the survey area (Table 3). The majority of swans were counted in the Paradise Valley and no swans were counted on Hebgen Lake. In YNP we counted 4 swans, 1 pair on Cascade Lake and the second on Beula Lake; however, areas of dense fog prevented surveying Riddle Lake, the Firehole River, and portions of the Madison River. Because swan locations are monitored throughout the breeding season, we are confident that we missed 2 adult swans that attempted a nest on Riddle Lake and that swans were not present along the Firehole and portions of the Madison Rivers that we were unable to survey. The trumpeter swan count in YNP was similar to 2008 and represents the lowest swan count since surveys began in 1931 (Figure 11).

Location	Adults	Cygnets
Paradise Valley	13	7
Yellowstone NP	4	0
Hebgen Lake Area	0	0
Total	17	7

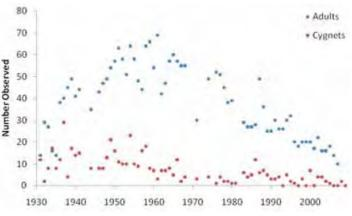
Table 3. Autumn 2009 survey results for trumpeter swans in YNP, Paradise Valley, and on Hebgen Lake in Montana.

#### Trumpeter Swan Management

Trumpeter swans are particularly sensitive to human disturbance. Given the low population and reproductive success observed in YNP in recent years all measures to protect nesting areas and occupied territories (potential nesting locations occupied by a pair of swans) will be made. The Riddle Lake nesting area is part of a bear management area (BMA) closed from April 30–July 14. We recommend extending the closure to August 15 for any off-trail access to the lake (i.e. visitors would be able to access the lake via the trail, but not walk around it). The BMA closure would allow cygnets to reach approximately 30 days old



2000 2001 2002 2003 2004 2005 2006 2007 2008 2009 Figure 10. Summary of the total numbers of adult and cygnet trumpeter swans observed during midwinter, aerial, surveys in YNP, the Paradise Valley, and on Hebgen Lake during 2000-2009. Data from 2001 was censored because Hebgen Lake was not surveyed that year.





in the absence of human disturbance, while the extension of the closure would limit human disturbance while cygnets continue to mature. The Grebe Lake nesting complex includes Grebe, Cascade, Wolf, and Ice Lakes. In recent years a pair of swans has nested on Grebe Lake. To protect nesting swans in this the complex the lake that swans initiate a nest on will be closed to the public (including trail access) from May 1-August 15. A 100 meter buffer area surrounding the lakes will ensure swans will not be disturbed by human foot traffic. The Tern Lake nesting complex, a historically productive site, is located within the Mirror Plateau BMA and is closed to overnight camping, but is open to day use from May 15 through November 10. The closure should be extended for the area surrounding Tern Lake if swans are observed utilizing the area at any time during the breeding season (April through August) to eliminate human disturbance. All other areas where swans are observed during the nesting season will be closed on a case by case basis to protect potential nesting swans and encourage nesting.

#### Trumpeter Swan Research

Habitat suitability is an important aspect of territory occupancy and nesting success for trumpeter swans, and wetland area, in particular, appears to be a key factor in swan productivity in YNP (Proffitt, 2008). It is speculated that a warmer, drier climate has reduced the quality and quantity of suitable wetlands in the region but the extent of these changes has not been quantified. This year YNP began funding Eastern Kentucky University masters student, Laura Cockrell, to examine factors influencing territory occupancy and nesting success in YNP over a two-year period (2009–2010). Her objective is to produce a habitat model using historic and current swan nesting locations to predict potential quality habitat in and around YNP using Landsat satellite imagery, a GIS, and field measurements of habitat quality. During June and July 2009 Cockrell sampled 16 lakes in YNP where she collected vegetation, soil, and water quality samples. Fieldwork for this project will continue in 2010 with expected completion of the project in 2011. This study will improve our understanding for the reasons behind the declining swan population in YNP, and may inform future management decisions in the region.

#### Colony Nesting Birds

The Molly Islands collectively refer to two small islands (Rocky and Sandy) located in the southeast arm of Yellowstone Lake. Annual surveys of colonial nesting birds on these islands have been conducted since 1977. However, the data goes back as far as 1890 for some species. Species that currently or have previously nested on the Molly Islands include American white pelican, double crested cormorant, California gull, and Caspian tern.

#### Monitoring Colonial Nesting Birds

In 2009, the Molly Islands were censused four times during mid-May through early August via fixedwing aircraft. We used aerial photos from each survey period to later count the number of nests and chicks on the islands. Because of poor photo quality, the number of nests could not be determined; however, we were



A pelican colony on one of the Molly Islands.

able to count the number of each species reaching fledging age.

#### Colonial Nesting Birds Reproduction

Productivity by colonial nesting birds on the Molly Islands was low this year although greater than in 2008 (Table 4). For the fifth year in a row no Caspian terns nested on either island. California gulls have not nested there since 2006. American white pelicans fledged 54 chicks and double crested cormorants fledged 30 chicks. Late spring weather patterns observed the last two years are likely responsible for the low productivity. This year, low fledging success may be attributed to high June precipitation,

Year	California gull	American white pelican	Caspian tern	Double-crested cormorant
1989	270	535	25	20
1990	295	572	28	203
1991	51	466	10	156
1992	70	522	0	210
1993	141	344	9	141
1994	240	210	22	240
1995	220	265	14	298
1996	0	3	0	61
1997	0	42	0	140
1998	21	295	3	147
1999	90	102	2	225
2000	255	584	0	152
2001	95	105	3	75
2002	65	180	3	280
2003	77	328	6	214
2004	207	237	3	154
2005	58	234	0	86
2006	81	362	0	261
2007	No data	No data	0	No data
2008	0	13	0	16
2009	0	54	0	30

Table 4. Chicks of colonial-nesting birds fledged on the Molly Islands during 1989-2008.



A loon and loonlet.

(143% above average). Since all species are obligate piscivores, the declining cutthroat trout population may also be partially responsible for reduced nest and fledging success on the Molly Islands.

#### Common Loon

#### Common Loon Monitoring

During 2009, we monitored common loons for site occupancy and productivity via fixed wing aircraft (in conjunction with other surveys) and ground surveys in a subset of eleven historically occupied sites. Aerial surveys were conducted during the last week of July and ground surveys were conducted during the first week of August.

#### Common Loon Survey Results

Six of the eleven historically occupied sites contained a pair of loons for a total of 12 adult loons (Table 5). Three sites contained loonlets for a total of four loonlets. The number of adult loons observed in YNP during 1989–2007 ranged from 34–50 individuals per year and appears to be relatively stable (Figure 12); however, both nest attempts and fledglings have declined over the 18 year period (Figure 13). This suggests that factors within YNP

Site Name	Adults	Loonlets
Riddle Lake	2	1
Cygnet Lakes	2	1
Heart Lake	2	2
Grebe Lake	2	0
Ranger Lake	0	0
Lilypad Lake	0	0
Grizzly Lake	0	0
Lake of the Woods	0	0
Obsidian Lake	0	0
Peal Island	2	0
Flat Mountain Arm	2	unk
Total	12	4

Table 5. Common Loon occupancy and productivity during 2009.

are responsible for declines in nest attempts and fledglings since the number of adults returning each year has not changed significantly. Factors responsible for declines in nest attempts and fledglings is unknown; however, may be the result of warmer, drier temperatures observed in the

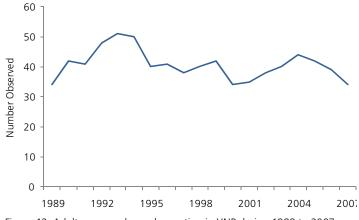


Figure 12. Adult common loon observation in YNP during 1989 to 2007.

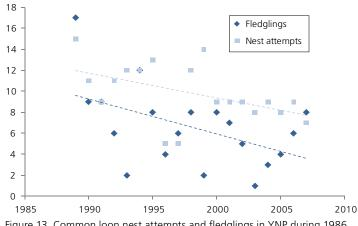


Figure 13. Common loon nest attempts and fledglings in YNP during 1986 to 2007. Data was not gathered in 2008 and only a subset of lakes were surveyed in 2009 and so was not included.

region which could reduce the availability of suitable nest sites.

In future years, loon site occupancy and productivity data will be collected through aerial surveys conducted for other species during June and July (i.e. ospreys and bald eagles). Loons are a species of special conservation concern in Wyoming and throughout much of the United States and Canada because of habitat loss and wetland contamination. The loon population in YNP represents one of the most southerly breeding populations in North America and one of the only populations breeding in Wyoming. Since 1987, YNP has been collecting data on common loon site occupancy and productivity and the continuation of monitoring will contribute to this long-term data set.

#### **Common Raven**

A wildlife biology class from the University of Washington worked with park staff to estimate the raven population occupying the northern range. This population estimate covered the area from Gardiner through Mammoth extending out across the northern part of the park through Round Prairie, excluding the Cooke City area. Ravens were counted in the developed areas (Gardiner, Mammoth), along the road (breeding bird survey points), and at carcasses. Carcasses were aerially photographed during a wolf flight to compare with ground data to develop a correction factor for known carcasses not observable from the ground, and typically more birds are seen from the ground than in an aerial photograph.

The total population estimate was 244–496 ravens: 59 in developed areas, 62 along roads, and 123–375 at wolf kill sites. This wide range represents unknown variability in raven numbers at wolf kills after several days and will be refined in future estimates. For example, the day wolves make a kill a large number of ravens visit the kill site (mean = 36 ravens/kill on day 1), and our population estimate assumed this number of ravens used the kill for three days. It is likely that

fewer ravens use the kill on days two and three, thus inflating the population estimate. By day two ravens are leaving a kill from day one and searching out new feeding opportunities so future estimates will likely be closer to the lower number in our population estimate.



This common raven displays a malformed beak. Photo by Franz Camenzind.

## Passerine and Woodpecker Monitoring Program

#### Willow–Songbird Study

In response to several studies indicating that willow (*Salix* spp.) has increased in height in some locations across the northern portion of YNP (Ripple and Beschta 2003, Groshong 2004), Montana State University began a three-year (2005–2008) collaboration with the National Park Service to examine songbird responses to increases in willow across this area (L. Baril and A. Hansen, unpublished data). Increased willow could have important consequences for bird diversity in this portion of the park because willow communities are a rare, but an extremely important habitat type for several bird species in the region. Also, songbirds are often indicators of climate change effects.

#### Willow-Songbird Monitoring

Songbirds were sampled in three willow growth conditions during 2005–2008: 1) unsuppressed, previously tall; 2) recently released; and 3) short, suppressed. Previously tall willows generally average >1.5 meters and experience little browsing. Previously tall sites were located in Willow Park and Tom Miner Basin (outside the boundary of YNP). Released willows are those that were formerly height suppressed. Released willows

Stand Type	No. sample plots established by Montana State Univ.	No. plots surveyed by YNP in 2008
Unsuppressed	17	12
Released	25	16
Suppressed	23	0
Total	65	28

Table 6. Summary of willow stands surveyed in YNP.

are similar in height and density to previously tall willows, but are generally lower in overall canopy cover. Released sites were located along Blacktail Deer Creek, upper Slough Creek, and a section of Soda Butte Creek near the confluence with the Lamar river. Suppressed willows experience heavy browsing and are generally < 1 meter tall. Suppressed willows were located in two sites along Soda Butte Creek. In 2008 and 2009, a subset of the willow stands surveyed in past years to establish a long-term dataset and monitor trends over time (Table 6). Previously tall sites formed the basis of comparison for bird responses to released willow sites, so we restricted our sampling to these willow conditions. We sampled 12 plots in Willow Park, eight plots along Blacktail Deer Creek, and eight plots along Slough Creek. Nine plots were sampled in the Slough Creek site in previous years; however, a change in geomorphology of that site made one plot inaccessible this year.

Two rounds of point counts were conducted for each sample plot from June 15 through July 30, 2009, beginning at 05:30 and

Species	Released	Previously Tall
American crow	0.03	0.00
American robin	0.44	0.50
Brown-headed cowbird	0.00	0.21
Cedar waxwing	0.03	0.00
Common yellowthroat	0.63	1.17
Fox sparrow	0.00	0.33
Gray catbird	0.19	0.00
Lincoln's sparrow	1.38	1.54
MacGillivray's warbler	0.06	0.00
Northern flicker	0.09	0.00
Red-winged blackbird	0.28	0.08
Savannah sparrow	0.69	0.21
Song sparrow	0.34	0.38
Warbling vireo	0.47	0.33
White-crowned sparrow	0.16	0.33
Willow flycatcher	0.50	0.46
Wilson's warbler	0.00	1.08
Yellow warbler	1.47	1.83
Average abundance	6.9	8.6
Average richness	6.7	7.9

Table 7. Summary of mean abundance for each species observed in unsuppressed and released willow stands in YNP during 2009.

ending at 10:00 hours. Each count lasted 10 minutes and observed birds were identified to species. We also recorded information on distance from the observer, time observed, sex, and behavior (e.g., singing, carrying food or nesting material). We used richness and abundance indices to examine differences in birds between willow growth conditions. Richness is the average number of species observed growth condition, while abundance is the average number of individuals observed per growth condition. We also calculated average abundance per species per growth condition.

#### Willow-Songbird Monitoring Results

We observed a total of 428 individuals from 18 species across released and previously tall sites. Released sites contained 221 individuals from 10 species and previously tall sites contained 207 individuals from 13 species. Average species richness and abundance was higher in previously tall than in released sites (Table 7). Yellow warblers were the most common species observed in both sites, followed by Lincoln's sparrow and common yellowthroat. All three species were more abundant in previously tall than in released sites. Willow flycatcher abundance was similar between both released and previously tall willows, but was higher in released willows this year than in 2008. While Wilson's warblers were common in previously tall sites, they were absent in released sites; however, we did observe a single singing male at the Slough Creek released site, but not within our sample plots. Wilson's warblers are obligate willow specialists requiring high horizontal cover and tall willows. Although only a single observation, it may mark the beginning of Wilson's warbler recolonization there. MacGillivray's warblers have not been recorded during any of the previous willow surveys in Yellowstone and are typically associated with dense, woody understory vegetation (Baril, personal observation); however, for the first time in the five years of sampling, a MacGillivray's warbler was observed in the Blacktail Deer Creek site. The warbler was recorded on the first visit this year and may have still been selecting a territory. It was not observed on the subsequent visit.

## **Breeding Bird Surveys**

Breeding bird surveys (BBS) are a North American bird censusing program coordinated by the US Geological Survey and the Canadian Wildlife Service's Research Center. YNP participates in this survey having three established routes: Mammoth area, Northeast Entrance area (Tower–Round Prairie), and the interior (Dunraven Pass through Hayden Valley and Yellowstone Lake). Details and history of the surveys are presented in last year's Bird Annual Report (Baril and Smith 2008) and data are available on the BBS website http://www.pwrc.usgs.gov/bbs/.

#### Breeding Bird Survey Results

Dates of the surveys were as follows: Mammoth–10 June, Yellowstone–14 June, and the NE Entrance–23 June. Along these three routes we detected a total of 1844 individuals of 79 different species. The Mammoth route had the highest diversity of species, while the Yellowstone route had the highest number of individuals counted (Figure 14). The Northeast entrance route had both the lowest diversity of species and lowest number of individuals counted. This year was the lowest total individual

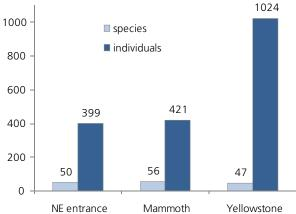


Figure 14. Summary of 2009 breeding bird survey data in YNP.

count on record but not the lowest diversity. A complete list of all the individuals and species observed can be found in Appendix D.

Although not statistically analyzed, visual inspection of the data show a few trends. On the NE Entrance and Mammoth routes cliff swallow numbers are fewer, especially the last couple of years for the Mammoth route. Whether this is due to missing birds flying away from their colonies on some survey points or actually represents fewer birds is unknown. Counts on vesper sparrows on the NE Entrance route also seem down.

## **Forest Burn Surveys**

The persistence of cavity nesting birds in YNP is dependent on patterns of fire across the landscape. Variation in burn severity, time since burn, and post-burn forest structure create a mosaic of different aged and structured stands that different species specialize on (Saab et al., 2007). For example, black-backed, three-toed, and hairy woodpeckers are associated with recently (2-4 years), low to moderate severity burned forests (Saab et al., 2007) while northern flickers are associated with three-year-old, high-severity burns (Smucker et al., 2005). Standing dead trees left behind after a fire attract bark and wood-boring beetles-primary prey for woodpeckers (Saab et al., 2007). Woodpeckers excavate nest holes in standing dead trees, many of which have been softened by fungus making excavation easier. Nest cavities created by woodpeckers are also used by a host of secondary cavity nesters such as chickadees, nuthatches, and bluebirds. Fire frequency in Yellowstone is expected to increase as climate becomes warmer and drier (Westerling et al., 2006); however, it is not clear how changes in fire regimes will affect cavity nesting and fire-dependent bird species in the region. The objectives of this pilot survey were to 1) assess the distribution of birds utilizing two post-burn forests and 2) aid in developing future post burn monitoring guidelines for Yellowstone.

#### Forest Burn Monitoring Strategy

We conducted bird surveys along four transects, three of which were located in the East Fire burn along the northeast side of Yellowstone Lake, and one in the LeHardy burn north of the Lake Ranger Station (Figure 15). The LeHardy Fire burned a total of 9604 acres in 2008 and the East Fire burned a total of 17294 acres in 2003. Surveys began between 05:30 and 06:00 hours and ended by 10:00 hours during July 8–12. Transects were



Figure 15. Maps depicting the four transects for the 2009 burn surveys. Burned areas are shown in tan and transects are shown in maroon.

Species	East T1	East T2	East T3	LeHardy	Nesting Guild
American Kestrel	1				CA
American Robin	8	8	7	9	OP
Bald Eagle				1	OP
Black-Backed Woodpecker				1	CA
Brown-Headed Cowbird	1				PA
Cassin's Finch		3	1		OP
Chipping Sparrow		4	4		OP
Clark's Nutcracker			2		OP
Common Raven				1	OP
Dark-eyed Junco	3	11	11	4	OP
Hairy Woodpecker	1	1	1	1	CA
Hermit Thrush		2	2		OP
Lincoln's Sparrow	5	2	1		OP
Mountain Bluebird	1	2			CA
Mountain Chickadee		2	4		CA
Northern Flicker	1		2	2	CA
Pine Siskin	1	1			OP
Red-breasted Nuthatch			1		CA
Ruby-crowned Kinglet		1	7	5	PE
Spotted Towhee			1		OP
Townsend's Solitaire				1	OP*
Tree Swallow	4	4		1	CA
Three-toed Woodpecker				2	CA
Unknown Flycatcher				1	OP
White-crowned Sparrow	1	7	1		OP
Western Wood-Pewee	2				OP
Yellow-rumped Warbler	1	1	2	4	OP
Total Abundance	30	49	47	33	
Total Richness	13	14	15	13	

Table 8. Total bird richness and abundance across the four burn survey transects.

\* Also nests in cavities (Nesting Guild: CA = cavity, OP = open, PA = nest parasite, PE = pendant);(Foraging Guild: AI = aerial insectivore, AO = aerial omnivore, BI = bark insectivore, FI = foliage insectivore, foliage omnivore = FO, FS = foliage seeds, GI = ground insectivore, GS = ground seeds, GO = ground omnivore, OM = omnivore)

surveyed once each. Observers walked a specific transect recording birds seen and/or heard along with other supplemental data.

#### Forest burn monitoring results

Nine (33%) of the 27 species observed across all transects are obligate cavity nesters; four of these are woodpeckers that excavate their own nest cavities while the remaining species are secondary cavity nesters (Table 8). The LeHardy fire contained all four woodpecker species, but only one of the secondary cavity nesters. Because surveys were done only one year after the fire, sufficient nest cavities have not been excavated for which secondary cavity nesters can occupy. In contrast, the older East Fire contained all five secondary cavity nesters, but only two of the woodpecker species. Three-toed and black-backed woodpeckers were observed in the recently burned LeHardy Fire transect, but were absent in the East Fire transects. Both are species of conservation concern in the region and are typically associated with recently burned forests (Saab et al., 2007). The majority (59%) of species belonged to the open-cup nesting guild. The East Fire contained 12 of the 16 (75%) open-cup nesters while the LeHardy Fire contained only seven (44%). Furthermore, only three species (American robin, dark-eyed junco, and yellow-rumped warbler) were present in both the East and LeHardy transects.

These results should be interpreted with caution since we surveyed each transect only once and had uneven sampling effort between the two burns. Future monitoring efforts will be expanded stratifying forest fires by burn severity and age since burn with a relatively even number of replicates within each strata for analytical purposes. If possible, each transect will be surveyed twice during early June through mid-July. Results from continued monitoring could provide valuable data on bird response to natural fire in YNP, whereas many studies to date focus on bird response to prescribed fire in the region. This survey was conducted solely by NPS employees who volunteered their time. We'd like to thank David True (Old Faithful Interpretation), Mark Donahue (Mammoth carpenter shop), Tonja Opperman (fire cache, Mammoth), and Karen Vandzura (Lake Hospital, Lake).

## **Bioblitz**

On August 28 and 29, YNP hosted its first Bioblitz, an area-wide 24-hour inventory of organisms. Developed by Edward O. Wilson, Ph.D., Bioblitz is designed to bring real world biology to citizens as well as provide valuable data on species not well studied in selected regions. The Bioblitz study area was located in the northeastern portion of YNP chosen to include a variety of

Yellowstone National Park Wyoming - Montana - Idaho National Park Service U.S. Department of the Interior Yellowstone BioBlitz 2009 Habitat Types QIN-F Leaend y both dary polygon BloBiltz\_Boundary Off Linits - to samplin Principal Park Roads Other Park Roads v rues allaro YELL LA Habitat Types Big Sagebrish/Birebin ch Wie atgass (ta Big Sagebrish/Idatio Fescie (1) Big Sagebrish Adaho Fescie-Sticky Gerahlim Phase (t/d) Biteb un of Wheatgrass/Saudberg's Bitegrass-Needb-aud-Thiead Phase Douglas-fir/Mallow Niebark (mo) Douglas-fir/Phegrass 600 Do uglas-fit/Su owbe my (Su o) ktalio Fescue/Bearded Wileatgrass-Sticky Geraulum Pliase (Sug 🛜 Mudnow mosati (nm) Sedge bogs (ww) Skribby Chiquetoli-Silver Sage/Tinted Haligrass (pz/d) Subalphe FirG iouse Whortlebe my-Grouse Whortleberry Phase (21) Subalphe FloP hequass (200) Subablie Flowlestein Meadowrue 21 Tales (8) Tuffed Halig rass. Se dge (du Wilbw/Sedge (W) July 2009 Produced by the Yellowstone Spatial Analysis Center 307-344-2246

Figure 16. 2009 Bioblitz survey area and included habitat types in Yellowstone National Park.

habitats (Figure 16). Members of the Montana Audubon Society, students of Rocky Mountain College, NPS employees, and knowledgeable area birders participated in the event.

### **Owl Surveys**

We surveyed for five species of owls (great gray, great horned, long-eared, northern pygmy, and saw-whet owls) along two trails: Bunsen peak road and Beaver ponds trail from approximately 2000 hours to 2400 hours on August 29th. Observers used the call-back technique whereby previously recorded vocalizations are played for each of the five species in turn while listening for a response from that species. Observers documented all species played and whether or not a response was elicited. For each response, the approximate direction and distance from the observer was recorded along with a UTM and time for each stop location.

## Diurnal bird surveys

We surveyed for diurnal birds along several trails throughout the survey region on August 28 from 11:30 to 17:30 hours and on August 29 from 06:30 to 12:00 hours. Observers documented all birds heard and/or seen along trails, time observed, approximate distance, and the habitat type each was observed in.

### Survey results

**Owls:** Observers recorded six owls from two species along both routes: great horned (5) and long-eared (1). Two of the great-horned owls were documented along the Beaver Ponds trail while the other three were documented along Bunsen peak road. The long-eared owl was identified along the Beaver Ponds trail. Information on owl distribution in Yellowstone is limited and difficult to obtain due to the nocturnal nature of most owls and safety concerns regarding surveying at night; however, this is a

#### Species Observed During Bioblitz 8/28-8/29

American Coot American Dipper American Goldfinch American Kestrel American Robin American Three-toed Woodpecker Barrow's Goldeneye Black-billed Magpie Black-capped Chickadee Blue-winged Teal Brewer's Blackbird Brewer's Sparrow Brown Creeper Cassin's Finch Chipping Sparrow Cinnamon Teal Clark's Nutcracker Common Raven Common Yellowthroat Cooper's Hawk Cordilleran Flycatcher Dark-eyed Junco Downy Woodpecker Dusky Flycatcher Dusky Grouse Eared Grebe Gadwall Golden Eagle

Golden-crowned Kinglet Gray Jay Great Horned Owl Green-winged Teal Hairy Woodpecker Hammond's Flycatcher Hermit Thrush House Wren Lazuli Bunting Lesser Goldfinch Lesser Scaup Lincoln's Sparrow Long-eared Owl Mallard Merlin Mountain Bluebird Mountain Chickadee Northern Flicker Northern Harrier Northern Shoveler Orange-crowned Warbler Osprey Pine Siskin Red Crossbill Red-breasted Nuthatch Redhead Red-naped Sapsucker Red-tailed Hawk

Red-Winged Blackbird Ruby-crowned Kinglet Sage Sparrow Sandhill Crane Savannah Sparrow Solitary Sandpiper Song Sparrow Sora Spotted Sandpiper Steller's Jay Swainson's Hawk Swainson's Thrush Townsend's Solitaire Townsend's Warbler Vesper Sparrow Warbling Vireo Western Tanager White-breasted Nuthatch White-crowned Sparrow White-throated Swift Williamson's Sapsucker Wilson's Snipe Wilson's Warbler Yellow Warbler Yellow-headed Blackbird Yellow-rumped Warbler

group of raptors that may be opportunistically studied using callback surveys while on other backcountry trips as well as along roads in appropriate habitat with the goal being a coarse distribution map of owl species throughout YNP.

**Diurnal Birds:** Observers recorded 1540 individuals belonging to 80 species across all survey routes (above). Notable species include merlin, solitary sandpiper, cordilleran flycatcher, lesser goldfinch, and sage sparrow. While cordilleran flycatchers breed within YNP, they are rare.

## **2009 Noteworthy Birds**

Every year unusual birds are sighted in YNP, particularly during spring and fall migration and this year was no exception. On May 25, a male Hooded Warbler was observed near the Mammoth Visitor's Center and photos were taken by NPS employee, Jennifer Whipple. Hooded warblers typically breed in the eastern U.S. and Yellowstone is far outside of their normal range. A white-winged dove was observed north of the YNP boundary in Gardiner, MT by a knowledgeable park employee. White-winged doves are typically found in the south and southwestern part of the U.S. and is also an unusual YNP sighting. John Parker and Mark Donahue, both park employees and avid birders, spotted a Vaux's swift in Gardiner near the north entrance. John has the previous two years (2007 & 2008) reported seeing a pileated woodpecker in the Mammoth area.





A hooded warbler photographed outside the Albright Visitor's Center in Mammoth Hot Springs. Photo by Jennifer J. Whipple.

We also received reports of a red-headed woodpecker, greater scaup, scarlet tanager, purple finch, white-faced ibis, rose-breasted grosbeak, lark sparrow, boreal owl, white-throated sparrow, Ross's goose, solitary sandpiper, ferruginous hawk and a large flock of American avocets. The Ross's goose and solitary sandpipers were both confirmed by photos; however, the other species were unconfirmed. All bird sightings of note are forwarded to the Wyoming rare bird committee who is responsible for assessing the reliability of rare or unusual bird sightings for the state.



A western tanager.

## Acknowledgments

We thank Katy Duffy for many hours volunteering with peregrine falcon and osprey monitoring as well as for her participation in the Bioblitz. We would like to thank David True (interpretive ranger, Old Faithful), Tonja Opperman (fire cache, Mammoth), Mark Donahue (carpentry, Mammoth), John Parker (electric shop), and Karen Vandzura (Lake Hospital) for their interest and volunteer participation in the forest burn surveys. Lauren Seckel and John Marzluff from the University of Washington School of Forest Resources helped estimate the northern range raven population. We thank Bonnie Trejo, Nathanial Bowersock, and other Wolf Project technicians for assisting with the monitoring of birds in YNP, and to all visitors who submitted bird sightings. We thank Kerry Gunther and Joel Pagel for their review of this report. We appreciate interest in YNP birds and are open to input and volunteering efforts to help with monitoring birds across YNP.

## Appendix A. Spring Arrivals in the Mammoth/Gardiner Area

0					
2005	2006	2007	2008	2009	Mean
	6-Apr	23-Mar	8-Apr	19-Apr	11-Apr
	4-Apr	12-Apr	3-Apr		28-Mar
	4-Apr		14-Apr	30-Apr	13-Apr
	4-Apr		13-Apr		8-Apr
	2-Apr				2-Apr
		2-Mar		17-Apr	25-Mar
		13-May	14-May		13-May
	28-Apr	8-Apr	13-Apr	2-May	20-Apr
	28-Apr	29-Apr	21-Apr	3-May	28-Apr
8-Mar	4-Mar	18-Mar	29-Mar	12-Mar	14-Mar
20-Mar	14-Apr	7-Mar	28-Mar	21-Mar	24-Mar
			12-Mar		12-Mar
18-May	12-May	13-May	19-May	17-May	16-May
	28-Apr	29-Apr	20-Apr	9-May	29-Apr
	3-May	13-May	4-May	6-May	6-May
			1-May	1-May	1-May
	20-Apr	24-Mar			5-Apr
	3-Apr	5-Apr	14-Apr	8-Apr	10-Apr
10-Mar	16-Mar	18-Mar	8-Apr	17-Mar	20-Mar
	2005 8-Mar 20-Mar 18-May	2005 2006   6-Apr 4-Apr   4-Apr 4-Apr   4-Apr 2-Apr   28-Apr 28-Apr   20-Mar 14-Apr   18-May 12-May   28-Apr 3-May   20-Apr 3-May	2005 2006 2007   6-Apr 23-Mar   4-Apr 12-Apr   4-Apr -   4-Apr -   2-Apr -   28-Apr 29-Apr   8-Mar 4-Mar 18-Mar   20-Mar 14-Apr 7-Mar   18-May 12-May 13-May   28-Apr 29-Apr -   3-May 13-May -   20-Mar 14-Apr 7-Mar   18-May 12-May 13-May   28-Apr 29-Apr -   3-May 13-May -   20-Apr 2- -   20-Apr 2- -   3-Apr 5- -	2005200620072008 $6$ -Apr23-Mar $8$ -Apr $4$ -Apr12-Apr $3$ -Apr $4$ -Apr12-Apr $14$ -Apr $4$ -Apr13-Apr $2$ -Apr2-Mar $2$ -Apr2-Mar $2$ -Apr2-Mar $28$ -Apr $8$ -Apr $28$ -Apr $29$ -Apr $20$ -Mar18-Mar $20$ -Mar12-Mar $18$ -Mar12-Mar $18$ -May12-Mar $18$ -May12-Mar $18$ -May12-Mar $18$ -May13-May $10$ -May20-Apr $20$ -Apr20-Apr $20$ -Apr24-Mar $20$ -Apr5-Apr $14$ -Apr	2005 2006 2007 2008 2009   6-Apr 23-Mar 8-Apr 19-Apr   4-Apr 12-Apr 3-Apr 30-Apr   4-Apr 12-Apr 30-Apr 30-Apr   4-Apr 13-Apr 13-Apr 30-Apr   2-Apr 13-Apr 13-Apr 17-Apr   2-Apr 2-Mar 14-May 2-May   2-Apr 2-Mar 14-May 17-Apr   2-Apr 8-Apr 13-May 14-May   28-Apr 29-Apr 21-Apr 3-May   8-Mar 4-Mar 18-Mar 29-Mar 12-Mar   20-Mar 14-Apr 7-Mar 28-Mar 21-Mar   18-May 12-May 13-May 19-May 17-May   18-May 12-Mar 20-Apr 20-Apr 9-May   3-May 13-May 19-May 17-May 1-May   18-May 12-Mar 13-May 4-May 6-May   3-May 13-May 4





Dr. Joel "Jeep" Pagel, PhD., visiting raptor ecologist.

## Appendix B. Bald Eagle/Osprey Nesting Terminology

- *Breeding Area (Nesting/Breeding Territory/Site)*: An area that contains or that was previously known to contain one or more nests within the territorial range of a mated pair of eagles.
- *Nest*: A structure, composed largely of sticks, built by bald eagles for breeding.
- Active Nest (Breeding): A nest where eggs have been laid. Activity patterns are diagnostic of breeding eagles (or those with an "active" nest). This category excludes non-nesting territorial pairs or eagles that may go through the early motions of nest building and mating, but without laying eggs. From egg-laying to hatching, incubation typically lasts 35 days.
- Alternate Nest: One of several nest structures within a breeding area of one pair of eagles. Alternate nests may be found on adjacent trees, snags, man-made towers, or on the same or adjacent cliffs. Depending on the size of the breeding territory, some alternate nests can be a few miles away.

Occupied Nest: Any nest where at least one of the following activity patterns was observed during the breeding season:

- a recently repaired nest with fresh sticks or fresh boughs on top
- one or two adults present on or near the nest;
- one adult sitting low in the nest, apparently incubating;
- one adult and one bird in immature plumage at or near a nest; if mating behavior (display flights, nest repair, coition) was observed;
- eggs were laid (detection of eggs or eggshell fragments);
- any field sign that indicate eggs were laid or nestlings hatched; young were raised.
- Unoccupied Breeding Area/Territory/Nest: A nest or group of alternate nests at which none of the activity patterns diagnostic of an occupied nest were observed in a given breeding season. Breeding areas must be previously determined to be occupied before they can be recognized and classified as unoccupied.

## **Appendix C. Peregrine Falcon Nesting Terminology**

- Occupied Territory–a territory where either a pair of Peregrines is present (two adults or an adult/sub-adult mixed pair), or there is evidence of reproduction [e.g., one adult is observed sitting low in the nest, eggs or young are seen, or food is delivered into eyrie (nest site)]. Occupancy for a territory must be established for at least one of two, and possibly more, 4-hour site visits. Occupancy within a region is the number of occupied territories divided by the number of territories that were checked for occupancy.
- *Nest Success*-the proportion of occupied territories in a monitoring region in which one or more young > 28 days old is observed, with age determined following guidelines in Cade et al. (1996).
- *Productivity* the number of young observed at 28 days old per occupied territory, averaged across a monitoring region. Typically productivity is determined when nestlings have reached at least 80% of average age of fledging (Steenhof 1987) – 34 days in the case of Peregrines, which fledge about 43 days after hatching. Determining the number of young in a nest with absolute certainty is often difficult unless observers actually visit the eyrie (e.g. when banding young). Thus, for measuring productivity, this plan encourages observers to spend the time necessary to count as many young as possible. This definition of productivity allows that some young might not be observed during the final nest visit, resulting in an underestimate of productivity. Nonetheless, productivity defined in this way remains a more informative index of breeding performance than nest success alone. We will continue to use all three measures, territory occupancy, nest success, and productivity to assess population health.

## **Appendix D. 2009 Bird Observations**

#### Common Name

Common Loon Eared Grebe Pied-billed Grebe Western Grebe American White Pelican Double-crested Cormorant American Bittern Great Blue Heron White-faced Ibis Trumpeter Swan Canada Goose Ross's Goose Wood Duck Mallard Gadwall Northern Pintail American Wigeon Northern Shoveler Cinnamon Teal Blue-winged Teal Green-winged Teal Canvasback Redhead Ring-necked Duck Lesser Scaup Harlequin Duck White-winged Scoter Common Goldeneye Barrow's Goldeneye Bufflehead Hooded Merganser Common Merganser **Red-breasted Merganser** Ruddy Duck Turkey Vulture Northern Harrier Sharp-shinned Hawk Cooper's Hawk Northern Goshawk Swainson's Hawk Red-tailed Hawk Ferruginous Hawk Rough-legged Hawk Golden Eagle Bald Eagle Osprey Merlin American Kestrel

Latin Name Gavia immer Podiceps nigicollis Podilymbus podiceps Aechmophorus occidentalis Pelecanus erythrorhynchos Phalacrocorax auritus Botaurus lentiginosus Ardea herodias Plegadis chihi Cygnus buccinator Branta canadensis Chen rossii Aix sponsa Anas platyrhynchos Anas stepera Anas acuta Anas americana Anas clypeata Anas cyanoptera Anas discors Anas crecca Aythya valisineria Aythya americana Aythya collaris Aythya affinis Histrionicus histrionicus Melanitta fusca Bucephala clangula Bucephala islandica Bucephala albeola Lophodytes cucullatus Mergus merganser Mergus serrator Oxyura jamaicensis Cathartes aura Circus cvaneus Accipiter striatus Accipiter cooperii Accipiter gentilis Buteo swainsoni *Buteo jamaicensis* Buteo regalis Buteo lagpus Aquila chrysaetos Haliaeetus leucocephalus Pandion haliaetus Falco columbarius Falco sparverius

Common Name Prairie Falcon Peregrine Falcon Dusky Grouse Ruffed Grouse Wild Turkey American Coot Sora Sandhill Crane Killdeer American Avocet Black-necked Stilt Greater Yellowlegs Lesser Yellowlegs Solitary Sandpiper Willet Spotted Sandpiper Long-billed Curlew Marbled Godwit Baird's Sandpiper Western Sandpiper Semipalmated Sandpiper Least Sandpiper Wilson's Snipe Wilson's Phalarope Franklin's Gull **Ring-billed Gull** California Gull Caspian Tern Common Tern Black Tern Mourning Dove White-winged Dove Rock Dove Long-eared Owl Great Horned Owl Great Gray Owl Boreal Owl Northern Saw-whet Owl Northern Pygmy-Owl Common Nighthawk Vaux's Swift White-throated Swift Calliope Hummingbird **Rufous Hummingbird** Belted Kingfisher Red-headed Woodpecker Lewis's Woodpecker Williamson's Sapsucker

Latin Name Falco mexicanus Falco peregrinus Dendragapus obscurus Bonasa umbellus Meleagris gallopavo Fulica americana Porzana carolina Grus canadensis Charadrius vociferus Recurvirostra americana Himantopus mexicanus Tringa melanoleuca Tringa flavipes Tringa solitaria Catoptrophorus semipalmatus Actitis macularia Numenius americanus Limosa fedoa Calidris bairdii Calidris mauri Calidris pusilla Calidris minutilla Gallinago delicata Phalaropus tricolor Larus pipixcan Larus delawarensis Larus californicus Sterna caspia Sterna hirundo Chlidonias niger Zenaida macroura Zenaida asiatica Columba livia Asio otus Bubo virginianus Strix nebulosa Aegolius funereus Aegolius acadicus Surnia ulula Chordeiles minor Chaetura vauxi Aeronautes saxatalis Stellula calliope Selasphorus rufus Ceryle alcyon Melanerpes erythrocephalus Melanerpes lewis Sphyrapicus thyroideus 21

## Appendix D. 2009 Bird Observations (continued)

Common Name	Latin Name	Common Name	Latin Name
Red-naped Sapsucker	Sphyrapicus nuchalis	European Starling	Sturnus vulgarus
Downy Woodpecker	Picoides pubescens	American Pipit	Anthus rubescens
Hairy Woodpecker	Picoides villosus	Cedar Waxwing	Bombycilla cedrorum
Three-toed Woodpecker	Picoides dorsalis	Orange-crowned Warbler	Vermivora celata
Black-backed Woodpecker	Picoides arcticus	Yellow Warbler	Dendroica petechia
Northern Flicker	Colaptes auratus	Yellow-rumped Warbler	Dendroica coronata
Pileated Woodpecker	Dryocopus pileatus	Townsend's Warbler	Dendroica townsendif
Olive-sided Flycatcher	Contopus cooperi	American Redstart	Setophaga ruticilla
Western Wood-pewee	Contopus sordidulus	MacGillivray's Warbler	Oporornis tolmiei
Cordilleran Flycatcher	Empidonax occidentalis	Common Yellowthroat	Geothlypis trichas
Willow Flycatcher	Empidonax traillii	Wilson's Warbler	Wilsonia pusilla
Hammond's Flycatcher	Empidonax hammondii	Hooded Warbler	Wilsonia citrina
Dusky Flycatcher	Empidonax oberholseri	Western Tanager	Piranga ludoviciana
Western Kingbird	Tyrannus verticalis	Scarlet Tanager *	Piranga olivacea
Eastern Kingbird	Tyrannus tyrannus	Rose-breasted Grosbeak	Pheucticus ludovicianus
Northern Shrike	Lanius excubitor	Lazuli Bunting	Passerina amoena
Warbling Vireo	Vireo gilvus	Spotted Towhee	Pipilo maculatus
Steller's Jay	Cyanocitta stelleri	Green-tailed Towhee	Pipilo chlorurus
Gray Jay	Perisoreus canadensis	Black-throated Sparrow	Amphispiza bilineata
Pinyon Jay	Gymnorhinus cyanocephalus	Brewer's Sparrow	Spizella breweri
Clark's Nutcracker	Nucifraga columbiana	Chipping Sparrow	Spizella passerina
Black-billed Magpie	Pica hudsonia	Savannah Sparrow	Passerculus sandwichensis
Common Raven	Corvus corax	Vesper Sparrow	Pooecetes gramineus
American Crow	Corvus brachyrhynchos	Lark Sparrow	Chondestes grammacus
Horned Lark	Eremophila alpestris	White-throated Sparrow	Zonotrichia albicollis
Northern Rough-winged Swallow	Stelgidopteryx serripennis	White-crowned Sparrow	Zonotrichia leucophrys
Bank Swallow	Riparia riparia	Fox Sparrow	Passerella iliaca
Violet-green Swallow	Tachycineta thalassina	Song Sparrow	Melospiza melodia
Tree Swallow	Tachycineta bicolor	Lincoln's Sparrow	Melospiza lincolnii
Cliff Swallow	Petrochelidon pyrrhonota	Dark-eyed Junco	Junco hyemalis
Barn Swallow	Hirundo rustica	Snow Bunting	Plectrophenax nivalis
Black-capped Chickadee	Poecile atricapilla	Western Meadowlark	Sturnella neglecta
Mountain Chickadee	Poecile gambeli	Brown-headed Cowbird	Molothrus ater
Red-breasted Nuthatch	Sitta canadensis	Yellow-headed Blackbird	Xanthocephalus xanthocephalu
White-breasted Nuthatch	Sitta carolinensis	Brewer's Blackbird	Euphagus cyanocephalus
Brown Creeper	Certhia americana	Red-winged Blackbird	Agelaius phoeniceus
House Wren	Troglodytes aedon	Pine Grosbeak	Pinicola enucleator
Rock Wren	Salpinctes obsoletus	Gray-crowned Rosy-finch	Leucosticte tephrocotis
American Dipper	Cinchus mexicanus	Black Rosy-Finch	Leucosticte atrata
Golden-crowned Kinglet	Regulus satrapa	Cassin's Finch	Carpodacus cassinii
Ruby-crowned Kinglet	Regulus calendula	House Finch	Carpodacus mexicanus
Mountain Bluebird	Sialia currucoides	Red Crossbill	Loxia curvirostra
American Robin	Turdus migratorius	White-winged Crossbill	Loxia leucoptera
Swainson's Thrush	Catharus ustulatus	Pine Siskin	Carduelis pinus
Hermit Thrush	Catharus guttatus	American Goldfinch	Carduelis tristis
Gray Catbird	Dumetella carolinensis	House Sparrow	Passer domesticus
Sage Thrasher	Oreoscoptes montanus		

## **Literature Cited**

Alaee, M., P. Arias, A. Sjödin, and A. Bergman. 2003. An overview of commercially used brominated flame retardants, their applications, their use patterns in different countries/ regions. *Environment International* 29:683–689.

Barnett, T.P., D.W. Pierce, H.G. Hidalgo, C. Bonfils, B.D. Santer, T. Das, G. Bala, A.W. Wood, T. Nozawa, A.A. Mirin, D.R. Cayan, and M.D. Dettinger. Human-induced changes in the hydrology of the Western United States. *Science* 319:1080–1083.

Cayan, D.R., S.A. Kammerdiener, M.D. Dettinger, J.M. Caprio and D.H. Peterson. 2001. Changes in the onset of spring in the western United States. *Bulletin of the American Meteorological Society* 83:399–415.

Chen, D., M.J. la Guardia, E. Harvey, M. Amaral, K. Wohlfort, R.C. Hale. 2008. Polybrominated diphenly ethers in peregrine falcon (*Falco peregrines*) eggs from the northeastern U.S.. *Environmental Science & Technology* 42:7594–7600.

Crick, H. Q.P. 2004. The impact of climate change on birds. *Ibis* 146:48–56.

Fernie, K.J., J.L. Shutt, R.J. Letcher, I.J. Ritchie, and D.M. Bird. 2009. Environmentally relevant concentrations of DE-71 and HBCD alter eggshell thickness and reproductive success of American kestrels. *Environmental Science & Technology* 46:2124–2130.

Groshong, L.C. 2004. *Mapping riparian vegetation change in Yellowstone's Northern Range using high spatial resolution imagery*. Dissertation, University of Oregon, Eugene, Oregon.

Herzke, D., U. Berger, R. Kallenborn, T. Nygård, and W. Vetter. 2005. Brominated flame retardants and other organobromines in Norwegian predatory bird eggs. *Chemosphere* 61:441–449.

Law, R.J., M. Alaee, C.R. Allchin, J.P. Boon, M. Lebeuf, P. Lepom, and G.A. Stern. 2003. Levels and trends of polybrominated diphenylethers and other brominated flame retardants in wildlife. *Environmental International* 29:757–770.

Lins, H.F. and J.R. Slack. 1999. Streamflow trends in the United States. *Geophysical Research Letters* 26:227–230.

Park, J, A. Holden, V. Chu, M. Kim, A. Rhee, P. Patel, S. Yating, J. Linthicum, B.J. Walton, K. McKeown, N.P. Jewell, and K. Hooper. 2009. Time-trends and congener profiles of PBDEs and PCBs in California peregrine falcons (*Falco peregrinus*). *Environmental Science & Technology* 43:8744–8751.

Proffitt, K.M. 2008. Yellowstone National Park trumpeter swan conservation assessment. Rocky Mountains Cooperative Ecosystem Studies Unit, Cooperative Agreement Number H1200040001.

Proffitt, K.M., McEneany, T.P., White, P.J., and R.A. Garrott. 2009. Trumpeter swan abundance and growth rates in Yellowstone National Park. *The Journal of Wildlife Management* 73:728–736.

Ripple, W.J., and R.L. Beschta. 2006. Linking wolves to willows via risk-sensitive foraging by ungulates in the northern range Yellowstone ecosystem. *Forest Ecology and Management* 230:96–106. Saab, V., Block, W., Russell, R., Lehmkuhl, J., Bate, L., and R. White. 2007. Birds and burns of the interior West: descriptions, habitats, and management in western forests. Gen. Tech. Rep. PNW-GTR-712. Portland, OR: U.S. Department of Agriculture, Forest Service, Pacific Northwest Research Station.

Stewart, I.T., D.R. Cayan, and M.D. Dettinger. 2005. Changes toward earlier streamflow timing across western North America. *Journal of Climate* 18:1136–1155.

Smucker, K.M., R.L. Hutto, B.M. Steele. 2005. Changes in bird abundance after wildfire: importance of fire severity and time since fire. *Ecological Applications* 15:1535–1549.

U.S. Fish and Wildlife Service. 2003. Monitoring Plan for the American Peregrine Falcon, A Species Recovered Under the Endangered Species Act. U.S. Fish and Wildlife Service, Divisions of Endangered Species and Migratory Birds and State Programs, Pacific Region, Portland, OR. 53 pp.

Vorkamp, K. M. Thomsen, K. Falk, H. Leslie, S. Møller, and P.B. Sørensen. 2005. Temporal development of brominated flame retardants in peregrine Falcon (*Falco peregrinus*) eggs from South Greenland (1986–2003). *Environmental Science & Technology* 39:8199–8206.

Westerling, A.L., H.G. Hidalgo, D.R. Cayan, and T.W. Swetnam. 2006. Warming and earlier spring increase western U.S. forest wildfire activity. *Science* 313:940–943.



Biological Science technicians Lisa Baril (above) and Leslie Henry (below) survey breeding birds on Yellowstone Lake.

## Yellowstone Bird Program 2009 Annual Report