

#### NATIONAL PARK SERVICE

P.O. BOX 37127 WASHINGTON, D.C. 20013-7127

JAN 8 1988

The Director of the National Park Service is pleased to inform you that the following properties have been entered in the National Register of Historic Places beginning December 27, 1987 and ending January 02, 1988. For further information call (202) 343-9552.

STATE, County, Vicinity, Property, Address, (Date Listed)

CALIFORNIA, Los Angeles County, Santa Fe Springs, Hawkins-Nimocks Estate-Patricio Ontiveros Adobe, 12100 Telegraph Rd. (12/31/87)

CONNECTICUT, Fairfield County, Danbury, Hearthstone, 18 Brushy Hill Rd. (12/31/87)
CONNECTICUT, Litchfield County, Torrington, Torrington Fire Department Headquarters, 117 Water St. (12/31/87)

CONNECTICUT, Windham County, Thompson, Thompson Hill Historic District, Chase & Quaddick Rds., CT 193 & CT 200 (12/31/87)

GEORGIA, Washington County, Sandersville, Church-Smith-Harris Street Historic District, E. Church, S. Smith, and S. Harris Sts. (12/31/87)

INDIANA, Hamilton County, Atlanta, Roads Hotel, 150 E. Main St. (12/30/87)
INDIANA, Johnson County, Franklin, Zeppenfeld, August, House, 300 W. Jefferson St. (12/30/87)

IOWA, Des Moines County, Burlington, Hotel Burlington, 206 N. Third St. (12/31/87)

KENTUCKY, Lincoln County, Stanford vicinity, Withers, Horace, House, KY 590 (Hubble Rd.) (12/30/87)

MAINE, Androscoggin County, Lewiston, Clifford, John D., House, 14-16 Ware St. (12/30/87)

MAINE, Androscoggin County, Lewiston, Saint Mary's General Hospital, 45 Golder St. (12/30/87)

MAINE, Hancock County, Bucksport, Buck Memorial Library, Maine St. (12/30/87)

MAINE, Oxford County, Fryeburg, Fryeburg Registry of Deeds, 96 Main St. (12/30/87)

MARYLAND, Baltimore County, Catonsville, St. Charles College Historic District (Boundary Increase), 711 Maiden Choice La. (12/29/87)

MICHIGAN, Cass County, Niles vicinity, Smith's Chapel, Redfield Rd. between Brush & Fir Rds. (12-31-87)

MICHIGAN, Houghton County, Houghton, Shelden Avenue Historic District, Shelden, Lake, & Montezum Aves. (12/30/87)

MINNESOTA, St. Louis County, Archeological Site 21SL141, (12/31/87) MINNESOTA, St. Louis County, Archeological Site 21SL35, (12/29/87)

NEW YORK, Monroe County, Penfield vicinity, Rich, Samuel, House, 2204 Five Mile Line Rd. (12/30/87)

PENNSYLVANIA, Cumberland County, Mechanicsburg, Orris, Adam, House, 318 W. Main St. (12/30/87) PENNSYLVANIA, Lancaster County, Denver, Bucher Thal Historic District, Weaver Rd. (12/31/87)

PENNSYLVANIA, Montour County, Mooresburg, Mooresburg School, PA 642/45 (12/30/87)
PENNSYLVANIA, Schuylkill County, Pine Grove, Pine Grove Historic District, S. Tulpehocken & Mill Sts., & Swatara Creek (12/31/87)

TEXAS, Hartley County, Channing, Hartley County Courthouse and Jail, Railroad Ave. (12/31/87)

UTAH, Weber County, Ogden, Arvondor Apartments (Three-Story Apartment Buildings in Ogden, 1908-1928 MPS), 823 Twenty-third St. (12/31/87)

UTAH, Weber County, Ogden, Avelan Apartments (Three-Story Apartment Buildings in Ogden, 1908-1928 MPS), 449 Twenty-seventh St. (12/31/87)

UTAH, Weber County, Ogden, Avon Apartments (Three-Story Apartment Buildings in Ogden, 1908—1928 MPS), 961 Twenty-fifth St. (12/31/87)

UTAH, Weber County, Ogden, Barnhart Apartments (Three-Story Apartment Buildings in Ogden, 1908-1928 MPS), 336 Twenty-seventh St. (12/31/87)

UTAH, Weber County, Ogden, Downing Apartments (Three-Story Apartment Buildings in Ogden, 1908—1928 MPS), 357-359 Twenty-seventh St. (12/31/87)

UTAH, Weber County, Ogden, Fairview Apartments (Three-Story Apartment Buildings in Ogden, 1908-1928 MPS), 579-587 Twenty-seventh St. (12/31/87)

UTAH, Weber County, Ogden, Farnsworth Apartments (Three-Story Apartment Buildings in Ogden, 1908-1928 MPS), 2539 Jefferson Ave. (12/31/87)

UTAH, Weber County, Ogden, Fern-Marylyn Apartments (Three-Story Apartment Buildings in Ogden, 1908-1928 MPS), 2579 Adams Ave. (12/31/87)

UTAH, Weber County, Ogden, Flowers Apartments (Three-Story Apartment Buildings in Ogden, 1908-1928 MPS), 2681 Madison Ave. (12/31/87)

UTAH, Weber County, Ogden, Fontenelle Apartments (Three-Story Apartment Buildings in Ogden, 1908-1928 MPS), 2465-2475 Monroe Ave. (12/31/87)

UTAH, Weber County, Ogden, Geffas Apartments (Three-Story Apartment Buildings in Ogden, 1908-1928 MPS), 2675 Grant Ave. (12/31/87)

UTAH, Weber County, Ogden, Helms Apartments (Three-Story Apartment Buildings in Ogden, 1908—1928 MPS), 2248--2250 Jefferson Ave. (12/31/87)

UTAH, Weber County, Ogden, Hillcrest Apartments (Three-Story Apartment Buildings in Ogden, 1908—1928 MPS), 2485 Monroe Ave. (12/31/87)

UTAH, Weber County, Ogden, La Frantz Apartments (Three-Story Apartment Buildings in Ogden, 1908-1928 MPS), 461 Twenty-seventh St. (12/31/87)

UTAH, Weber County, Ogden, Ladywood Apartments (Three-Story Apartment Buildings in Ogden, 1908-1928 MPS), 670-690 Twenty-sixth St. (12/31/87)

UTAH, Weber County, Ogden, McGregor Apartments (Three-Story Apartment Buildings in Ogden, 1908-1928 MPS), 802-810 Twenty-fifth St. (12/31/87)

UTAH, Weber County, Ogden, Peery Apartments (Three-Story Apartment Buildings in Ogden, 1908—1928 MPS), 2461 Adams Ave. (12/31/87)

UTAH, Weber County, Ogden, Rose Apartments (Three-Story Apartment Buildings in Ogden, 1908-1928 MPS), 302-308 Twenty-seventh St. (12/31/87)

UTAH, Weber County, Ogden, Upton Apartments (Three-Story Apartment Buildings in Ogden, 1908—1928 MPS), 2300—2314 Jefferson Ave. (12/31/87)

### National Historic Landmarks designations:

DISTRICT OF COLUMBIA, Healy Building, Georgetown University (12/23/87) DISTRICT OF COLUMBIA, Hains Point, USS Sequoia (AG-23) (12/23/87)

MASSACHUSETTS, Malden, Converse Memorial Library (12/23/87)
MASSACHUSETTS, North Easton, H. H. Richardson Historic District (12/23/87)
MASSACHUSETTS, Quincy, The Crane Memorial Public Library (12/23/87)
MASSACHUSETTS, Woburn, Winn Memorial Library (12/23/87)

MICHIGAN, Bay View, Bay View Association (12/23/87)

NEW JERSEY, Navesink, All Saint's Memorial Church (12/23/87) NEW JERSEY, Newark, Grace Church (12/23/87)

NEW YORK, Brooklyn, Holy Trinity (Protestant Episcopal) Church (12/23/87)

NEW YORK, Buffalo, St. Paul's Cathedral (12/23/87)

NEW YORK, New York, Church of the Ascension (Protestant Episcopal) (12/23/87)

NEW YORK, New York, Low Memorial Library, Columbia (12/23/87)

NEW YORK, New York, Rockefeller Center (12/23/87)

NORTH CAROLINA, Raleigh, Christ Episcopal Church (12/23/87)

PENNSYLVANIA, Jim Thorpe, Saint Mark's Episcopal Church (12/23/87) PENNSYLVANIA, Marshallton, Humphry Marshall House (12/23/87)





#### NATIONAL PARK SERVICE

P.O. BOX 37127 WASHINGTON, D.C. 20013-7127

JAN 15 1988

The Director of the National Park Service is pleased to inform you that the following properties have been entered in the National Register of Historic Places beginning January 03, 1988 and ending January 09, 1988. For further information call (202) 343-9552.

STATE, County, Vicinity, Property, Address, (Date Listed)

ALABAMA, Bibb County, Centreville, Davidson-Smitherman House, 167 Third Ave., S. (01/06/88) ALABAMA, Hale County, Gallion vicinity, Hatch, Alfred, Place at Arcola, Rt. 1, Hale Co. Rd. #2 (01/06/88)

ARIZONA, Mohave County, Kingman, Blakely, Ross H., House (Kingman MRA), 519 E. Spring St. (01/07/88)

CALIFORNIA, Humboldt County, Ferndale vicinity, Fern Cottage Historic District, 2099 Centerville Rd. (01/07/88)

CALIFORNIA, Mendocino County, Ukiah, Held-Poage House, 603 W. Perkins St. (01/07/88)

CALIFORNIA, San Francisco County, San Francisco, Engine House No. 31, 1088 Green St. (01/07/88) CALIFORNIA, San Francisco County, San Francisco, Russian Hill-Macondray Lane District, Roughly 900-982 Green, 1918-1960 Jones, 15-84 Macondray & 1801-1809 Taylor (01/07/88)

CALIFORNIA, San Francisco County, San Francisco, Russian Hill-Paris Block Architectural District, Roughly 1017—1067 Green St. (01/07/88)

COLORADO, Denver County, Denver, Swallow Hill Historic District, Roughly bounded by Clarkson St., E. Seventeenth Ave., Downing St., & E. Colfax Ave. (01/07/88) COLORADO, Montezuma County, Mancos, Mancos Opera House, 136 W. Grand Ave. (01/07/88)

CONNECTICUT, Fairfield County, Danbury, Tarrywile, Southern Blvd. & Mountain Rd. (01/06/88)

MAINE, Cumberland County, Portland, Maine Central Railroad General Office Building, 222-224 St. John St. (01/07/88)

MAINE, Hancock County, Bucksport, Heywood, Phineas, House, 343 Maine St. (01/07/88)

MAINE, Hancock County, Southwest Harbor vicinity, Raventhorp, Greening Island (01/07/88)

MICHIGAN, Huron County, Port Hope, Melligan Store-Agriculture Hall (Port Hope MPS), 4432 Main St. (01/04/88)

NEBRASKA, Colfax County, Clarkson vicinity, Zion Presbyterian Church, 5 mi. SE of Clarkson off NE 15 (01/07/88)

NEW YORK, Albany County, Albany, Broadway-Livingston Avenue Historic District, Broadway & Livingston Ave. (01/07/88)

NEW YORK, Dutchess County, Beacon, Lower Main Street Historic District, 142-192 & 131-221 Main St. (01/07/88)

NEW YORK, Dutchess County, Red Hook, Halfway Diner, 39 N. Broadway (01/07/88)

NEW YORK, Nassau County, Port Washington, Monfort Cemetery, E of Main St. & Port Washington

Blvd. (01/07/88) NEW YORK, Putnam County, Brewster, First National Bank of Brewster, Main St. (01/07/88)

NEW YORK, Suffolk County, Setauket, Thompson House, N. Country Rd. (01/07/88)

NORTH CAROLINA, Rowan County, Salisbury, Salisbury Historic District (Boundary Increase),

Roughly bounded by S. Fulton, Horah, S. Main and McCubbins Sts. (01/06/88)

NORTH CAROLINA, Union County, Lee, Malcolm K., House, (01/05/88)

NORTH CAROLINA, Union County, Monroe vicinity, Waxhaw-Weddington Roads Historic District, Jet. of NC 75, NC 84 & W. Franklin St. (01/05/88)

NORTH CAROLINA, Union County, Monroe, Monroe Downtown Historic District, Roughly bounded by Jefferson, Church, Windsor & Stewart Sts (01/06/88)

NORTH CAROLINA, <u>Union County</u>, Monroe, <u>Monroe Residential Historic District</u>, Roughly bounded by Hough, Franklin, Jefferson, McCarten, Windsor, Sanford, Washington, Braden, Church & Hudson Sts. (01/06/88)

NORTH CAROLINA, Wake County, Raleigh, Oakwood Historic District (Boundary Increase), Portions of N. & S. Bloodworth Sts., N. & S. East Sts., N. Person St., E. Morgan St., New Bern Ave. & E. Edenton St. (01/06/88)

OREGON, Clackamas County, Lake Oswego, Lake Oswego Hunt Club Ensemble, 2725 SW Iron Mountian Blvd. (01/04/88)

PENNSYLVANIA, Berks County, Lobachsville vicinity, <u>Hartman Cider Press</u>, Keim Rd., 1.1 miles W of Lobachsville (01/07/88)

PENNSYLVANIA, Bucks County, Buckingham vicinity, Spring Valley Historic District, Mill Rd. and US 202 (01/07/88)

PENNSYLVANIA, Philadelphia County, Philadelphia, Center City West Commercial Historic District, Roughly bounded by Chestnut, Fifteenth, Walnut, Sansom & Twenty-first Sts. (01/07/88)
PENNSYLVANIA, Philadelphia County, Philadelphia, Pitcairn Building, 1027 Arch St. (01/07/88)
PENNSYLVANIA, Schuylkill County, Mt. Pleasant, Mt. Pleasant Historic District, TR 881 & SR 901 (01/07/88)

WISCONSIN, Vernon County, Larson Cave (01/06/88)

WYOMING, Natrona County, Powder River, Chicago and Northwestern Railroad Depot, 35231 W. Dakota Ave. (01/07/88)

The following properties were also entered in the National Register but were excluded from a previous notice:

CONNECTICUT, Fairfield County, Stamford, Church of the Holy Name (Downtown Stamford Ecclesiastical Complexes TR), 305 Washington Blvd. & 4 Pulaski St. (12/24/87)

CONNECTICUT, Fairfield County, Stamford, St. Benedict's Church (Downtown Stamford Ecclesiastical Complexes TR), 1A & 1B Saint Benedicts Circle (12/24/87)

CONNECTICUT, Fairfield County, Stamford, St. John's Protestant Episcopal Church (Downtown Stamford Ecclesiastical Complexes TR), 628, 628 b, & 628 c Main St. (12/24/87)

CONNECTICUT, Fairfield County, Stamford, St. Luke's Chapel (Downtown Stamford Ecclesiastical Complexes TR), 714 Pacific St. (12/24/87)

CONNECTICUT, Fairfield County, Stamford, St. Mary's Church (Downtown Stamford Ecclesiastical Complexes TR), 540 & 566 Elm St. (12/24/87)

CONNECTICUT, Fairfield County, Stamford, Unitarian-Universalist Church (Downtown Stamford Ecclesiastical Complexes TR), 20 Forest St. (12/24/87)

CONNECTICUT, Fairfield County, Stamford, Zion Lutheran Church (Downtown Stamford Ecclesiastical Complexes TR), 132 Glenbrook Rd. (12/24/87)

NEW YORK, <u>Dutchess County</u>, Chelsea, <u>Carman</u>, <u>Cornelius</u>, <u>House</u> (Chelsea MRA), River Rd. S. (12/30/87)

The following property has been removed from the National Register of Historic Places effective as follows:

WEST VIRGINIA, Wood County, Parkersburg, Robb Apartments (Downtown Parkersburg MRA), 201 Eighth St. (12/22/87)



## PRODE IN AMERICA

#### NATIONAL PARK SERVICE

P.O. BOX 37127 WASHINGTON, D.C. 20013-7127

JAN 22 1988

The Director of the National Park Service is pleased to inform you that the following properties have been entered in the National Register of Historic Places beginning January 10, 1988 and ending January 16, 1988. For further information call (202) 343-9552.

STATE, County, Vicinity, Property, Address, (Date Listed)

ALABAMA, Lee County, Auburn, Old Rotation, Auburn University (01/14/88)

CALIFORNIA, Humboldt County, Eureka, Clark, William S., House, 1406 C St. (01/14/88)
CALIFORNIA, Los Angeles County, Los Angeles, South Bonnie Brae Tract Historic District, 1026—1053 S. Bonnie Brae St. and 1830—1851 W. Eleventh St. (01/14/88)
CALIFORNIA, Los Angeles County, Passdone, Smith, Ernest W. House, 272 S. Los Rebles Ave.

CALIFORNIA, Los Angeles County, Pasadena, Smith, Ernest W., House, 272 S. Los Robles Ave. (01/14/88)

CALIFORNIA, Sonoma County, Santa Rosa, Sweet House, 607 Cherry St. (01/14/88)

CONNECTICUT, New Haven County, Waterbury, Matthews and Willard Factory, 16 Cherry Ave. (01/14/88)

CONNECTICUT, New Haven County, Waterbury, Stapleton Building, 751 N. Main St. (01/14/88)

FLORIDA, Alachua County, Gainesville, Southeast Gainesville Residential District, Roughly bounded by E. University Ave., S.E. Ninth St., S.E. Fifth Ave., and Sweetwater Branch (01/14/88)

GEORGIA, Ben Hill County, Fitzgerald, Holtzendorf Apartments, 105 W. Pine St. (01/12/88)

KANSAS, Cowley County, Winfield, Winfield Public Carnegie Library (Carnegie Libraries of Kansas TR), 1001 Millington St. (01/11/88)

KANSAS, Montgomery County, Independence, Independence Public Carnegie Library (Carnegie Libraries of Kansas TR), 220 E. Maple (01/11/88)

KENTUCKY, Grayson County, Leitchfield, Court Square Historic District (Boundary Increase), 106 & 104 N. Main (01/12/88)

LOUISIANA, Rapides Parish, Alexandria vicinity, Inglewood Plantation Historic District, Off US 71 (01/14/88)

NEW YORK, Oneida County, Remsen, Welsh Calvinistic Methodist Church, Prospect St. (01/13/88)

NORTH CAROLINA, Forsyth County, Bethania, Stauber, Samuel B., Farm, SR 1611 (01/12/88) NORTH CAROLINA, Rowan County, Salisbury, Shaver Rental Houses District, 303, 309 & 315 W. Council & 120 N. Jackson (01/12/88)

NORTH CAROLINA, Wake County, Knightdale vicinity, Knight, Henry H. and Bettie S., Farm, US 64 (01/12/88)

TENNESSEE, Montgomery County, Louisa Furnace (40MT379) (Iron Industry on the Western Highland Rim 1790s-1920s MPS) (01/12/88)

TENNESSEE, Montgomery County, Poplar Spring Furnace (40MT376) (Iron Industry on the Western Highland Rim 1790s—1920s MPS) (01/12/88)

TENNESSEE, Montgomery County, Washington Furnace and Forge (40MT382) (Iron Industry on the Western Highland Rim 1790s—1920s MPS) (01/12/88)

TENNESSEE, Montgomery County, Yellow Creek Furnace and Forge (40MT371) (Iron Industry on the Western Highland Rim 1790s—1920s MPS) (01/12/88)

WISCONSIN, <u>Dodge County</u>, Mayville, <u>Beaumont Hotel</u>, 45 Main St. (01/13/88) WISCONSIN, <u>Eau Claire County</u>, <u>Eau Claire</u>, St. Joseph's Chapel, Sacred Heart Cemetery, Omaha St.

(01/14/88)
WISCONSIN, Eau Claire County, Eau Claire, Temple of Free Masonry, 616 Graham Ave. (01/14/88)

The following properties were also entered in the National Register but were excluded from a previous notice:

IDAHO, Oneida County, Malad, Oneida County Courthouse (County Courthouses In Idaho MPS), Court St. (11/27/87)

MASSACHUSETTS, Middlesex County, Cambridge, Harvard Yard Historic District (Cambridge MRA), Harvard Yard bounded by underpass, Broadway and Quincy Sts., Massachusetts Ave., and Peabody St. (12/14/87)

Correction: The property below was erroneously listed on the list dated 12/24/87:

MASSACHUSETTS, Middlesex County, Cambridge, Harvard Square Historic District (Cambridge MRA), Roughly bounded by Harvard, Massachusetts Ave., Mt. Auburn, Winthrop, Bennett, Story, and Church Sts.

The following property has been removed from the National Register of Historic Places effective as follows:

WEST VIRGINIA, <u>Wood County</u>, Parkersburg, <u>West Central WV Community Action Assoc.</u>, <u>Inc.</u> (<u>Downtonw Parkersburg MRA</u>), 804 Ann St. (01/05/88)



## TAKE PRIDE N AMERICA

#### NATIONAL PARK SERVICE

P.O. BOX 37127 WASHINGTON, D.C. 20013-7127

JAN 29 1988

The Director of the National Park Service is pleased to inform you that the following properties have been entered in the National Register of Historic Places beginning January 17, 1988 and ending January 23, 1988. For further information call (202) 343-9552.

STATE, County, Vicinity, Property, Address, (Date Listed)

ARIZONA, Yavapai County, Prescott, Kenwill Apartments (Prescott Territorial Buildings MRA), 119—127 E. Goodwin St. (01/21/88)

ARKANSAS, Lincoln County, Relfs Bluff, Mt. Zion Presbyterian Church, AR 81 (01/21/88) ARKANSAS, Phillips County, Helena, Altman House, 1202 Perry St. (01/21/88)

CALIFORNIA, Los Angeles County, Hollywood, La Belle Tour, 6200 Franklin Ave. (01/22/88) CALIFORNIA, San Francisco County, San Francisco, Russian Hill-Vallejo Street Crest District, Roughly 1020-1032 Broadway, 1-49 Florence, 1728-1742 Jones, 1-7 Russian Hill Pl., 1629-1715 Taylor, & 1000-1085 Vallejo (01/22/88)

CALIFORNIA, Santa Cruz County, Capitola, Old Riverview Historic District, Blue Gum Ave., Capitola Ave., Riverview Ave., Riverview Dr., and Wharf Rd. (01/22/88)

DISTRICT OF COLUMBIA, Washington, White-Meyer House, 1624 Crescent Pl., NW (01/20/88)

ILLINOIS, Christian County, Taylorville, Taylorville Chautauqua Auditorium, Manners Park (01/21/88) ILLINOIS, Cook County, Oak Park, Marshall Field and Company Store, 1144 W. Lake St. (01/21/88) ILLINOIS, Cook County, Tinley Park, Vogt, Karl, Building, 6811 Hickory St. (01/21/88)

LOUISIANA, Catahoula Parish, Trinity, Kirby House, Spencer and Pearl Sts. (01/21/88)
LOUISIANA, St. John the Baptist Parish, LaPlace, Montegut Plantation House, 402 E. Fifth St. (01/21/88)

MISSISSIPPI, Grenada County, Grenada, Grenada Masonic Temple (Grenada MRA), 210 S. Main St. (01/20/88)

MISSISSIPPI, Grenada County, Grenada, Lee-DuBard House (Grenada MRA), 317 Third St. (01/20/88) MISSISSIPPI, Grenada County, Grenada, Odd Fellows and Confederate Cemetery (Grenada MRA), Corner of Cemetery & Commerce Sts. (01/20/88)

MISSISSIPPI, Grenada County, Grenada, South Main Historic District (Grenada MRA), S. Main St. (01/20/88)

MISSISSIPPI, Grenada County, Grenada, Walthall, Sen. Edward C., House (Grenada MRA), 73 College Blvd. (01/20/88)

NEBRASKA, Lancaster County, Lincoln, Lincoln Liberty Life Insurance Building, 113 N. Eleventh St. (01/19/88)

NEBRASKA, Lancaster County, Lincoln, Metropolitan Apartments, 502 S. Twelfth St.

- OHIO, Columbiana County, East Liverpool, Cawood, Richard L., Residence, 2600 St. Clair Ave. (01/21/88)
- OHIO, Erie County, Sandusky, Cable Park Historic District, 1103-1234 Wayne St. (01/21/88)
- SOUTH CAROLINA, Greenville County, Travelers Rest vicinity, Salmon, George, House, SC 414, 1.8 mi. W of US 25 (01/21/88)
- SOUTH CAROLINA, York County, Rock Hill, US Post Office and Courthouse, 102 Main St. (01/21/88)
- WISCONSIN, Dane County, Stoughton, Iverson-Johnson House, 327 E. Washington St. (01/21/88)
- The following properties were also entered in the National Register but were excluded from a previous notice:
- MONTANA, Silver Bow County, Butte vicinity, Ramsay Historic District, 6.5 mi. W of Butte on I 90 (01/14/88)
- NEBRASKA, Merrick County, Centeral City, Hord, Heber, House, 1505 Sixteenth St. (12/07/87)
- TEXAS, Harris County, Houston, Anderson, John W., House (Houston Heights MRA), 711 Columbia (01/15/88)
- TEXAS, Harris County, Houston, Baring, Otto H., House (Houston Heights MRA), 1030 Rutland (01/15/88)
- TEXAS, Harris County, Houston, Burlingame, George L., House (Houston Heights MRA), 1238 Harvard (01/15/88)
- TEXAS, Harris County, Houston, Clare, J. H., House (Houston Heights MRA), 939 Arlington (01/15/88) TEXAS, Harris County, Houston, Copeland, Austin, House I (Houston Heights MRA), 921 Arlington (01/15/88)
- TEXAS, Harris County, Houston, Copeland, Austin, House II (Houston Heights MRA), 925 Arlington (01/15/88)
- TEXAS, Harris County, Houston, Durham, Jay L., House (Houston Heights MRA), 921 Heights Blvd. (01/15/88)
- TEXAS, Harris County, Houston, Fluegel, William F., House (Houston Heights MRA), 1327 Ashland (01/15/88)
- TEXAS, Harris County, Houston, House at 1217 Harvard (Houston Heights MRA), 1217 Harvard (01/15/88)
- TEXAS, Harris County, Houston, House at 1220 Harvard (Houston Heights MRA), 1220 Harvard (01/15/88)
- TEXAS, Harris County, Houston, House at 1435 Heights Boulevard (Houston Heights MRA), 1435 Heights Blvd. (01/15/88)
- TEXAS, Harris County, Houston, Kennedy, Marshall W., House (Houston Heights MRA), 1122 Harvard (01/15/88)
- TEXAS, Harris County, Houston, Lindenberg, Emil, House (Houston Heights MRA), 1445 Harvard (01/15/88)
- TEXAS, Harris County, Houston, McCain, Henry Hicks, House (Houston Heights MRA), 1026 Allston (01/15/88)
- TEXAS, Harris County, Houston, Morton Brothers Grocery (Houston Heights MRA), 401 W. Ninth (01/15/88)
- TEXAS, Harris County, Houston, Roessler, Charles, House (Houston Heights MRA), 736 Cortlandt (01/15/88)
- TEXAS, Harris County, Houston, Shoaf, John H., House (Houston Heights MRA), 2030 Arlington (01/15/88)

Correction: The following properties appeared erroneously on the list dated 11/27/87 and have been corrected to read as follows:

AMERICAN SAMOA, Western Division, A'a Village Site (AS34-33) (11/19/87)
AMERICAN SAMOA, Western Division, Tataga-Matau Fortified Quarry Complex (AS-34-10) (11/19/87)



## TAKE MARKA

#### NATIONAL PARK SERVICE

P.O. BOX 37127 WASHINGTON, D.C. 20013-7127

**FEB** 5 1988

The Director of the National Park Service is pleased to inform you that the following properties have been entered in the National Register of Historic Places beginning January 24, 1988 and ending January 30, 1988. For further information call (202) 343-9552.

STATE, County, Vicinity, Property, Address, (Date Listed)

ARIZONA, Apache County, Maverick vicinity, PS Knoll Lookout Complex (National Forest Fire Lookouts in the Southwestern Region TR), Apache-Sitgreaves National Forest (01/28/88)

ARIZONA, Apache County, McNary vicinity, Lake Mountain Lookout Complex (National Forest Fire Lookouts in the Southwestern Region TR), Off Vernon McNary Rd. (01/28/88)

ARIZONA, Cochise County, Elfrida vicinity, Monte Vista Lookout Cabin (National Forest Fire Lookouts in the Southwestern Region TR), Monte Vista Peak (01/28/88)

ARIZONA, Cochise County, Portal vicinity, Barfoot Lookout Complex (National Forest Fire Lookouts in the Southwestern Region TR), Buena Vista Peak (01/28/88)

ARIZONA, Cochise County, Portal vicinity, Silver Peak Lookout Complex (National Forest Fire Lookouts in the Southwestern Region TR), Coronado National Forest (01/28/88)

ARIZONA, Coconino County, Beaver Park vicinity, Promontory Butte Lookout Complex (National Forest Fire Lookouts in the Southwestern Region TR), Rim Rd., Apache-Sitgreaves National Forest (01/28/88)

ARIZONA, Coconino County, Bellemont vicinity, Volunteer Lookout Cabin (National Forest Fire Lookouts in the Southwestern Region TR), Kaibab National Forest (01/27/88)

ARIZONA, Coconino County, Big Springs vicinity, Dry Park Lookout Cabin and Storage Sheds (National Forest Fire Lookouts in the Southwestern Region TR), Kaibab National Forest (01/28/88)

ARIZONA, Coconino County, Big Springs, Big Springs Lookout Tower (National Forest Fire Lookouts in the Southwestern Region TR), Kaibab National Forest (01/28/88)

ARIZONA, Coconino County, Blue Ridge, Moqui Lookout Cabin (National Forest Fire Lookouts in the Southwestern Region TR), Coconino National Forest (01/28/88)

ARIZONA, Coconino County, Buck Mountain, Buck Mountain Lookout Tower (National Forest Fire Lookouts in the Southwestern Region TR), Coconino National Forest (01/28/88)

ARIZONA, Coconino County, Flagstaff vicinity, Woody Mountain Lookout Tower (National Forest Fire Lookouts in the Southwestern Region TR), Rogers Lake (01/28/88)

ARIZONA, Coconino County, Happy Jack vicinity, Lee Butte Lookout Tower and Cabin (National Forest Fire Lookouts in the Southwestern Region TR), Woods Canyon (01/28/88)

ARIZONA, Coconino County, Jacob Lake, Jacob Lake Lookout Tower (National Forest Fire Lookouts in the Southwestern Region TR), Grand Canyon Hwy. (01/28/88)

ARIZONA, Coconino County, Mormon Lake vicinity, Mormon Lake Lookout Cabin (National Forest Fire Lookouts in the Southwestern Region TR), Coconino National Forest (01/28/88)

ARIZONA, Coconino County, Pumpkin Center vicinity, Kendrick Lookout Cabin (National Forest Fire Lookouts in the Southwestern Region TR), Kaibab National Forest (01/28/88)

ARIZONA, Coconino County, Twin Lakes, Grandview Lookout Tower and Cabin (National Forest Fire Lookouts in the Southwestern Region TR), Off Coconino Rim Rd. (01/28/88)

ARIZONA, Gila County, Tonto Village vicinity, Diamond Point Lookout Cabin (National Forest Fire Lookouts in the Southwestern Region TR), Tonto National Forest (01/28/88)

- ARIZONA, Graham County, Bonita vicinity, West Peak Lookout Tower (National Forest Fire Lookouts in the Southwestern Region TR), Coronado National Forest (01/28/88)
- ARIZONA, Graham County, Old Columbine vicinity, Heliograph Lookout Complex (National Forest Fire Lookouts in the Southwestern Region TR), Coronado National Forest (01/28/88)
- ARIZONA, Graham County, Old Columbine vicinity, Webb Peak Lookout Tower (National Forest Fire Lookouts in the Southwestern Region TR), Off AZ 366 (01/28/88)
- ARIZONA, Greenlee County, Mogollon Rim, Bear Mountain Lookout Complex (National Forest Fire Lookouts in the Southwestern Region TR), Apache-Sitgreaves National Forest (01/28/88)
- ARIZONA, Navajo County, Mogollon Rim, Deer Springs Lookout Complex (National Forest Fire Lookouts in the Southwestern Region TR), Apache-Sitgreaves National Forest (01/28/88)
- ARIZONA, Pima County, Tucson vicinity, Lemmon Rock Lookout House (National Forest Fire Lookouts in the Southwestern Region TR), Coronado National Forest (01/28/88)
- ARIZONA, Pima County, Tucson, El Encanto Estates Residential Historic District, Roughly bounded by Country Club Rd., Broadway Blvd., Fifth St., & Jones St. (01/29/88)
- ARIZONA, Santa Cruz County, Tubac vicinity, Atascosa Lookout House (National Forest Fire Lookouts in the Southwestern Region TR), Coronado National Forest (01/28/88)
- ARIZONA, Yavapai County, Camp Wood vicinity, Hyde Mountain Lookout House (National Forest Fire Lookouts in the Southwestern Region TR), Prescott National Forest (01/28/88)
- ARIZONA, Yavapai County, Mingus vicinity, Mingus Lookout Complex (National Forest Fire Lookouts in the Southwestern Region TR), Prescott National Forest (01/28/88)
- ARIZONA, Yavapai County, Potatoe Patch vicinity, Mount Union Lookout Cabin (National Forest Fire Lookouts in the Southwestern Region TR), Prescott National Forest (01/28/88)
- ARKANSAS, Benton County, Bella Vista vicinity, New Home School and Church (Benton County MRA), S of Bella Vista on McKisic Creek Rd. (01/28/88)
- ARKANSAS, <u>Benton County</u>, Bella Vista, <u>Blackwell--Paisley Cabin (Benton County MRA)</u>, Suits-Us Dr. (01/28/88)
- ARKANSAS, Benton County, Bella Vista, Bogan Cabin (Benton County MRA), Cedarcrest Mountain (01/28/88)
- ARKANSAS, Benton County, Bella Vista, Deaton Cabin (Benton County MRA), Suits Us Rd. (01/28/88)
- ARKANSAS, Benton County, Bella Vista, Lamberton Cabin (Benton County MRA), 8 North Mountain (01/28/88)
- ARKANSAS, Benton County, Bella Vista, Pharr Cabin (Benton County MRA), 2 North Mountain (01/28/88)
- ARKANSAS, Benton County, Bella Vista, Princedom Cabin (Benton County MRA), Lookout Dr. (01/28/88)
- ARKANSAS, Benton County, Bella Vista, Sutherlin Cabin (Benton County MRA), 4 North Mountain (01/28/88)
- ARKANSAS, Benton County, Bella Vista, Wonderland Cave (Benton County MRA), Dertmoor Rd. (01/28/88)
- ARKANSAS, Benton County, Bentonville vicinity, Breedlove House and Water Tower (Benton County MRA), Rt. 4 (01/28/88)
- ARKANSAS, Benton County, Rogers vicinity, James House (Benton County MRA), Rt. 2 (01/28/88)
- ARKANSAS, Benton County, Bentonville, Alden House (Benton County MRA), Rt. 1 (01/28/88)
- ARKANSAS, Benton County, Bentonville, Benton County Courthouse (Benton County MRA), 106 S.E. A St. (01/28/88)
- ARKANSAS, Benton County, Bentonville, Benton County Jail (Benton County MRA), 212 N. Main St. (01/28/88)
- ARKANSAS, Benton County, Bentonville, Bentonville High School (Benton County MRA), 410 N.W. Second St. (01/28/88)

- ARKANSAS, Benton County, Bentonville, Bentonville Train Station (Benton County MRA), 414 S. Main St. (01/28/88)
- ARKANSAS, Benton County, Bentonville, Bertschy House (Benton County MRA), 507 N.W. Fifth St. (01/28/88)
- ARKANSAS, Benton County, Bentonville, Blake House (Benton County MRA), 211 S.E. A St. (01/28/88) ARKANSAS, Benton County, Bentonville, Bogart Hardware Building (Benton County MRA), 112 E. Central (01/28/88)
- ARKANSAS, Benton County, Bentonville, Braithwaite House (Benton County MRA), Old Bella Vista Hwv. (01/28/88)
- ARKANSAS, Benton County, Bentonville, Craig-Bryan House (Benton County MRA), 307 W. Central (01/28/88)
- ARKANSAS, Benton County, Bentonville, Daniels House (Benton County MRA), 902 E. Central (01/28/88)
- ARKANSAS, Benton County, Bella Vista, Hagler-Cole Cabin (Benton County MRA), Mt. Pisqua Dr. (01/28/88)
- ARKANSAS, Benton County, Bentonville, Henry—Thompson House (Benton County MRA), 302 S.E. Second St. (01/28/88)
- ARKANSAS, Benton County, Bentonville, Jackson House (Benton County MRA), 207 W. Central (01/28/88)
- ARKANSAS, Benton County, Bentonville, Koons House (Benton County MRA), 409 Fifth St., NW (01/28/88)
- ARKANSAS, Benton County, Bentonville, Linebarger House (Benton County MRA), 606 W. Central (01/28/88)
- ARKANSAS, Benton County, Bentonville, Macon—Harrison House (Benton County MRA), 309 NE Second St. (01/28/88)
- ARKANSAS, Benton County, Bentonville, Maxwell-Hinman House (Benton County MRA), 902 N.W. Second St. (01/28/88)
- ARKANSAS, Benton County, Bentonville, Morris House (Benton County MRA), 407 S.W. Fourth St. (01/28/88)
- ARKANSAS, Benton County, Bentonville, Rice House (Benton County MRA), 501 N.W. A St. (01/28/88) ARKANSAS, Benton County, Bentonville, Roy's Office Supply Building (Benton County MRA), 110 E. Central (01/28/88)
- ARKANSAS, Benton County, Bentonville, Young, Col., House (Benton County MRA), 1007 S.E. Fifth St. (01/28/88)
- ARKANSAS, Benton County, Bethel Heights, Beasley Homestead (Benton County MRA), US 71 (01/28/88)
- ARKANSAS, Benton County, Cave Springs, Methodist Church (Benton County MRA), AR 112 and AR 264 (01/28/88)
- ARKANSAS, Benton County, Cave Springs, Shores Warehouse (Benton County MRA), Main St. (01/28/88)
- ARKANSAS, Benton County, Decatur vicinity, Spavinaw Creek Bridge (Benton County MRA), 4 mi. N of Decatur on CR 29 (01/28/88)
- ARKANSAS, Benton County, Garfield vicinity, Markey House (Benton County MRA), Rt. 1 (01/28/88)
- ARKANSAS, Benton County, Gentry, Bank of Gentry (Benton County MRA), Main St. (01/28/88)
- ARKANSAS, Benton County, Gentry, Carl House (Benton County MRA), 70 Main St. (01/28/88)
- ARKANSAS, Benton County, Gentry, Mitchell House (Benton County MRA), 115 N. Nelson (01/28/88)
- ARKANSAS, Benton County, Gravette vicinity, Bolin Barn and Smokehouse (Benton County MRA), SE of Gravette on Spavinaw Creek Rd. (01/28/88)
- ARKANSAS, Benton County, Gravette, Kindley House (Benton County MRA), 503 Charlotte St. (01/28/88)

- ARKANSAS, Benton County, Hiwassee vicinity, Banks House (Benton County MRA), AR 72, W of Hiwassee (01/28/88)
- ARKANSAS, Benton County, Hiwassee, Hiwassee Bank Building (Benton County MRA), Main St./AR 279 (01/28/88)
- ARKANSAS, Benton County, Logan Community vicinity, Gailey Hollow Farmstead (Benton County MRA), 1/4 mi. E of Logan intersection (01/28/88)
- ARKANSAS, Benton County, Logan Community vicinity, McIntyre House (Benton County MRA), Logan Rd. (01/28/88)
- ARKANSAS, Benton County, Lowell, Green Barn (Benton County MRA), McClure St. (01/28/88)
- ARKANSAS, Benton County, Lowell, Pinkston-Mays Store Building (Benton County MRA), 107-109 Lackson St. (01/28/88)
- ARKANSAS, Benton County, Maysville vicinity, Coats School (Benton County MRA), Spavinaw Creek Rd. (01/28/88)
- ARKANSAS, Benton County, Maysville, Sellers Farm (Benton County MRA), Old Hwy. on State Line (01/28/88)
- ARKANSAS, Benton County, Monte Ne vicinity, Stack Barn (Benton County MRA), AR 94 Spur (01/28/88)
- ARKANSAS, Benton County, Norwood Community vicinity, Norwood School (Benton County MRA), Norwood Rd. and AR 16 (01/28/88)
- ARKANSAS, Benton County, Osage Mills, Council Grove Methodist Church (Benton County MRA), Osage Mills Rd. (01/28/88)
- ARKANSAS, Benton County, Osage Mills, Osage Mills Dam (Benton County MRA), N of Osage Mills on Little Osage Creek (01/28/88)
- ARKANSAS, Benton County, Osage Mills, Piercy Farmstead (Benton County MRA), Osage Mills Rd. (01/28/88)
- ARKANSAS, Benton County, Osage Mills, Rife Farmstead (Benton County MRA), Osage Mills Rd. (01/28/88)
- ARKANSAS, Benton County, Pea Ridge vicinity, Shady Grove School (Benton County MRA), AR 94 (01/28/88)
- ARKANSAS, Benton County, Pea Ridge, Miller Homestead (Benton County MRA), 1/2 mi. E AR 94 (01/28/88)
- ARKANSAS, Benton County, Rogers, Blackburn House (Benton County MRA), 220 N. Fourth St. (01/28/88)
- ARKANSAS, Benton County, Rogers, Bryan House No. 2 (Benton County MRA), 321 E. Locust St. (01/28/88)
- ARKANSAS, Benton County, Rogers, Campbell House (Benton County MRA), 714 W. Third St. (01/28/88)
- ARKANSAS, Benton County, Rogers, Drane House (Benton County MRA), 1004 S. First St. (01/28/88)
- ARKANSAS, Benton County, Rogers, Freeman-Felker House (Benton County MRA), 318 W. Elm St. (01/28/88)
- ARKANSAS, Benton County, Rogers, Kefauver House (Benton County MRA), 224 W. Cherry St. (01/28/88)
- ARKANSAS, Benton County, Rogers, Lane Hotel (Benton County MRA), 121 W. Poplar St. (01/28/88) ARKANSAS, Benton County, Rogers, Lillard-Sprague House (Benton County MRA), Pleasant Grove Rd. (01/28/88)
- ARKANSAS, Benton County, Rogers, Merrill House (Benton County MRA), 617 S. Sixth (01/28/88)
- ARKANSAS, Benton County, Rogers, Myler House (Benton County MRA), 315 N. Third St. (01/28/88) ARKANSAS, Benton County, Rogers, Parks—Reagan House (Benton County MRA), 410 W. Poplar St. (01/28/88)

- ARKANSAS, Benton County, Rogers, Raney House (Benton County MRA), 1331 Monte Ne (01/28/88)
- ARKANSAS, Benton County, Rogers, Rife House (Benton County MRA), 1515 S. Eighth St. (01/28/88)
- ARKANSAS, Benton County, Rogers, Rogers City Hall (Benton County MRA), 202 W. Elm St. (01/28/88)
- ARKANSAS, Benton County, Rogers, Rogers Post Office Building (Benton County MRA), 120 W. Poplar St. (01/28/88)
- ARKANSAS, Benton County, Rogers, Stroud House (Benton County MRA), 204 S. Third St. (01/28/88)
- ARKANSAS, Benton County, Rogers, Vinson House (Benton County MRA), 1016 S. Fourth (01/28/88)
- ARKANSAS, Benton County, Rogers, Walnut Street Historic District (Benton County MRA), Walnut St. (01/28/88)
- ARKANSAS, Benton County, Siloam Springs vicinity, Gypsy Camp Historic District (Benton County MRA), Off AR 59 (01/28/88)
- ARKANSAS, Benton County, Siloam Springs vicinity, Illinois River Bridge (Benton County MRA), 6 mi. E of Siloam Springs (01/28/88)
- ARKANSAS, Benton County, Siloam Springs, Bartell, Fred, House (Benton County MRA), 324 E. Twin Springs St. (01/28/88)
- ARKANSAS, Benton County, Siloam Springs, Bratt-Smiley House (Benton County MRA), University and Broadway (01/28/88)
- ARKANSAS, Benton County, Siloam Springs, Connelly—Harrington House (Benton County MRA), 115 E. University (01/28/88)
- ARKANSAS, Benton County, Siloam Springs, <u>Duckworth-Williams House (Benton County MRA)</u>, 103 S. College (01/28/88)
- ARKANSAS, Benton County, Siloam Springs, First National Bank (Benton County MRA), 109 E. University (01/28/88)
- ARKANSAS, Benton County, Siloam Springs, German Builder's House (Benton County MRA), 315 E. Central (01/28/88)
- ARKANSAS, Benton County, Siloam Springs, House at 305 E. Ashley (Benton County MRA), 305 E. Ashley (01/28/88)
- ARKANSAS, Benton County, Siloam Springs, Maxwell-Sweet House (Benton County MRA), 114 S. College (01/28/88)
- ARKANSAS, Benton County, Siloam Springs, Quell House (Benton County MRA), 222 S. Wright (01/28/88)
- ARKANSAS, Benton County, Siloam Springs, Siloam Springs City Park (Benton County MRA), Downtown Siloam Springs (01/28/88)
- ARKANSAS, Benton County, Siloam Springs, Siloam Springs Train Station (Benton County MRA), E. Jefferson (01/28/88)
- ARKANSAS, Benton County, Siloam Springs, Stockton Building (Benton County MRA), 113 N. Broadway (01/28/88)
- ARKANSAS, Benton County, Siloam Springs, Thurmond House (Benton County MRA), 407 Britt (01/28/88)
- ARKANSAS, Benton County, Springdale, McCleod House (Benton County MRA), Rt. 1 (01/28/88)
- ARKANSAS, Benton County, Springtown, Wasson House (Benton County MRA), Main St. (01/28/88)
- ARKANSAS, Benton County, Sulphur Springs, Jones House (Benton County MRA), 220 Bush St. (01/28/88)
- ARKANSAS, Benton County, Sulphur Springs, Shiloh House (Benton County MRA), Off Kibler St. (01/28/88)
- ARKANSAS, Benton County, Tontitown vicinity, Osage Creek Bridge (Benton County MRA), 4/2mi. N of Tontitown (01/28/88)

ARKANSAS, Benton County, Vaughn vicinity, Douglas House (Benton County MRA), 8 mi. off of AR 12 (01/28/88)

ARKANSAS, Garland County, Hot Springs, Hot Springs High School, Oak St. between Orange and Olive Sts. (01/28/88)

CALIFORNIA, Los Angeles County, Los Angeles, South Serrano Avenue Historic District, 400 blk. of S. Serrano Ave. (01/28/88)

COLORADO, Boulder County, Estes Park vicinity, Thunder Lake Patrol Cabin (Rocky Mountain National Park MRA), Thunder Lake (01/29/88)

COLORADO, Boulder County, Estes Park vicinity, Wild Basin House (Rocky Mountain National Park MRA), Wild Basin (01/29/88)

COLORADO, Boulder County, Estes Park vicinity, Wild Basin Ranger Station and House (Rocky Mountain National Park MRA), Wild Basin (01/29/88)

COLORADO, Denver County, Denver, Bats Grocery Store, 4336 Clayton St. (01/28/88)

COLORADO, Grand County, Estes Park vicinity, Timber Creek Campground Comfort Station No. 245 (Rocky Mountain National Park MRA), Timber Creek Campground (01/29/88)

COLORADO, Grand County, Estes Park vicinity, Timber Creek Campground Comfort Station No. 246 (Rocky Mountain National Park MRA), Timber Creek Campground (01/29/88)

COLORADO, Grand County, Estes Park vicinity, Timber Creek Campground Comfort Station No. 247 (Rocky Mountain National Park MRA), Timber Creek Campground (01/29/88)

COLORADO, Grand County, Estes Park vicinity, Timber Creek Road Camp Storage Building (Rocky Mountain National Park MRA), Timber Creek Rd. (01/29/88)

COLORADO, Grand County, Estes Park vicinity, <u>Timberline Cabin (Rocky Mountain National Park MRA)</u>, Fall River Rd. (01/29/88)

COLORADO, Grand County, Grand Lake vicinity, <u>Dutchtown (Rocky Mountain National Park MRA)</u>, Ditch Rd. (01/29/88)

COLORADO, Larimer County, Estes Park vicinity, Bear Lake Comfort Station (Rocky Mountain National Park MRA), Bear Lake (01/29/88)

COLORADO, Larimer County, Estes Park vicinity, Bear Lake Ranger Station (Rocky Mountain National Park MRA), Bear Lake (01/29/88)

COLORADO, Larimer County, Estes Park vicinity, Fall River Entrance Historic District (Rocky Mountain National Park MRA), Fall River Entrance (01/29/88)

COLORADO, Larimer County, Estes Park vicinity, Fall River Pass Ranger Station (Rocky Mountain National Park MRA), Fall River Pass (01/29/88)

COLORADO, Larimer County, Estes Park vicinity, Fern Lake Patrol Cabin (Rocky Mountain National Park MRA), Fern Lake (01/29/88)

CONNECTICUT, New Haven County, New Haven, Winchester Repeating Arms Company Historic District, Roughly bounded by Sherman Pkwy., Ivy St., Mansfield St., Admiral St., and Sachem St.(01/28/88)

DELAWARE, Kent County, Felton, Felton Historic District, Roughly bounded by North, Walnut, Butterworth, Main, and Niles Sts. (01/26/88)

DELAWARE, New Castle County, Newark vicinity, Poplar Hall, 3176 Denny Rd. (01/26/88)

DELAWARE, New Castle County, Wilmington vicinity, Breck's Mill Area—Henry Clay Village Historic District (Boundary Increase—Decrease), Rising Sun La. and Kennett Pike (01/25/88)

- ILLINOIS, Peoria County, Peoria, Peace and Harvest, Jefferson and Hamilton Sts. (01/25/88)
- KENTUCKY, Greenup County, Greenup, Front Street District (Greenup MRA), Front St. (01/27/88)
- KENTUCKY, Greenup County, Greenup, Greenup Masonic Lodge (Greenup MRA), 314 Main St. (01/27/88)
- KENTUCKY, Greenup County, Greenup, KY 2541 Bridge (Greenup MRA), Main St. over Little Sandy River (01/27/88)
- KENTUCKY, Greenup County, Greenup, Kouns-Hoffman House (Greenup MRA), 208 Jefferson St. (01/27/88)
- KENTUCKY, Greenup County, Greenup, McKee House (Greenup MRA), 1023 Riverside Dr. (01/27/88)
- KENTUCKY, Greenup County, Greenup, Methodist Episcopal Church South (Greenup MRA), Main St. (01/27/88)
- KENTUCKY, Greenup County, Greenup, South Greenup District (Greenup MRA), Roughly bounded by the C & O Railroad, Laurel St., Seaton Ave., and Washington St. (01/27/88)
- KENTUCKY, Greenup County, Greenup, Warnock House (Greenup MRA), 404 Harrison (01/27/88)
- KENTUCKY, Greenup County, Greenup, West Main Street District (Greenup MRA), W. Main St. (01/27/88)
- KENTUCKY, Greenup County, Greenup, Worthington, Col., House (Greenup MRA), US 23 at Academy Rd. (01/27/88)
- LOUISIANA, Beauregard Parish, Dry Creek, Dry Creek High School Building, LA 113 (01/28/88)
- MASSACHUSETTS, Franklin County, Shelburne and Buckland, Shelburne Falls Historic District, Bridge and State Sts. (01/28/88)
- MASSACHUSETTS, Worcester County, East Douglas, Jenckes, E. N., Store, Main St. (01/28/88) MASSACHUSETTS, Worcester County, Winchendon, Murdock School, Murdock Ave. (01/28/88)
- MONTANA, Silver Bow County, Butte, Hawthorne Grade School (Suburban Schools in Butte TR), 3500 White Way (01/25/88)
- MONTANA, Silver Bow County, Butte, Longfellow Grade School (Suburban Schools in Butte TR), 1629 Roosevelt Ave. (01/25/88)
- MONTANA, Silver Bow County, Butte, Madison Grade School (Suburban Schools in Butte TR), 45 E. Greenwood (01/25/88)
- NEW MEXICO, Catron County, Bearwallow Park, Bearwallow Mountain Lookout Cabins and Shed (National Forest Fire Lookouts in the Southwestern Region TR), Bearwallow Lookout Rd., Gila National Forest (01/28/88)
- NEW MEXICO, Catron County, Black Mountain, Black Mountain Lookout Cabin (National Forest Fire Lookouts in the Southwestern Region TR), Gila National Forest (01/28/88)
- NEW MEXICO, Catron County, El Caso Lake, El Caso Lookout Complex (National Forest Fire Lookouts in the Southwestern Region TR), Gila National Forest (01/28/88)
- NEW MEXICO, Catron County, Mangas vicinity, Mangas Mountain Lookout Complex (National Forest Fire Lookouts in the Southwestern Region TR), Mangas Mountain (01/28/88)
- NEW MEXICO, Catron County, Mogollon Baldy Peak, Mogollon Baldy Lookout Cabin (National Forest Fire Lookouts in the Southwestern Region TR), Gila National Forest (01/28/88)
- NEW MEXICO, Grant County, Reeds Peak, Reeds Peak Lookout Tower (National Forest Fire Lookouts in the Southwestern Region TR), Squeaky Spring, Gila National Forest (01/28/88)
- NEW MEXICO, Lincoln County, Ruidoso, Ruidoso Lookout Tower (National Forest Fire Lookouts in the Southwestern Region TR), Lincoln National Forest (01/27/88)

NEW MEXICO, Lincoln County, Villa Madonna vicinity, Monjeau Lookout (National Forest Fire Lookouts in the Southwestern Region TR), Lincoln National Forest (01/27/88)

NEW MEXICO, Otero County, Clouderoft vicinity, Wofford Lookout Complex (National Forest Fire Lookouts in the Southwestern Region TR), Lincoln National Forest (01/28/88)

NEW MEXICO, Otero County, Long Canyon vicinity, Carrisa Lookout Complex (National Forest Fire Lookouts in the Southwestern Region TR), Lincoln National Forest (01/28/88)

NEW MEXICO, Otero County, Sacramento vicinity, Weed Lookout Tower (National Forest Fire Lookouts in the Southwestern Region TR), Lincoln National Forest (01/28/88)

NEW MEXICO, Otero County, Weed vicinity, Bluewater Lookout Complex (National Forest Fire Lookouts in the Southwestern Region TR), Lincoln National Forest (01/28/88)

NEW MEXICO, Rio Arriba County, Cebolla vicinity, Canjilon Mountain Lookout Cabin (National Forest Fire Lookouts in the Southwestern Region TR), Carson National Forest (01/28/88)

NEW MEXICO, San Miguel County, La Cueva vicinity, Glorieta Baldy Lookout Tower (National Forest Fire Lookouts in the Southwestern Region TR), Santa Fe National Forest (01/27/88)

NEW MEXICO, Sierra County, Hillsboro vicinity, Hillsboro Peak Lookout Tower and Cabin (National

NORTH CAROLINA, Guildford County, High Point, Kirkman, O. Arthur, House and Outbuildings, 501 W. High St. (01/28/88)

Forest Fire Lookouts in the Southwestern Region TR), Gila National Forest (01/28/88)

OHIO, Delaware County, Delaware, Neff, Edward E., House, 123 N. Franklin St. (01/28/88)
OHIO, Franklin County, Canal Winchester, Chaney, O. P., Grain Elevator, West Oak and N. High Sts. (01/28/88)

OHIO, Franklin County, Canal Winchester, Columbus, Hocking Valley and Toledo Railway Depot, 100 N. High St. (01/28/88)

PENNSYLVANIA, Chester County, Kennett Square vicinity, Wickersham, Gideon, Farmstead, 750 Northbrook Rd. (01/30/88)

WISCONSIN, Waukesha County, Oconomowoc, Peck, Clarence, Residence, 430 and 434 N. Lake Rd. (01/28/88)

The following properties were also entered in the National Register but were excluded from a previous notice:

CONNECTICUT, New Haven County, Milford, Milford Point Hotel, Milford Point Rd. (01/22/88)
CONNECTICUT, New London County, Norwich-Preston, Norwich Hospital District, CT 12 (01/22/88)
CONNECTICUT, Tolland County, Coventry, Strong House, 2382 South St. (01/15/88)

MAINE, <u>Cumberland County</u>, South Portland, <u>Spring Point Ledge Light Station</u> (Light Stations of Maine MPS), Spring Point Ledge, Portland Harbor (01/21/88)

MAINE, Hancock County, Bass Harbor vicinity, Bass Harbor Head Light Station (Light Stations of Maine MPS), Bass Harbor Head (01/21/88)

MAINE, Hancock County, Swans Island vicinity, Burnt Coat Harbor Light Station (Light Stations of Maine MPS), Hockamock Head (01/21/88)

MAINE, Hancock County, Winter Harbor vicinity, Egg Rock Light Station (Light Stations of Maine MPS), Egg Rock, in Frenchman Bay (01/21/88)

MAINE, Knox County, Isle Au Haut vicinity, Isle Au Haut Light Station (Light Stations of Maine MPS), Robinson Point (01/21/88)

MAINE, Knox County, North Haven vicinity, Goose Rocks Light Station (Light Stations of Maine MPS), East Entrance, Fox Islands Thorofare (01/21/88)

MAINE, Knox County, Vinalhaven vicinity, Heron Neck Light Station (Light Stations of Maine MPS), Heron Neck, Greens Island (01/21/88)

MAINE, Lincoln County, Boothbay Harbor vicinity, Ram Island Light Station (Light Stations of Maine MPS). Ram Island. Boothbay Harbor (01/21/88)

MAINE, Sagadahoc County, Bath vicinity, Doubling Point Light Station (Light Stations of Maine MPS), W side of Arrowsic Island (01/21/88)

MAINE, Sagadahoc County, Bath vicinity, Kennebec River Light Station (Light Stations of Maine MPS), Fiddler Reach, Arrowsic Island (01/21/88)

MAINE, Sagadahoc County, Georgetown vicinity, Perkins Island Light Station (Light Stations of Maine MPS), Perkins Island (01/21/88)

MAINE, Sagadahoc County, Phippsburg vicinity, Squirrel Point Light Station (Light Stations of Maine MPS), Squirrel Point, Arrowsic Island (01/21/88)

MAINE, Washington County, Calais vicinity, Whitlocks Mill Light Station (Light Stations of Maine MPS), S bank of St. Croix River (01/21/88)

MAINE, York County, Biddeford Pool vicinity, Wood Island Light Station (Light Stations of Maine MPS), E side of Wood Island (01/21/88)

NEW HAMPSHIRE, Cheshire County, Harrisville, Acre (The) (Harrisville MRA), S of lower Harrisville village at S-curve in road to Dublin (01/14/88)

NEW HAMPSHIRE, Cheshire County, Harrisville, Adams Farm (Harrisville MRA), Off MacVeagh Rd. near Fasnacloich (01/14/88)

NEW HAMPSHIRE, Cheshire County, Harrisville, Adams, John, Homestead-Wellscroft, W of Sunset Hill Rd. (01/14/88)

NEW HAMPSHIRE, Cheshire County, Harrisville, Aldworth Manor (Harrisville MRA), On hill above IP-14, N side of Chesham-Harrisville Rd. (01/14/88)

NEW HAMPSHIRE, Cheshire County, Harrisville, Bancroft, Timothy, House (Harrisville MRA), N side of access road to Mosquitobush, off Tolman Pond Rd. (01/14/88)

NEW HAMPSHIRE, Cheshire County, Harrisville, Beal, Persia, House (Harrisville MRA), N side of Chesham Rd., W of IP-13 (01/14/88)

NEW HAMPSHIRE, Cheshire County, Harrisville, Beech Hill Summer Home District (Harrisville MRA), Roughly Venable, Appleton and Old Harrisville Rds. (01/14/88)

NEW HAMPSHIRE, Cheshire County, Harrisville, Bemis, Elbridge G., House (Harrisville MRA), Chesham Rd. (01/14/88)

NEW HAMPSHIRE, Cheshire County, Harrisville, Bemis, George, House (Harrisville MRA), Chesham Rd. (01/14/88)

NEW HAMPSHIRE, Cheshire County, Harrisville, Cheever, George, Farm (Harrisville MRA), Intersection of Nelson and Tolman Pond (01/14/88)

NEW HAMPSHIRE, Cheshire County, Harrisville, Clymer House (Harrisville MRA), Off Tolman Pond Rd. at end of entry road (01/14/88)

NEW HAMPSHIRE, Cheshire County, Harrisville, Eaton, Moses, Jr., House (Harrisville MRA), NH 137 at Sargent Camp Rd. (01/14/88)

NEW HAMPSHIRE, Cheshire County, Harrisville, Farwell, Corban C., Homestead (Harrisville MRA), N side of Childs Bog Rd. (01/14/88)

NEW HAMPSHIRE, Cheshire County, Harrisville, Fasnacloich (Harrisville MRA), Four Hill Rd. N of Dublin town line (01/14/88)

NEW HAMPSHIRE, Cheshire County, Harrisville, Gilchrest Homestead (Harrisville MRA), NH 137(01/14/88)

NEW HAMPSHIRE, Cheshire County, Harrisville, Glenchrest (Harrisville MRA), NH 137 (01/14/88)

NEW HAMPSHIRE, Cheshire County, Harrisville, Kendall Cottage (Harrisville MRA), N side of Silver Lake Rd. (01/14/88)

NEW HAMPSHIRE, Cheshire County, Harrisville, Needham House (Harrisville MRA), Meadow Rd. (01/14/88)

NEW HAMPSHIRE, Cheshire County, Harrisville, Point Comfort (Harrisville MRA), S. Skatutakee Rd. (01/14/88)

NEW HAMPSHIRE, Cheshire County, Harrisville, Raubold House (Harrisville MRA), N side of Chesham Rd. W of IP-9A (01/14/88)

NEW HAMPSHIRE, Cheshire County, Harrisville, Silver Lake Farm (Harrisville MRA), Between Silver Lake and Seaver Rds. near intersection with Old Nelson Rd. (01/14/88)

NEW HAMPSHIRE, Cheshire County, Harrisville, Smith-Mason Farm (Harrisville MRA), NW of Meadow and Old Roxbury Rds. intersection (01/14/88)

NEW HAMPSHIRE, Cheshire County, Harrisville, Stationmaster's House (Harrisville MRA), Jaquith Rd. (01/14/88)

NEW HAMPSHIRE, Cheshire County, Harrisville, Townsend, Jabez, House (Harrisville MRA), E. Harrisville and Cherry Hill Rds. (01/14/88)

NEW HAMPSHIRE, Cheshire County, Harrisville, Wildwood Cottage (Harrisville MRA), S of access road to Mosquitobush, off Tolman Pond Rd. (01/14/88)

NEW HAMPSHIRE, Cheshire County, Harrisville, Willard Homestead (Harrisville MRA), Sunset Hill Ave. (01/14/88)

NEW HAMPSHIRE, Rockingham County, Danville, Elm Farm, 599 Main St. (01/22/88)

The following properties were removed from the National Register effective as follows:

SOUTH DAKOTA, Minnehaha County, Sious Falls, Blackstone Court Apartments, 303 W. Twelfth St. SOUTH DAKOTA, Turner County, Hurley, I.O.O.F. Hall, Hurley Lodge No. 75, Center Ave.

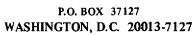
WASHINGTON, King County, Enumclaw, Enumclaw High School, 2222 Porter St. WASHINGTON, Spokane County, Spokane, Hyde Building and Annex, W. 611/2 Riverside Ave.

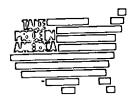
Additional information has been accepted for the properties below effective as follows:

NEW HAMPSHIRE, Chesire County, Harrisville, Harrisville Village District (Harrisville MRA), Roughly Prospect, Grove, Chesire, Main, School, Island, and Water Sts. (01/14/88)



#### NATIONAL PARK SERVICE





FFR 1 2 1988

The Director of the National Park Service is pleased to inform you that the following properties have been entered in the National Register of Historic Places beginning January 31, 1988 and ending February 06, 1988. For further information call (202) 343-9552.

State, County, Vicinity, Property, Address, (Date Listed)

ILLINOIS, Cook County, Chicago, Tri-Taylor Historic District (Boundary Increase), Roughly bounded on the N by Oakley, Harrison and Claremont Sts. and on the SE by Taylor and Oakley Sts. (02/03/88) ILLINOIS, Madison County, Troy, Jarvis, William W., House, 317 E. Center St. (02/03/88)

KENTUCKY, Grayson County, Caneyville vicinity, Walnut Grove School, Walnut Grove Rd. (02/02/88)

MAINE, <u>Hancock County</u>, Sargentville vicinity, <u>Pumpkin Island Light Station (Light Stations of Maine MPS)</u>, Pumpkin Island, Eggemoggin Reach (02/01/88)

MAINE, Hancock County, Winter Harbor vicinity, Winter Harbor Light Station (Light Stations of Maine MPS), Mark Island, Winter Harbor (02/01/88)

MISSOURI, Carter County, Eastwood vicinity, Phillips Bay Mill (23CT235), (02/03/88)

MISSOURI, Carter County, Hunter vicinity, Kelley, Isaac, Site (23CT111 and 23CT1) (02/04/88)

MISSOURI, Shannon County, Alley Spring vicinity, Culpepper—Pummil Site (23SH14/55), (02/03/88)

MISSOURI, Shannon County, Eminence vicinity, Pulltite Site (23SH94), (02/04/88)

MONTANA, <u>Dawson County</u>, Glendive, <u>Bell Street Bridge (Glendive MRA)</u>, W. Bell St. (02/03/88) MONTANA, <u>Dawson County</u>, Glendive, <u>Blackstock Residence (Glendive MRA)</u>, 217 W. Towne (02/03/88)

MONTANA, Dawson County, Glendive, First Methodist Episcopal Church and Parsonage (Glendive MRA), 209 N. Kendrick (02/03/88)

MONTANA, Dawson County, Glendive, Glendive City Water Filtration Plant (Glendive MRA), 420 W. Bell St. (02/03/88)

MONTANA, Dawson County, Glendive, Glendive Heat, Light and Power Company Power Plant (Glendive MRA), Clough St. (02/03/88)

MONTANA, Dawson County, Glendive, McCone Residence (Glendive MRA), 218 W. Towne (02/03/88) MONTANA, Dawson County, Glendive, Merrill Avenue Historic District (Glendive MRA), W side of Merrill Ave. between S. Douglas St. and W. Clement St., E side of Merrill Ave. between W. Towne and W. Clement (02/03/88)

MONTANA, <u>Dawson County</u>, Glendive, <u>Northern Pacific Railroad Settling Tanks (Glendive MRA)</u>, Towne and Clough St. (02/03/88)

MONTANA, Dawson County, Glendive, Sacred Heart Church (Glendive MRA), 316 W. Benham (02/03/88)

MONTANA, Dawson County, Glendive, US Post Office (Glendive MRA), 221 N. Kendrick (02/03/88)

OHIO, Miami County, Elizabeth Township, Sheets, Andrew, House, 6880 LaFevre Rd. (02/01/88)

WEST VIRGINIA, Greenbrier County, Lewisburg, Confederate Cemetery at Lewisburg, Maple St. and US 60, Library Park (02/02/88)

WEST VIRGINIA, Greenbrier County, Lewisburg, South Church Street Historic District, S. Church St. (02/02/88)

WEST VIRGINIA, Hampshire County, Three Churches, Scanlon Farm, Three Churches Run Rd. (02/03/88)

WEST VIRGINIA, Jefferson County, Harpers Ferry vicinity, Strider Farm, WV 27 (02/01/88)

WEST VIRGINIA, Kanawha County, Charleston, Starks, Samuel, House, 413 Shrewsbury St. (02/01/88) WEST VIRGINIA, Kanawha County, St. Albans, Bank of St. Albans Building, 80 Olde Main Plaza

(02/01/88)

WEST VIR GINIA, Monongalia County, Westover, St. Mary's Orthodox Church, W. Park and Holland Aves. (02/03/88)

The following properties were also entered in the National Register but were excluded from a previous notice:

MARYLAND, Charles County, Hughesville vicinity, Truman's Place, Gallant Green Rd. (01/20/88)

MONTANA, Gallatin County, Bozeman, Gallatin County High School (Bozeman MRA), 404 W. Main

MONTANA, Gallatin County, Bozeman, Harris House (Bozeman MRA), 502 W. Mendenhall (01/22/88)

MONTANA, Gallatin County, Bozeman, Hines House (Bozeman MRA), 420 W. College (01/22/88)

MONTANA, Gallatin County, Bozeman, House at 714 North Tracy (Bozeman MRA), 714 N. Tracy (01/22/88)

MONTANA, Gallatin County, Bozeman, House at 818 South Eighth, 818 S. Eighth (01/22/88)

MONTANA, Gallatin County, Bozeman, Johnson House (Bozeman MRA), 506 N. Bozeman (01/22/88)

MONTANA, Gallatin County, Bozeman, Peterson House (Bozeman MRA), 216 N. Wallace (01/22/88)



### NATIONAL PARK SERVICE

P.O. BOX 37127 WASHINGTON, D.C. 20013-7127

FEB 19 1988

The Director of the National Park Service is pleased to inform you that the following properties have been entered in the National Register of Historic Places beginning February 07, 1988 and ending February 13, 1988. For further information call (202) 343-9552.

State, County, Vicinity, Property, Address, (Date Listed)

ALABAMA, Mobile County, Kushla vicinity, Magee, Jacob, House, CR 45 N of Kushla McLeod Rd. (02/12/88)

ALABAMA, Mobile County, Mobile, Azalea Court Apartments, 1820 Old Government St. (02/11/88) ALABAMA, Mobile County, Mon Louis Island vicinity, Austin, Hiram B., House, AL 163 at 12 mi. marker (02/11/88)

ARIZONA, Graham County, Safford, Arizona Bank and Trust (Safford MRA), 429 Main (02/09/88) ARIZONA, Graham County, Safford, Bingham, Richard, House (Safford MRA), 1208 Ninth Ave.

(02/09/88)

ARIZONA, Graham County, Safford, Brooks, Paul, House (Safford MRA), 1033 Fifth Ave. (02/09/88)

ARIZONA, Graham County, Safford, Buena Vista Hotel (Safford MRA), 322 Main (02/09/88)

ARIZONA, Graham County, Safford, Cross, T. D., House (Safford MRA), 918 First Ave. (02/09/88)

ARIZONA, Graham County, Safford, Davis, William Charles, House (Safford MRA), 301 Eleventh St.

(02/09/88)

ARIZONA, Graham County, Safford, Horowitz, Joe, House (Safford MRA), 118 Main (02/09/88)

ARIZONA, Graham County, Safford, House at 611 Third Avenue (Safford MRA), 611 Third Ave.

(02/09/88)

ARIZONA, Graham County, Safford, O'Brien, Mathew, House (Safford MRA), 615 First Ave. (02/09/88)

ARIZONA, Graham County, Safford, Olney, George A., House (Safford MRA), 1104 Central (02/09/88) ARIZONA, Graham County, Safford, Packer, Alonzo Hamilton, House (Safford MRA), 1203 Central

(02/09/88)

ARIZONA, Graham County, Safford, Ridgeway, David, House (Safford MRA), 928 Central (02/09/88)

ARIZONA, Graham County, Safford, Safford High School (Safford MRA), 520 Eleventh St. (02/09/88)

ARIZONA, Graham County, Safford, Southern Pacific Railroad Depot (Safford MRA), 808 Central

(02/09/88)

ARIZONA, Graham County, Safford, Talley, Hugh, House (Safford MRA), 1114 Third Ave. (02/09/88)

ARIZONA, Graham County, Safford, Talley, William, House (Safford MRA), 219 Eleventh St. (02/09/88) ARIZONA, Graham County, Safford, Welker, James R., House (Safford MRA), 1127 Central (02/09/88)

ARIZONA, Graham County, Safford, Wickersham, David, House (Safford MRA), 1101 Fifth Ave.

(02/09/88)

ARIZONA, Graham County, Safford, Williams, Dan, House (Safford MRA), 603 Relation (02/09/88)

ARIZONA, Graham County, Safford, Wilson, J. Mark, House (Safford MRA), 712 Relation (02/09/88)

ARIZONA, Yavapai County, Prescott, Santa Fe, Prescott and Phoenix Railroad Depot, Cortez St. (02/08/88)

COLORADO, <u>Denver County</u>, Denver, <u>Hendrie and Bolthoff Warehouse Building</u>, 1743 Wazee (02/09/88)

LOUISIANA, DeSoto Parish, Grand Cane, Bank of Grand Cane, US 171 (02/11/88)

LOUISIANA, DeSoto Parish, Mansfield vicinity, Guy House, Off LA 513, 5 mi. S of Mansfield (02/11/88) LOUISIANA, East Baton Rouge Parish, Zachary vicinity, Fairhaven Plantation House, 18630 Samuel Rd. (02/11/88)

LOUISIANA, Natchitoches County, Robeline, Robeline Methodist Church, Texas St., LA 6 (02/11/88) LOUISIANA, Vermilion Parish, Abbeville, St. Mary Magdalen Church, Rectory, and Cemetery, Pere Megret and Main St. (02/11/88)

LOUISIANA, Webster Parish, Minden, Bank of Minden, 605 Main St. (02/11/88)

MASSACHUSETTS, Berkshire County, Adams, Hoosac Street School, 20 Hoosac St. (02/10/88) MASSACHUSETTS, Essex County, Danvers, Fox Hill School, 81 Water St. (02/10/88)

MASSACHUSETTS, Franklin County, Charlemont, Charlemont Village Historic District, MA 2 (Main St.) between South St. & Harmont St. (02/10/88)

MASSACHUSETTS, Middlesex County, Cambridge, Gale, George, House (Cambridge MRA), 14--16 Clinton St. (02/10/88)

MASSACHUSETTS, Suffolk County, Boston, District 13 Police Station, 28 Seaverns Ave. (02/10/88)

MICHIGAN, Wayne County, Highland Park, Highland Heights--Stevens' Subdivision Historic District, Bounded by Woodward Ave., the alley S of E. Buena Vista Ave., Oakland Ave., and the alley S of Massachusetts Ave. (02/08/88)

MICHIGAN, Manistee County, Onekama, Manistee County Courthouse Fountain, Onekama Village Park (02/08/88)

MICHIGAN, Wayne County, Highland Park, Highland Heights-Stevens' Subdivision Historic District, Bounded by Woodward Ave., the alley S of E. Buena Vista Ave., Oakland Ave., and the alley S of Massachusetts Ave. (02/08/88)

MICHIGAN, Wayne County, Highland Park, Medbury's--Grove Lawn Subdivisions Historic District, Roughly bounded by Hamilton Ave., the alley S of Louise Ave., Woodward Ave., and the alley S of Puritan Ave. (02/08/88)

NEW JERSEY, Monmouth County, Wrightsville vicinity, Merino Hill House and Farm, Allentown-Clarksburg Rd., CR 524 (02/11/88)

NEW YORK, Franklin County, Saranac Lake, Berkeley Square Historic District, 30--84 Main St., 2--29 Broadway (02/11/88)

NEW YORK, Livingston County, Sonyea vicinity, Black and White Farm Barn, 7420 Dansville--Mt. Morris Rd., NY 36 (02/08/88)

NEW YORK, <u>Suffolk County</u>, Montauk, <u>Montauk Tennis Auditorium</u>, Flamingon Ave. and Edjemere St. (02/08/88)

NEW YORK, Yates County, Dresden, Ingersoll, Robert, Birthplace, Main St. (02/11/88)

NORTH CAROLINA, Craven County, New Bern, Riverside Historic District, Roughly bounded by N. Craven St., North Ave., E St., and Guion St. (02/09/88)

NORTH CAROLINA, <u>Duplin County</u>, Magnolia vicinity, <u>Dickson</u>, Robert, Farm, E. side of SR 1917 (02/08/88)

NORTH CAROLINA, Wayne County, Mount Olive, Southerland-Burnette House, 201 N. Chestnut St. (02/08/88)

- OHIO, Cuyahoga County, Cleveland, Glidden, Francis K., House, 1901 Ford Dr. (02/08/88)
- OHIO, Cuyahoga County, Cleveland, Weizer Building, 8935 Buckeye Rd. (02/08/88)

<del>\_</del>

- OHIO, Delaware County, Ostrander vicinity, Felkener—Anderson House, 9716 Fontanelle Rd. (02/11/88)
- OHIO, Franklin County, Canal Winchester, West Mound Street Historic District, 10-54 W. Mound St., 28 Elm St. (02/11/88)
- OHIO, Greene County, Cedarville, Harper Mausoleum and Harper, George W., Memorial Entrance, North Cemetary, OH 72 (02/11/88)
- OHIO, Muskingum County, Zanesville, US Post Office and Federal Building-Zanesville, 65 S. Fifth St. (02/11/88)
- OREGON, Multnomah County, Portland, Jones, Dr. Noble Wiley, House, 2187 SW Market St. Dr. (02/11/88)
- OREGON, Multnomah County, Portland, Otis Elevator Company Building, 230 NW Tenth Ave. (02/11/88)
- OREGON, Yamhill County, Carlton, Carlton State and Savings Bank, 109 W. Main St. (02/11/88)
- PUERTO RICO, <u>Humacao County</u>, Fajardo, <u>US Custom House (United States Custom Houses in Puerto Rico MPS), Calle Union (02/10/88)</u>
- PUERTO RICO, Mayaquez County, Mayaguez, US Custom House (United States Custom Houses in Puerto Rico MPS), Ava. Gonzalez Clemente, esq. McKinley (02/10/88)
- PUERTO RICO, Ponce County, Ponce, US Custom House (United States Custom Houses in Puerto Rico MPS), Calle Bonaire at Calle Aduana Playa de Ponce (02/10/88)
- PUERTO RICO, San Juan County, San Juan, US Custom House (United States Custom Houses in Puerto Rico MPS), Calle Puntilla, 1, (02/10/88)
- SOUTH CAROLINA, <u>Darlington County</u>, <u>Darlington</u>, <u>Cashua Street—Spring Street Historic District</u> (City of Darlington MRA), Cashua St. between Columbian St. and Warley St., and Spring St. between Cashua St. and N. Ervin St. (02/10/88)
- SOUTH CAROLINA, Darlington County, Darlington, Dargan, Julius A., House (City of Darlington MRA), 488 Pearl St. (02/10/88)
- SOUTH CAROLINA, Darlington County, Darlington, Darlington Industrial Historic District (City of Darlington MRA), Roughly bounded by Sixth St., Ave. B, Dargan St., and Siskron St. (02/10/88)
  SOUTH CAROLINA, Darlington County, Darlington, Deas, Edmund H., House (City of Darlington MRA), 229 Ave. E (02/10/88)
- SOUTH CAROLINA, Darlington County, Darlington, Hudson, Nelson, House (City of Darlington MRA), 521 Pearl St. (02/10/88)
- SOUTH CAROLINA, <u>Darlington County</u>, Darlington, <u>Manne Building (City of Darlington MRA)</u>, 129 Pearl St. (02/10/88)
- SOUTH CAROLINA, <u>Darlington County</u>, Darlington, <u>McCall</u>, <u>Clarence</u>, <u>House</u> (City of Darlington <u>MRA</u>), 870 Cashua St. (02/10/88)
- SOUTH CAROLINA, Darlington County, Darlington, McCullough, Charles S., House (City of Darlington MRA), 480 Pearl St. (02/10/88)
- SOUTH CAROLINA, Darlington County, Darlington, South Carolina Western Railway Station (City of Darlington MRA), 129 Russell St. (02/10/88)
- SOUTH CAROLINA, Darlington County, Darlington, West Broad Street Historic District (City of Darlington MRA), W. Broad St. between Dargan St. and Player St. (02/10/88)
- SOUTH CAROLINA, Darlington County, Darlington, Wilds-Edwards House (City of Darlington MRA), 120 Edwards Ave. (02/10/88)
- SOUTH CAROLINA, <u>Darlington County</u>, Darlington, <u>Williamson</u>, <u>Mrs. B. F., House (City of Darlington MRA)</u>, 141 Oak St. (02/10/88)

SOUTH DAKOTA, Bon Homme County, Tabor, Old St. Wenceslaus Catholic Parish House, 227 Yankton St. (02/08/88)

SOUTH DAKOTA, Codington County, Kranzburg vicinity, Ries, Nicholas T., Farmstead, Off Codington County Hwy. 3 (02/11/88)

SOUTH DAKOTA, Custer County, Buffalo Gap vicinity, Buffalo Gap Cheyenne River Bridge, CR 656 (02/08/88)

SOUTH DAKOTA, Day County, Lily vicinity, Barber, Charles A., Farmstead, 1/4 mi. W of Lily (02/08/88)

SOUTH DAKOTA, Douglas County, Delmont, Lenehan, Thomas, House, Main St. (02/08/88)

SOUTH DAKOTA, Jones County, Murdo vicinity, Immanuel Lutheran Church, 14 mi. N of I-90 (02/08/88)

SOUTH DAKOTA, Yankton County, Yankton, Pennington, Governor John L., House, 410 E. Third St. (02/08/88)

WISCONSIN, Columbia County, Fall River vicinity, Nashold 20-sided Barn, Trunk Z, 0.4 mi. E of WI 146 (02/11/88)

WISCONSIN, Milwaukee County, Milwaukee, Burnham, J. L., Block, 907--911 W. National Ave. (02/11/88)

WISCONSIN, Milwaukee County, Milwaukee, New Coeln House, 5905 S. Howell Ave. (02/11/88) WISCONSIN, Milwaukee County, Milwaukee, South Branch Library, 931 W. Madison St. (02/11/88)

The following property was also entered in the National Register but was excluded from a previous notice:

MISSOURI, Shannon County, Round Spring vicinity, Old Eminence Site (23SH104), (02/04/88)

The following properties were removed from the National Register effective as follows:

KENTUCKY, Boyd County, Ashland, Poage, Edward, House (Ashland MRA), 1016 Winchester Ave. (02/03/88)

KENTUCKY, <u>Boyd County</u>, Ashland, <u>Valdenar--Wheeler House</u> (Ashland MRA), 2417 Winchester Ave. (02/03/88)

KENTUCKY, Floyd County, Prestonsburg, Burns, John M., House (Garfield Headquarters), Second Ave. (02/03/88)

KENTUCKY, Henderson County, Henderson, Douglass High School, 300 S. Alvasia St. (02/03/88)

KENTUCKY, Hopkins County, Dawson Springs, Hamby Well Building, 120 S. Main St. (02/03/88)

KENTUCKY, Kenton County, Covington, Champion Ice Manufacturing and Cold Storage Company, 40 E. Second St. (02/03/88)

NORTH CAROLINA, Mecklenburg County, Charlotte, Trotter, Thomas, Building, 108 S. Tryon St. (02/01/88)

National Historic Landmarks designations:

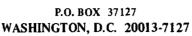
OREGON, Bonneville, <u>Bonneville Dam Historic District</u> (06/30/87)
PENNSYLVANIA, Oakmont and Plum Boroughs, <u>Oakmont Country Club</u> (06/30/87)

....

INT 1044-88



### NATIONAL PARK SERVICE





FEB 2 6 1988

The Director of the National Park Service is pleased to inform you that the following properties have been entered in the National Register of Historic Places beginning February 14, 1988 and ending February 20, 1988. For further information call (202) 343-9552.

State, County, Vicinity, Property, Address, (Date Listed)

CALIFORNIA, San Francisco County, San Francisco, US Mint, 155 Hermann St. (02/18/88)

COLORADO, Larimer County, Loveland, Rialto Theater, 228-230 E. Fourth Ave. (02/17/88)

CONNECTICUT, New London County, New London, Downtown New London Historic District (Boundary Increase), Along Huntington, Washington and Jay Sts.; SW corner of Meridian and Gov. Winthrop Blvd.; along Bank and Sparyard Sts. (02/18/88)

INDIANA, Laporte County, Michigan City, Michigan City East Pierhead Light Tower and Elevated Walk, E side of entrance to Michigan City Harbor (02/17/88)

KENTUCKY, Hardin County, Fort Knox, US Bullion Depository, Fort Knox, Kentucky, Gold Vault Rd. and Bullion Blvd. (02/18/88)

KENTUCKY, Kenton County, Lakeside Park, Dixie Highway Historic District, 2696, 2698, 2700, 2708, 2712 Dixie Hwy. (02/19/88)

MINNESOTA, St. Louis County, Archaeological Site 21SL82 (02/17/88)

NEW YORK, Orange County, West Point vicinity, US Bullion Depository, West Point, New York, US Military Academy (02/18/88)

OHIO, Franklin County, Columbus, Berry Brothers Bolt Works, 350 E. First Ave. (02/19/88)

TEXAS, Harris County, Houston, San Felipe Courts Historic District, 1 Allen Pkwy. Village (02/16/88)

The following property was also entered in the National Register but was excluded from a previous notice:

MICHIGAN, Calhoun County, Albion, Robertson, Eugene P., House, 412 S. Clinton St. (02/08/88)

The following property was removed from the National Register effective as follows:

FLORIDA, Escambia County, Pensacola, Buccaneer (Schooner), W side of dock adjoining S. Palafox St. (02/17/88)

١

The name of the <u>Douglass</u>, <u>Frederick</u>, <u>Memorial Home</u>, has been changed. The new name should read: DISTRICT OF COLUMBIA, Washington, <u>Douglass</u>, <u>Frederick</u>, <u>National Historic Site</u>, 1411 W St., SE



# PRIDE IN AMERICA

#### NATIONAL PARK SERVICE

P.O. BOX 37127 WASHINGTON, D.C. 20013-7127

MAR 4 1988

The Director of the National Park Service is pleased to inform you that the following properties have been entered in the National Register of Historic Places beginning February 21, 1988 and ending February 27, 1988. For further information call (202) 343-9552.

STATE, County, Vicinity, Property, Address, (Listed)

FLORIDA, Putnam County, Palatka, Old A.C.L. Union Depot, 200 N. Twelfth St. (02/25/88)

KENTUCKY, Campbell County, Bellevue, Fairfield Avenue Historic District (Bellevue MRA), Fairfield Ave. between Lafayette Ave. and O'Fallon (02/24/88)

KENTUCKY, Campbell County, Bellevue, Foote-Fister Mansion (Bellevue MRA), 801 Lincoln Rd. (02/24/88)

KENTUCKY, Campbell County, Bellevue, Taylor's Daughters Historic District (Bellevue MRA), Roughly bounded by O'Fallon Ave., Locust St., Retreat St., Clark St., Chen Ave., and Fairfield Ave. (02/24/88)

MASSACHUSETTS, <u>Hampden County</u>, Chester, <u>Chester Center Historic District</u>, Skyline Trail at intersection of Bromley and Lyman Rds. (02/25/88)

MASSACHUSETTS, Middlesex County, Shirley, Parker, James, House, R.R. 1, Box 30 Center Rd. (02/25/88)

MASSACHUSETTS, Norfolk County, Needham, Whitney, Israel, House, 963 Central Ave. (02/25/88)

MISSISSIPPI, Monroe County, Aberdeen, Aberdeen City Hall (Aberdeen MRA), 125 W. Commerce St. (02/22/88)

MISSISSIPPI, Monroe County, Aberdeen, Adams—French House (Aberdeen MRA), N. Meridian and Marshall Sts. (02/22/88)

MISSISSIPPI, Monroe County, Aberdeen, Building at 133 East Commerce Street (Aberdeen MRA; Commercial Buildings of Aberdeen TR), 133 E. Commerce St. (02/22/88)

MISSISSIPPI, Monroe County, Aberdeen, Buildings at 110-122 East Commerce Street (Aberdeen MRA; Commercial Buildings of Aberdeen TR), 110-122 E. Commerce St. (02/22/88)

MISSISSIPPI, Monroe County, Aberdeen, Buildings at the Northwest Corner of Commerce and Meridian Streets (Aberdeen MRA; Commercial Buildings of Aberdeen TR), 100-104 W. Commerce St. and 107 N. Meridian St. (02/22/88)

MISSISSIPPI, Monroe County, Aberdeen, Day, C. C., House (Aberdeen MRA), 517 S. Meridian St. (02/22/88)

MISSISSIPPI, Monroe County, Aberdeen, Dunklin, William A., House (Aberdeen MRA), 301 High St. (02/22/88)

MISSISSIPPI, Monroe County, Aberdeen, Holliday, John, House (Aberdeen MRA), 609 S. Meridian St. (02/22/88)

MISSISSIPPI, Monroe County, Aberdeen, Johnson-Butler House (Aberdeen MRA), 210 High St. (02/22/88)

MISSISSIPPI, Monroe County, Aberdeen, Old Homestead (Aberdeen MRA), 503 W. Commerce (02/22/88)

NORTH CAROLINA, Chatham County, Gulf vicinity, Jordan, Marion Jasper, Farm (Chatham County MRA), R. Jordan Rd./SR 2145 (02/25/88)

NORTH CAROLINA, <u>Davidson County</u>, Yadkin College, <u>Yadkin College Historic District</u>, N and S sides of SR 1194 W of SR 1436 (02/25/88)

NORTH CAROLINA, Forsyth County, Kernersville, First Baptist Church (Kernersville MPS), 126 N. Main St. (02/25/88)

NORTH CAROLINA, Forsyth County, Kernersville, Harmon-Reid Mill (Kernersville MPS), 208 Bodenhamer St. (02/25/88)

NORTH CAROLINA, Forsyth County, Kernersville, Kernersville Depot (Kernersville MPS), 121 Railroad St. (02/25/88)

NORTH CAROLINA, Forsyth County, Kernersville, North Cherry Street Historic District (Kernersville MPS), 100 blk. N. Cherry St. (02/25/88)

NORTH CAROLINA, Forsyth County, Kernersville, Roberts—Justice House (Kernersville MPS), 133 N. Main St. (02/25/88)

NORTH CAROLINA, Forsyth County, Kernersville, South Main Street Historic District (Kernersville MPS), 100-600 blks. of S. Main St. (02/25/88)

NORTH CAROLINA, Forsyth County, Kernersville, Stuart Motor Company (Kernersville MPS), 109-111 E. Mountain St. (02/25/88)

OHIO, Hamilton County, Cincinnati, East Fourth Street Historic District, 123, 127 and 135-137 E. Fourth St. (02/22/88)

OREGON, Multnomah County, Portland, Campbell Hotel, 530 NW Twenty-third Ave. (02/22/88) OREGON, Polk County, Independence, Cooper, James S., and Jennie M., House, 487 S. Third St. (02/22/88)

WASHINGTON, Snohomish County, Darrington, Green Mountain Lookout (USDA Forest Service Fire Lookouts on Mt. Baker—Snoqualmie National Forest TR), Darrington Ranger District (02/22/88)

WISCONSIN, Dane County, Madison, Wakeley-Giles Commercial Building, 117-119 E. Mifflin St. (02/23/88)

WISCONSIN, Milwaukee County, Milwaukee, Pythian Castle Lodge, 1925 W. National Ave. (02/25/88)

The following properties were also entered in the National Register but were excluded from a previous notice:

NEW MEXICO, McKinley County, Gallup, Cotton, C. N., Warehouse (Downtown Gallup MRA), 101 N. Third St. (01/14/88)

NEW MEXICO, McKinley County, Gallup, Drake Hotel (Downtown Gallup MRA), 216 E. Sixty-six Ave. (01/14/88)

NEW MEXICO, McKinley County, Gallup, El Rancho Hotel (Downtown Gallup MRA), 1000 E. Sixty-six Ave. (01/14/88)

NEW MEXICO, McKinley County, Gallup, Rex Hotel (Downtown Gallup MRA), 300 W. Sixty-six Ave. (01/14/88)

NEW MEXICO, McKinley County, Gallup, White Cafe (Downtown Gallup MRA), 100 W. Sixty-six Ave. (01/14/88)

NORTH CAROLINA, Forsyth County, Kernersville, McKaughan, Isaac Harrison, House (Kernersville MPS), 506 Salisbury St. (02/11/88)

Additional Information has been accepted for the following listed property:

PENNSYLVANIA, Fayette County, Mt. Braddock vicinity, Meason, Isaac, House, US 119, (02/22/88)



# PRODE IN AMERICA

#### NATIONAL PARK SERVICE

P.O. BOX 37127 WASHINGTON, D.C. 20013-7127

MAR | 1 1988

The Director of the National Park Service is pleased to inform you that the following properties have been entered in the National Register of Historic Places beginning February 28, 1988 and ending March 05, 1988. For further information call (202) 343-9552.

STATE, County, Vicinity, Property, Address, (Listed)

ALABAMA, Montgomery County, Montgomery vicinity, Building 800—Austin Hall, Second St., Maxwell AFB (03/02/88)

ALABAMA, Montgomery County, Montgomery vicinity, Building 836-Community College of the Air Force Building, Maxwell Blvd., Maxwell AFB (03/02/88)

ALABAMA, Montgomery County, Montgomery vicinity, Maxwell Air Force Base Senior Officer's Quarters Historic District, West Dr., N. Juniper and S. Juniper Sts., Inner Circle, Center Dr., Sequoia, & East Dr., Maxwell AFB (03/02/88)

CALIFORNIA, Sacramento County, Elk Grove, Elk Grove Historic District, 8986—9097 Elk Grove Blvd. also School, Gage and Grove Sts. (03/01/88)

GEORGIA, Stewart County, Richland, Miller, Dr. Thomas B., House, 97 Nicholson St. (03/02/88)

IDAHO, Idaho County, Riggins vicinity, Bemis, Polly, House, Accessible on Salmon River via boat (03/04/88)

LOUISIANA, Bienville Parish, Arcadia, Vicksburg, Shreveport, and Pacific Railroad Depot, LA 151 (02/29/88)

MICHIGAN, Kent County, Rood Building (03/04/88)

OREGON, Deschutes County, Bend, New Taggart Hotel, 215 NW Greenwood Ave. (02/29/88)
OREGON, Multnomah County, Portland, Druhot, Alice, House, 1903 SW Cable St. (02/29/88)
OREGON, Multnomah County, Portland, Landenberger, C.A., House, 1805 NW Glisan St. (02/29/88)
OREGON, Yamhill County, Dayton vicinity, Bertram, Henry, Sr., House, 6160 SE Webfoot Rd.

(02/29/88)

SOUTH CAROLINA, Oconee County, Mountain Rest vicinity, Russell House, NW of Mountain Rest on SC 28 (02/29/88)

Addtional Information has been accepted for the following listed properties:

LOUISIANA, East Feliciana Parish, Port Hudson, Port Hudson Battlefield, (03/03/88)

MINNESOTA, Douglas County, Alexandria, Nelson, Knute, House, 1219 S. Nokomis St. (03/01/88)

The following property has been removed from the National Register of Historic Places effective as follows:

SOUTH DAKOTA, Brookings County, Bushnell, Farmers Store, Main St. (02/23/88)

The following property was erroneously listed in the wrong town and should read as follows:

MASSACHUSETTS, Worcester County, Douglas, Jenckes, E. N., Store, Main St. (01/28/88)



# PROF IN AMERICA

#### NATIONAL PARK SERVICE

P.O. BOX 37127 WASHINGTON, D.C. 20013-7127

MAR | 8 1988

The Director of the National Park Service is pleased to inform you that the following properties have been entered in the National Register of Historic Places beginning March 06, 1988 and ending March 12, 1988. For further information call (202) 343-9552.

STATE, County, Vicinity, Property, Address, (Date Listed)

COLORADO, Phillips County, Holyoke, Heginbothan, W. E., House, 539 S. Baxter (03/08/88)

FLORIDA, Palm Beach County, Delray Beach, Delray Beach Schools, Blk. 68 (03/10/88)

KANSAS, Doniphan County, Troy, Eclipse School, Off US 36 NE of Troy(03/07/88) KANSAS, Douglas County, Lawrence, Priestly House, 1505 Kentucky St. (03/10/88)

KENTUCKY, Campbell County, Newport, Campbell County Courthouse at Newport, Fourth and York Sts. (03/08/88)

KENTUCKY, Henderson County, Henderson, Audubon, John James, State Park, US 41 (03/10/88) KENTUCKY, Webster County, Sebree, McMullin-Warren House, 301 W. Main St. (03/08/88)

MASSACHUSETTS, Berkshire County, Stockbridge, Shadow Brook Farm Historic District, Lenox West Rd./MA 183 near Bucks Ln. (03/10/88)

MINNESOTA, Beltrami County, Bemidji, Bunyan, Paul and Babe the Blue Ox, Third St. and Bemidji Ave. (03/10/88)

MINNESOTA, Hennepin County, Minneapolis, New Century Mill (Boundary Increase and Decrease), Oak & Fifth Sts. (03/07/88)

MINNESOTA, Hubbard County, Park Rapids vicinity, Hubbard Lodge No. 130, Off CH 6 (03/10/88)

NEW HAMPSHIRE, Hillsborough County, Hancock, Hancock Village Historic District, Main St. roughly between Norway Pond La. and Old Dublin Rd., and Bennington and Norway Hill Rds. (03/08/88)

NEW HAMPSHIRE, Hillsborough County, Manchester, Hubbard, Thomas Russell, House, 220 Myrtle St. (03/08/88)

NEW YORK, Otsego County, Richfield Springs, Sunnyside, 72 E. Main St. (03/10/88)

OHIO, Fayette County, Washington Court House, Rawlings-Brownell House, 318 Rawlings St. (03/10/88)

OHIO, Lake County, Mentor Moore, Edward W. and Louise C., Estate, 7960 Garfield Rd. (03/10/88)

OHIO, Montgomery County, Dayton, Westbrock Funeral Home, 1712 Wayne Ave. (03/10/88)

OHIO, Scioto County, Portsmouth, Kinney, Eli, House (Boneyfiddle MRA), 317 Court St. (03/10/88)

OHIO, Scioto County, Portsmouth, Meyer House (Boneyfiddle MRA), 309 Washington St. (03/10/88)

OHIO, Scioto County, Portsmouth, Sixth Street Historic District (Boneyfiddle MRA), 533, 534, 537, 538, 541, 542, 543, 547, & 548 Sixth St., W of Court St. (03/10/88)

- OREGON, Hood River County, Hood River, Roe—Parker House, 416 State St. (03/09/88)
  OREGON, Multnomah County, Portland, Envoy Apartment Building, 2336 SW Osage (03/09/88)
  OREGON, Umatilla County, Athena, Watts, M. L., House, Fourth at Jefferson St. (03/09/88)
- TENNESSEE, Knox County, Knoxville, General Building, 625 Market St. (03/08/88)
  TENNESSEE, Lawrence County, Fall River vicinity, Mount Zion Methodist Episcopal Church South, Mount Zion Rd. (03/10/88)
- TENNESSEE, Montgomery County, Clarksville, Smith, Christopher H., House, Spring and McClure Sts. (03/08/88)
- TENNESSEE, Wayne County, Clifton, First Presbyterian Church of Clifton, Main St. (03/08/88)

The following properties were also entered in the National Register but were excluded from a previous notice:

CONNECTICUT, New London County, New London, Coit Street Historic District, Roughly bounded by Coit St., Washington, Tilley St., Bank St., and Reed St. (02/19/88)

- NEW YORK, Essex County, Willsboro Point vicinity, Edgewater Farm, 470 Point Rd. (02/17/88)
  NEW YORK, Madison County, Cazenovia, Annas Farmhouse (Cazenovia Town MRA), 4812 Ridge Rd. (02/18/88)
- NEW YORK, Madison County, Cazenovia, Brick House (Cazenovia Town MRA), 3318 Rippleton Rd. (02/18/88)
- NEW YORK, Nassau County, Glen Cove, Sea Cliff Railroad Station (Sea Cliff Summer Resort TR), Sea Cliff Ave. (02/18/88)
- NEW YORK, Nassau County, Sea Cliff, Central Hall (Sea Cliff Summer Resort TR), 93 Central Ave. (02/18/88)
- NEW YORK, Nassau County, Sea Cliff, Crowell House (Sea Cliff Summer Resort TR), 375 Littleworth La. (02/18/88)
- NEW YORK, Nassau County, Sea Cliff, House at 103 Roslyn Avenue (Sea Cliff Summer Resort TR), 103 Roslyn Ave. (02/18/88)
- NEW YORK, Nassau County, Sea Cliff, House at 112 Sea Cliff Avenue (Sea Cliff Summer Resort TR), 112 Sea Cliff Ave. (02/18/88)
- NEW YORK, Nassau County, Sea Cliff, House at 115 Central Avenue (Sea Cliff Summer Resort TR), 115 Central Ave. (02/18/88)
- NEW YORK, Nassau County, Sea Cliff, House at 137 Prospect Avenue (Sea Cliff Summer Resort TR), 137 Prospect Ave. (02/18/88)
- NEW YORK, Nassau County, Sea Cliff, House at 173 Sixteenth Avenue (Sea Cliff Summer Resort TR), 173 Sixteenth Ave. (02/18/88)
- NEW YORK, Nassau County, Sea Cliff, House at 176 Prospect Avenue (Sea Cliff Summer Resort TR), 176 Prospect Ave. (02/18/88)
- NEW YORK, Nassau County, Sea Cliff, House at 18 Seventeenth Avenue (Sea Cliff Summer Resort TR), 18 Seventeenth Ave. (02/18/88)
- NEW YORK, Nassau County, Sea Cliff, House at 19 Locust Place (Sea Cliff Summer Resort TR), 19 Locust Pl. (02/18/88)
- NEW YORK, Nassau County, Sea Cliff, House at 195 Prospect Avenue (Sea Cliff Summer Resort TR), 195 Prospect Ave. (02/18/88)
- NEW YORK, Nassau County, Sea Cliff, House at 199 Prospect Avenue (Sea Cliff Summer Resort TR), 199 Prospect Ave. (02/18/88)
- NEW YORK, Nassau County, Sea Cliff, House at 207 Carpenter Avenue (Sea Cliff Summer Resort TR), 207 Carpenter Ave. (02/18/88)

NEW YORK, Nassau County, Sea Cliff, House at 240 Sea Cliff Avenue (Sea Cliff Summer Resort TR), 240 Sea Cliff Ave. (02/18/88)

NEW YORK, Nassau County, Sea Cliff, House at 285 Glen Avenue (Sea Cliff Summer Resort TR), 285 Glen Ave. (02/18/88)

NEW YORK, Nassau County, Sea Cliff, House at 285 Sea Cliff Avenue (Sea Cliff Summer Resort TR), 285 Sea Cliff Ave. (02/18/88)

NEW YORK, Nassau County, Sea Cliff, House at 290 Eighth Avenue (Sea Cliff Summer Resort TR), 290 Eighth Ave. (02/18/88)

NEW YORK, Nassau County, Sea Cliff, House at 332 Franklin Avenue (Sea Cliff Summer Resort TR), 332 Franklin Ave. (02/18/88)

NEW YORK, Nassau County, Sea Cliff, House at 362 Sea Cliff Avenue (Sea Cliff Summer Resort TR), 362 Sea Cliff Ave. (02/18/88)

NEW YORK, Nassau County, Sea Cliff, House at 378 Glen Avenue (Sea Cliff Summer Resort TR), 378 Glen Ave. (02/18/88)

NEW YORK, <u>Nassau County</u>, Sea Cliff, <u>House at 52 Eighteenth Avenue (Sea Cliff Summer Resort TR)</u>, 52 Eighteenth Ave. (02/18/88)

NEW YORK, Nassau County, Sea Cliff, House at 58 Eighteenth Avenue (Sea Cliff Summer Resort TR), 58 Eighteenth Ave. (02/18/88)

NEW YORK, Nassau County, Sea Cliff, House at 65 Twentieth Avenue (Sea Cliff Summer Resort TR), 65 Twentieth Ave. (02/18/88)

NEW YORK, Nassau County, Sea Cliff, House at 9 Locust Place (Sea Cliff Summer Resort TR), 9 Locust Pl. (02/18/88)

NEW YORK, Nassau County, Sea Cliff, St. Lukes Protestant Episcopal Church (Sea Cliff Summer Resort TR), 253 Glen St. (02/18/88)

NEW YORK, Ulster County, New Paltz vicinity, DuBois, Josiah, Farm, Libertyville Rd. (02/17/88)

Additional Information has been accepted for the following listed properties:

MAINE, Kennebec County, Readfield vicinity, Lee, Jesse, Church, ME 17 and Plains Rd. (02/18/88) MAINE, Waldo County, Islesboro, Drexel Estate, The Bluff (02/18/88)

Confirmation has been approved for the following listed property:

NEW MEXICO, Catron County, Gila Cliff Dwellings National Monument (08/07/87)



### NATIONAL PARK SERVICE

P.O. BOX 37127 WASHINGTON, D.C. 20013-7127



MAR 25 1988

The Director of the National Park Service is pleased to inform you that the following properties have been entered in the National Register of Historic Places beginning March 13, 1988 and ending March 19, 1988. For further information call (202) 343-9552.

STATE, County, Vicinity, Property, Address, (Date Listed)

ALABAMA, Calhoun County, Jacksonville, Woods, Alexander, House, 517 N. Pelham Rd. (03/15/88)

DISTRICT OF COLUMBIA, Washington, House at 2437 Fifteenth Street, NW, 2437 Fifteenth St., NW (03/16/88)

FLORIDA, Pinellas County, Clearwater, Harbor Oaks Residential District, Roughly bounded by Druid Rd., S. Fort Harrison Ave., Lotus Path, & Clearwater Harbor (03/15/88)

GEORGIA, Candler County, Metter, South Metter Residential Historic District, S. Kennedy, S. Roundtree, S. Lewis, & S. Leroy (03/15/88)

KENTUCKY, Barren County, Cave City, Wigwam Village No. 2 (Barren County MRA), NW side US 31W 1.6 mi. NE of junction with KY 70 (03/16/88)

KENTUCKY, Jefferson County, Louisville, Third and Jefferson Streets Historic District (Market and Jefferson Streets MRA), 301-317 S. Third St. and 232-244 W. Jefferson St. (03/17/88)

KENTUCKY, Jefferson County, Louisville, Third and Market Streets Historic District (Market and Jefferson Streets MRA), 201-219 S. Third St. and 224-240 W. Market St. (03/17/88)

KENTUCKY, Jefferson County, Louisville, Tyler Hotel (Market and Jefferson Streets MRA), 229-245 W. Jefferson St. (03/17/88)

NEBRASKA, Lancaster County, Lincoln, Antelope Grocery, 2406 J St. (03/17/88)

NORTH CAROLINA, Craven County, New Bern, Ghent Historic District, Roughly bounded by Trent Blvd., First St., Park Ave., and Seventh St. (03/17/88)

NORTH CAROLINA, Craven County, New Bern, Jerkins—Duffy House, 301 Johnson St. (03/17/88)

NORTH CAROLINA, Guilford County, Greensboro, Hoskins House Historic District, Intersection of New Garden Rd. and US 220 (03/15/88)

SOUTH CAROLINA, Chester County, Chester, Chester Historic District (Boundary Increase-Decrease), Roughly bounded by Gaston, Gregg, Mobly, Saluda, Gadsden, Reedy and Pinckney Sts. (03/15/88)

TEXAS, Dallas County, Dallas, Oak Lawn Methodist Episcopal Church, South, 3014 Oak Lawn Ave. (03/16/88)

WISCONSIN, Manitowoc County, Manitowoc, Eighth Street Historic District, Roughly bounded by Buffalo St., Eighth and Seventh Sts., Hancock St., and Tenth and Ninth and Quay Sts. (03/17/88) WISCONSIN, Milwaukee County, Milwaukee, Lohman Funeral Home and Livery Stable, 804 W. Greenfield and 1325 S. Eighth (03/17/88) WISCONSIN, Waukesha County, Waukesha, Caples' Park Historic District (Waukesha MRA), Rougly bounded by E. Newhall Ave., S. Hartwell Ave., Windsor Dr. and Oxford Rd., and S. East Ave. (03/17/88)

The following property was also entered in the National Register but was excluded from a previous notice:

SOUTH CAROLINA, Oconee County, Mountain Rest vicinity, Russell House, NW of Mountain Rest on SC 28 (02/29/88)

Additional Information has been accepted for the following listed properties:

IDAHO, Shoshone County, Wallace, Northern Pacific Railway Depot, 219 Sixth St. (03/15/88)

NORTH CAROLINA, Beaufort County, Washington, Washington Historic District, Roughly bounded by W. Third and W. Second and E. Fifth Sts., Jacks Creek, Pamlico River, and Hackney Ave. (03/15/88)

Additional Information has been accepted for Inventory No. 2 and Allen Court in the following listed property:

MISSISSIPPI, Washington County, Greenville, Washington Avenue—Main Street Historic District, Roughly bounded by RR tracks, Yerger, Arnold Ave., and Cherry St. (09/02/87)

Additional Information has been accepted and the name changed on the following listed property. The new name should read as follows:

GEORGIA, Glynn County, Saint Simons Island, Saint Simons Lighthouse and Lighthouse Keepers' Building, 600 Beachview Dr. (03/15/88)

The following property was removed from the National Register of Historic Places effective as follows:

UTAH, Salt Lake County, Salt Lake City, Ferry Hall-Westminster College, 1840 S. 1300 East (03/08/88)



# PRIDE IN AMERICA

### NATIONAL PARK SERVICE

P.O. BOX 37127 WASHINGTON, D.C. 20013-7127

APR 1 1988

The Director of the National Park Service is pleased to inform you that the following properties have been entered in the National Register of Historic Places beginning March 20, 1988 and ending March 26, 1988. For further information call (202) 343-9552.

STATE, County, Vicinity, Property, Address, (Date Listed)

ARIZONA, Maricopa County, Phoenix, Story, F. Q., Neighborhood Historic District, McDowell Rd., Seventh Ave., Roosevelt St. and Sixteenth Ave. (03/24/88)

ARKANSAS, Benton County, Prairie Creek vicinity, Rocky Branch School (Benton County MRA), 200 N. Hwy. 303 (03/25/88)

ARKANSAS, Benton County, Sulfur Springs vicinity Adar House (Benton County MRA), Off AR 59 (03/25/88)

KENTUCKY, Fulton County, White Site (15FU24) (03/21/88)

MARYLAND, Baltimore County, Owings Mills, Meadows, The, 302 Meadows Ln. (03/23/88)

NEW YORK, Chemung County, Elmira, Fire Station No. 4, 301 Maxwell Pl. (03/24/88)

NORTH CAROLINA, Alamance County, Elon College, Elon College Historic District, S side Haggard Ave. between William and O'Kelly (03/22/88)

NORTH CAROLINA, Wake County, Wake Forest vicinity, Purefoy—Dunn Plantation, E side US 1, .3 mi. N of US 1A (03/24/88)

OHIO, Cuyahoga County, Gates Mills, Kulas, E. J., Estate Historic District, West Hill Dr. (03/23/88)

TENNESSEE, Bedford County, Shelbyville, Shelbyville Railroad Station, Depot St. (03/24/88) TENNESSEE, Wayne County, Collinwood, Collinwood Railroad Station, Old RR Bed (03/24/88)

VIRGINIA, Powhatan County, Manakin vicinity, Huguenot Memorial Chapel and Monument, VA 711 (03/23/88)

WEST VIRGINIA, Raleigh County, Phillips-Sprague Mine (03/25/88)

WISCONSIN, <u>Dane County</u>, Madison, <u>Sherman Avenue Historic District</u>, Sherman Ave. roughly between Marston Ave. and N. Brearly St. (03/22/88)

WISCONSIN, Milwaukee County, Milwaukee, Foth, Christian, House, 1209-1211 S. Seventh St. (03/22/88)

WISCONSIN, Racine County, Racine, Historic Sixth Street Business District, Roughly bounded by Water St. and Fifth St., Main, Seventh St., and Grand Ave. (03/24/88)

The following properties were also entered in the National Register but were excluded from a previous notice:

CONNECTICUT, Middlesex County, Chester, Daniels, Charles, House, 43 Liberty St. (02/19/88) CONNECTICUT, Middlesex County, Middlefield, Ward, William, Jr., House, 137 Powder Hill Rd. (02/19/88)

KENTUCKY, <u>Jefferson County</u>, <u>Second and Market Streets Historic District (Market and Jefferson Streets MRA) (03/17/88)</u>

MAINE, Cumberland County, Cape Elizabeth vicinity, Ram Island Ledge Light Station (Light Stations of Maine MPS), Ram Island Ledge, Portland Harbor (03/14/88)

MAINE, Cumberland County, South Harpswell vicinity, Halfway Rock Light Station (Light Stations of Maine MPS), Casco Bay off Bailey Island (03/14/88)

MAINE, Hancock County, Frenchboro vicinity, Great Duck Island Light Station (Light Stations of Maine MPS), Southern tip of Great Duck Island (03/14/88)

MAINE, Hancock County, Frenchboro vicinity, Mount Desert Light Station (Light Stations of Maine MPS), Mount Desert Rock (03/14/88)

MAINE, Hancock County, Islesford vicinity, Baker Island Light Station (Light Stations of Maine MPS), Baker Island, Acadia National Park (03/14/88)

MAINE, Hancock County, Northeast Harbor vicinity, Bear Island Light Station (Light Stations of Maine MPS), Bear Island, Acadia National Park (03/14/88)

MAINE, Hancock County, Prospect Harbor vicinity, Prospect Harbor Light Station (Light Stations of Maine MPS), Prospect Harbor Pt. (03/14/88)

MAINE, Knox County, Matinicus Island vicinity, Matinicus Rock Light Station (Light Stations of Maine MPS). Matinicus Rock (03/14/88)

MAINE, Knox County, Tenants Harbor vicinity, Whitehead Light Station (Light Stations of Maine MPS), E side of Whitehead Island (03/14/88)

MAINE, Knox County, Vinalhaven vicinity, Saddleback Ledge Light Station (Light Stations of Maine MPS), Saddleback Ledge, Isle Au Haut Bay (03/14/88)

MAINE, Washington County, Cutler vicinity, Little River Light Station (Light Stations of Maine MPS), Little River Island (03/14/88)

MAINE, Washington County, Lubec vicinity, Lubec Channel Light Station (Light Stations of Maine MPS), Lubec Channel (03/14/88)

MAINE, York County, York vicinity, Boon Island Light Station (Light Stations of Maine MPS), Boon Island (03/14/88)

NEW HAMPSHIRE, Strafford County, Wiswall Falls Mill Site (03/18/88)

NEW YORK, Delaware County, Roxbury, Main Street Historic District, Main St. (02/29/88)

RHODE ISLAND, <u>Bristol County</u>, Barrington, <u>Nayatt Point Lighthouse (Lighthouses of Rhode Island TR)</u>, Nayatt Point (02/25/88)

RHODE ISLAND, Bristol County, Bristol, Bristol Ferry Lighthouse (Lighthouses of Rhode Island TR), Ferry Rd. (02/25/88)

RHODE ISLAND, Kent County, Tillinghast Mill Site (03/10/88)

RHODE ISLAND, Kent County, East Greenwich, Tillinghast Road Historic District, Tillinghast Rd. (03/09/88)

RHODE ISLAND, Newport County, Jamestown, Conanicut Island Lighthouse (Lighthouses of Rhode Island TR), 64 N. Bay View Ave. (02/25/88)

RHODE ISLAND, Newport County, Jamestown, Dutch Island Lighthouse (Lighthouses of Rhode Island TR), S end of Dutch Island (02/25/88)

RHODE ISLAND, Newport County, Newport, Ida Lewis Rock Lighthouse (Lighthouses of Rhode Island TR), On Lime Rock in Newport Harbor off Wellington Ave. (02/25/88)
RHODE ISLAND, Washington County, North Kingstown, Poplar Point Lighthouse (Lighthouses of Rhode Island TR), 1 Poplar Ave. (02/25/88)

The following property has been removed from the National Register of Historic Places effective as follows:

TEXAS, Bexar County, San Antonio, Sullivan, Daniel J., Stable and Carriage House, 314 Fourth St. (03/18/88)

Confirmation has been approved for the following listed property:

PENNSYLVANIA, Philadelphia County, Philadelphia, Independence National Historical Park, 313 Walnut St. (03/04/88)



# PRIDE N AMERICA

### NATIONAL PARK SERVICE

P.O. BOX 37127 WASHINGTON, D.C. 20013-7127

APR 8 1988

The Director of the National Park Service is pleased to inform you that the following properties have been entered in the National Register of Historic Places beginning March 27, 1988 and ending April 01, 1988. For further information call (202) 343-9552.

STATE, County, Vicinity, Property, Address, (Date Listed)

ARIZONA, Gila County, Globe, International House (Globe Commercial and Civic MRA), 636-638 N. Broad St. (03/31/88)

FLORIDA, Broward County, Davie, Davie School, 6650 Griffin Rd. (03/29/88)
FLORIDA, Marion County, Ocala, Tuscawilla Park Historic District, NE Fourth St., Sanchez Ave., Second St., Tuscawilla Ave., & Watula St. (03/30/88)

GEORGIA, Clarke County, Athens, West Hancock Avenue Historic District, Roughly bounded by Hill, Franklin, and Broad Sts. and the Plaza (03/30/88)

IDAHO, Kootenai County, Coeur d'Alene, Gray, John P. and Stella, House, 521 S. Thirteenth St. (03/31/88)

INDIANA, Carroll County, Rockfield vicinity, District School No. 3, NE corner of CR 750 N and CR 100 W (03/31/88)

MARYLAND, Dorchester County, Cambridge, Sycamore Cottage, 417 High St. (03/30/88)

MICHIGAN, Wexford County, Cadillac, Cobbs, Frank J., House, 407 E. Chapin St. (03/31/88)

OHIO, Franklin County, Columbus, Schlee Brewery Historic District, 526, 543, 560 and rear 526 S. Front St. and NE corner of Beck St. and Wall Alley (03/28/88)
OHIO, Warren Couty, Waynesville, Satterthwaite, John, House, 498 N. Third St. (03/30/88)

OREGON, Clatsop County, Astoria, Noonan--Norblad House, 1625 Grand Ave. (03/31/88)

PUERTO RICO, San Juan County, Old San Juan, US Post Office & Courthouse, Block bounded by Calle San Justo, Calle Tanca, Calle Commercio, and Calle Recinto Sur (03/28/88)

RHODE ISLAND, Bristol County, Portsmouth, Hog Island Shoal Lighthouse (Lighthouses of Rhode Island TR), S of Hog Island, E passage, Narragansett Bay (03/30/88)

RHODE ISLAND, Kent County, Warwick, Conimicut Lighthouse (Lighthouses of Rhode Island TR), E of Conimicut Pt. in the Providence River (03/30/88)

RHODE ISLAND, Kent County, Warwick, Warwick Lighthouse (Lighthouses of Rhode Island TR), 1350 Warwick Neck Ave. (03/30/88)

RHODE ISLAND, Newport County, Newport, Castle Hill Lighthouse (Lighthouses of Rhode Island TR), Off Ocean Ave. on Castle Hill at W end of Newport Neck (03/30/88)

RHODE ISLAND, Newport County, Newport, Newport Harbor Lighthouse (Lighthouses of Rhode Island TR), N end of Goat Island, Newport Harbor (03/30/88)

RHODE ISLAND, Newport County, Portsmouth, Prudence Island Lighthouse (Lighthouses of Rhode Island TR), E end of Sandy Pt. on Prudence Island (03/30/88)

RHODE ISLAND, Washington County, Narragansett, Point Judith Lighthouse (Lighthouses of Rhode Island TR), 1470 Ocean Rd. (03/30/88)

RHODE ISLAND, Washington County, North Kingston, Plum Beach Lighthouse (Lighthouses of Rhode Island TR), Off Plum Beach, W Passage, Narragansett Bay (03/30/88)

WISCONSIN, Sauk County, Plain vicinity, Salem Evangelical Church—Ragatz Church, Jct. of CR PF and Church Rd. (03/29/88)

The following properties were also entered in the National Register but were excluded from a previous notice:

MAINE, Knox County, Port Clyde vicinity, Marshall Point Light Station (Light Stations of Maine MPS), Marshall Point, Port Clyde Harbor (03/23/88)

MAINE, Knox County, Rockport vicinity, Indian Island Light Station (Light Stations of Maine MPS), Indian Island, Rockport Harbor (03/23/88)

MAINE, Waldo County, Stockton Springs vicinity, Fort Point Light Station (Light Stations of Maine MPS), Fort Point Rd. (03/23/88)

MAINE, York County, Cape Porpoise vicinity, Goat Island Light Station (Light Stations of Maine MPS), Goat Island, Cape Porpoise Harbor (03/23/88)

MAINE, York County, Kittery Point vicinity, Whaleback Light Station (Light Stations of Maine MPS), Portsmouth Harbor (03/23/88)

Additional Information has been accepted for the following listed properties:

OHIO, Cuyahoga County, Cleveland Heights, Overlook Road Carriage House District, 1-5 Herrick Mews (03/30/88)

IOWA, Madison County, Legacy in Stone: The Settlement Era of Madison County, Iowa TR (03/29/88)

CONNECTICUT, New Haven County, Milford, River Park Historic District, Roughly bounded by Boston Post Rd., Governor's Ave., Amtrak, and High St. (03/29/88)



### NATIONAL PARK SERVICE

P.O. BOX 37127 WASHINGTON, D.C. 20013-7127

APR | 5 | 1988

The Director of the National Park Service is pleased to inform you that the following properties have been entered in the National Register of Historic Places beginning April 03, 1988 and ending April 09, 1988. For further information call (202) 343-9552.

STATE, County, Vicinity, Property, Address, (Date Listed)

ARIZONA, Pima County, Tucson, Arizona Inn, 2200 E. Elm St. (04/05/88)

INDIANA, Tippecanoe County, Lafayette, Ward, James H., House, 1116 Columbia St. (04/07/88)

MAINE, Franklin County, Wilton, Bass Boarding House, Canal St. (04/07/88)

MAINE, Penobscot County, Bangor, Bangor Fire Engine House No. 6, 284 Center St. (04/07/88)

MAINE, Waldo County, Stockton Springs, Hichborn, Nathan G., House, Church St. (04/07/88)

MAINE, Washington County, Machias, Washington County Jail, Court St. (04/07/88)

MARYLAND, Prince George's County, Mitchellville vicinity, Melford, 5103 Crain Hwy. (04/06/88)

MISSISSIPPI, Grenada County, Grenada, Illinois Central Depot (Grenada MRA), 643 First St. (04/07/88) MISSISSIPPI, Grenada County, Grenada, Margin Street Historic District (Grenada MRA), Margin St. &

part of Line St. between Commerce and Green Sts. (04/07/88)

MISSISSIPPI, Holmes County, Lee, Frances, Mound Group (22HO654) (04/06/88) MISSISSIPPI, Holmes County, Oswego Site (22HO658) (04/06/88)

MISSISSIPPI, Leflore County, McLean Site (22LF513) (04/06/88)

MISSISSIPPI, Sharkey County, Spanish Fort Site (22SH500) (04/06/88)
MISSISSIPPI, Warren County, Vicksburg, Johnson, Fannie Willis, House, 2430 Drummond St. (04/08/88)

OREGON, Marion County, Salem, Chemeketa Lodge No. 1 Odd Fellows Buildings, 185-195 High St. NE (04/08/88)

UTAH, Box Elder County, Brigham City, Box Elder County Courthouse, 1 N. Main St. (04/07/88)

UTAH, Box Elder County, Brigham City, Brigham City Fire Station/City Hall, 6 N. Main St. (04/07/88)

UTAH, Box Elder County, Brigham City, Compton, Alma, House, 142 S. 100 East (04/07/88) UTAH, Box Elder County, Deweyville, Fryer Hotel, 3274 W. 11300 North (04/07/88)

UTAH, Washington County, Toquerville, Steele, John, House, 263 N. Toquerville Blvd. (04/07/88)

WEST VIRGINIA, Greenbrier County, Lewisburg, Maple Street Historic District, 107-121 Maple St. (04/06/88)

The following properties were also entered in the National Register but were excluded from a previous notice:

NEW HAMPSHIRE, Merrimack County, Hill, Murray Hill Summer Home District, Murray Hill Rd. roughly between Cass Mill and Lynch Rds. (03/17/88)

TENNESSEE, Giles County, Lynnville, Lynnville Historic District, Roughly bounded by Mill St., Main and School Rd. and Long St., Louisville—Nashville RR, and Water and Buggs Sts. (04/01/88)

WISCONSIN, La Crosse County, Agger Rockshelter (03/25/88)

Additional Information has been accepted for the following listed properties:

MISSISSIPPI, Grenada County, Grenada, South Main Street Historic District (Grenada MRA), S. Main St. (04/07/88)
MISSISSIPPI, Grenada County, Grenada, Grenada MRA (cover) (04/07/88)

WYOMING, Fremont County, Fort Washakie, Fort Washakie Historic District, US 287 (04/05/88)

The following properties were removed from the National Register of Historic Places effective as follows:

MINNESOTA, Olmsted County, Rochester, Hotel Zumbro, 101 First Ave. SW (03/28/88)

MINNESOTA, Ramsey County, St. Paul, Smith Avenue High Bridge (Bridge No. 5753), Smith Ave. over Mississippi River (03/28/88)



### NATIONAL PARK SERVICE

P.O. BOX 37127 WASHINGTON, D.C. 20013-7127

APR 2 2 1988

The Director of the National Park Service is pleased to inform you that the following properties have been entered in the National Register of Historic Places beginning April 10, 1988 and ending April 16, 1988. For further information call (202) 343-9552.

STATE. County, Vicinity, Property, Address, (Date Listed)

IOWA, Boone County, Boone, Riekenberg, J. H., House, 310 N. Tama St. (04/11/88)

MASSACHUSETTS, Middlesex County, Weston, Wellington Farm Historic District, 487-500 Wellesley St. (04/14/88)

MASSACHUSETTS, Norfolk County, Wellesley, Hunnewell Estates Historic District, Washington St. and Pond Rd. (04/14/88)

MASSACHUSETTS, Worcester County, Sterling, Sterling Center Historic District, Roughly bounded by Meetinghouse Hill and Main, Maple and Kendall Hill, Boulding, Worcester and Princeton (04/14/88)

MISSISSIPPI, Hancock County, Nugent Site (22HA592) (04/13/88)

MISSISSIPPI, Hancock County, SJ Mound (22HA594) (04/13/88)

MISSISSIPPI, Hancock County, Up the Tree Shell Midden (22HA595) (04/13/88)

MISSISSIPPI, Humphreys County, Belzoni Mound (22HU500) (04/13/88)

MISSISSIPPI, Monroe County, Amory, Us Post Office—Amory (Mississippi Post Offices 1931—1941 TR), 215 First Ave. (04/11/88)

MONTANA, Carbon County, Red Lodge vicinity, Camp Senia Historic District, Custer National Forest (04/14/88)

MONTANA, Lewis and Clark County, Helena, Algeria Shrine Temple, Neill and Park Aves. (04/14/88) MONTANA, Powell County, Deer Lodge vicinity, Prison Brickyard Historic District, Gravel rd. off I 90 1/4 mi. S of Deer Lodge (04/14/88)

NORTH CAROLINA, Wilson County, Wilson, East Wilson Historic District, Roughly bounded by E. Gold and Academy Sts., Ward Blvd., Woodard Street Ave. and Elvie St., and Railroad and Pender Sts. (04/11/88)

OKLAHOMA, McIntosh County, Eufaula, Eufaula Business District, Main St. between Pine and Grand Sts. (04/14/88)

TENNESSEE, Stewart County, Brunsoni Furnace (40SW219) (Iron Industry on the Western Highland Rim 1790s-1920s MPS) (04/11/88)

TENNESSEE, Stewart County, Clark Furnace (40SW212) (Iron Industry on the Western Highland Rim 1790s—1920s MPS) (04/11/88)

TENNESSEE, Stewart County, Cross Creek Furnace (40SW217) (Iron Industry on the Western Highland Rim 1790s-1920s MPS) (04/11/88)

TENNESSEE, Stewart County, Eclipse Furnace (40SW213) (Iron Industry on the Western Highland Rim 1790s-1920s MPS) (04/11/88)

- TENNESSEE, Stewart County, Dover vicinity, Stacker, Samuel, House (Iron Industry on the Western Highland Rim 1790s—1920s MPS) Long Branch Rd. (04/11/88)
- TENNESSEE, Wayne County, Forty-eight Forge (40 WY63) (Iron Industry on the Western Highland Rim 1790s-1920s MPS) (04/11/88)
- TENNESSEE, Williamson County, Allisona, Wilhoite, James, House (Williamson County MRA), US Alt. 31 (04/13/88)
- TENNESSEE, Williamson County, Brentwood vicinity, Crockett, Samuel, House (Williamson County MRA), Crockett Rd. and Wilson Pike (04/14/88)
- TENNESSEE, Williamson County, Brentwood vicinity, Holt, Thomas, House (Williamson County MRA), Crockett Rd. 1 mi. E of Wilson Pike (04/14/88)
- TENNESSEE, Williamson County, Brentwood vicinity, Owen—Cox House (Williamson County MRA), Moores Ln. 1 mi. E of I-65 (04/13/88)
- TENNESSEE, Williamson County, Brentwood vicinity, Owen--Primm House (Williamson County MRA), Moores Ln. at Wilson Pike (04/13/88)
- TENNESSEE, Williamson County, Brentwood vicinity, Winstead, John M., Houses (Williamson County MRA), Concord Rd. 1 mi. E of Edmondson Pike (04/13/88)
- TENNESSEE, Williamson County, Brentwood, Crockett, Andrew, House (Williamson County MRA), 8230 Wikle Ln. (04/13/88)
- TENNESSEE, Williamson County, Brentwood, Elliston, Joseph, House (Williamson County MRA), Hillsboro Rd. /US 431 1 mi. N of Sneed Rd. (04/13/88)
- TENNESSEE, Williamson County, Brentwood, Frost, John, House (Williamson County MRA), Old Smyrna Rd. 1 1/2 mi. E of Wilson Pike (04/13/88)
- TENNESSEE, Williamson County, Brentwood, Hadley, Denny P., House (Williamson County MRA), Off US 31/Franklin Rd. S of Brentwood (04/14/88)
- TENNESSEE, Williamson County, Brentwood, Martin, William, House (Williamson County MRA), 5215 Seward Rd. (04/13/88)
- TENNESSEE, Williamson County, Brentwood, Sneed, Constantine, House (Williamson County MRA), 9135 Old Smyrna Rd. (04/13/88)
- TENNESSEE, Williamson County, Burwood vicinity, Pope, John, House (Williamson County MRA), Pope Chapel Rd. (04/13/88)
- TENNESSEE, Williamson County, Burwood, Huff Store (Williamson County MRA), Carters Creek Pike (04/13/88)
- TENNESSEE, Williamson County, College Grove vicinity, Allison, William, House (Williamson County MRA), US Alt. 31, 2 mi. S of College Grove (04/13/88)
- TENNESSEE, Williamson County, College Grove vicinity, Ogilvie, William, House (Williamson County MRA), W side of US Alt. 31, 1 mi. S of College Grove (04/14/88)
- TENNESSEE, Williamson County, College Grove, Bank of College Grove, The (Williamson County MRA), US Alt. 31(04/13/88)
- TENNESSEE, Williamson County, College Grove, College Grove Methodist Church (Williamson County MRA), US Alt. 31(04/13/88)
- TENNESSEE, Williamson County, College Grove, Owen, Dr. Urban, House (Williamson County MRA), US Alt. 31 (04/13/88)
- TENNESSEE, Williamson County, Duplex, Lee, Samuel B., House (Williamson County MRA), Duplex Rd. 1/2 mi. W of Lewisburg Pike (04/13/88)
- TENNESSEE, Williamson County, Duplex, Thompson Store (Williamson County MRA), Duplex Rd. and Lewisburg Pike (04/13/88)
- TENNESSEE, Williamson County, Franklin vicinity, Boyd Mill Ruins (Williamson County MRA), E bank of the West Harpeth River, 1/10 mi. S of Boxley Valley Rd. and Boyd Mill Pike (04/13/88)
- TENNESSEE, Williamson County, Franklin vicinity, Boyd, William, House (Williamson County MRA), Boyd Mill Pike 1/10 mi. N of Boxlev Valley Rd. (04/13/88)
- TENNESSEE, Williamson County, Franklin vicinity, Collins, James E., House (Williamson County MRA), Hillsboro Rd./US 431 1/2 mi. S of Spencer Creek Rd. (04/13/88)

- TENNESSEE, Williamson County, Franklin vicinity, Crafton, John, House (Williamson County MRA), N. Chapel Rd. 2 mi. E of Arno Rd. (04/13/88)
- TENNESSEE, Williamson County, Franklin vicinity, Davis, Stokely, House (Williamson County MRA), Old Natchez Trace 1 mi. S of Moran Rd. (04/13/88)
- TENNESSEE, Williamson County, Franklin vicinity, Douglass—Reams House (Williamson County MRA), Henpeck Ln. 1/4 mi. W of Lewisburg Pike (04/13/88)
- TENNESSEE, Williamson County, Franklin vicinity, Forest Hills School (Williamson County MRA), Carters Creek Pike 2/10 mi. S of Bear Creek Rd. (04/13/88)
- TENNESSEE, Williamson County, Franklin vicinity, Gray, Henry P., House (Williamson County MRA), Old Hillsboro Rd. at Boyd Mill Rd. (04/13/88)
- TENNESSEE, Williamson County, Franklin vicinity, Hardeman, Franklin, House (Williamson County MRA), Lewisburg Pike 1 mi. S of the Goose Creek Bypass (04/13/88)
- TENNESSEE, Williamson County, Franklin vicinity, Herbert, John, House (Williamson County MRA), Clovercroft Rd. 3/4 mi. E of Wilson Pike (04/13/88)
- TENNESSEE, Williamson County, Franklin vicinity, Hunter, John, House (Williamson County MRA), Old TN 96 at Carl Rd. (04/13/88)
- TENNESSEE, Williamson County, Franklin vicinity, Johnson, William W., House (Williamson County MRA), Farm Ln. 1/2 mi. S of Clovercroft Rd. 1/2 mi. E of Pleasant Hill Rd. (04/13/88)
- TENNESSEE, Williamson County, Franklin vicinity, King, William, House (Williamson County MRA), TN 96, 1 1/2 mi. W of US Alt. 41 (04/13/88)
- TENNESSEE, Williamson County, Franklin vicinity, Kinnard, Claiborne, House (Williamson County MRA), Carters Creek Pike 1/2 mi. N of Bear Creek Rd. (04/13/88)
- TENNESSEE, Williamson County, Franklin vicinity, Knight—Moran House (Williamson County MRA), Off Old Natchez Trace 1/10 mi. S of Moran Rd. (04/13/88)
- TENNESSEE, Williamson County, Franklin vicinity, Lamb-Stephens House (Williamson County MRA), Burke Hollow Rd. 1 1/2 mi. E of Wilson Pike (04/13/88)
- TENNESSEE, Williamson County, Franklin vicinity, Leaton, William, House (Williamson County MRA), Hillsboro Rd./US 431 at Manley Ln. (04/13/88)
- TENNESSEE, Williamson County, Franklin vicinity, Mayberry, H. G. W., House (Williamson County MRA), Bear Creek Rd. 1/2 mi. W of Carters Creek Pike (04/13/88)
- TENNESSEE, Williamson County, Franklin vicinity, McEwen, Christopher, House (Williamson County MRA), Franklin Rd. 2/10 mi. S of Berrys Chapel Rd. (04/13/88)
- TENNESSEE, Williamson County, Franklin vicinity, McEwen, David, House (Williamson County MRA), Off the E side of Franklin Rd./US 31 2/10 mi. N of Spencer Creek Rd. (04/13/88)
- TENNESSEE, Williamson County, Franklin vicinity, McGavock-Gaines House (Williamson County MRA), Caruthers Rd. 1 mi. E of Lewisburg Pike (04/13/88)
- TENNESSEE, Williamson County, Franklin vicinity, McMahan, Daniel, House (Williamson County MRA), Spencer Creek Rd. 1/2 mi. W of Franklin Rd. (04/13/88)
- TENNESSEE, Williamson County, Franklin vicinity, Morton, Samuel S., House (Williamson County MRA), Carters Creek Pike N of Bear Creek Rd. (04/13/88)
- TENNESSEE, Williamson County, Franklin vicinity, Motheral, John, House (Williamson County MRA), Moran Rd. at Big Harpeth River (04/13/88)
- TENNESSEE, Williamson County, Franklin vicinity, Oden, Dr. Hezekiah, House (Williamson County MRA), Lewisburg Pike 1/2 mi. S of Henpeck Ln. (04/13/88)
- TENNESSEE, Williamson County, Franklin vicinity, Old Town (Williamson County MRA), Old Natchez Trace 1 1/2 mi. S of Moran Rd. (04/14/88)
- TENNESSEE, Williamson County, Franklin vicinity, Old Town Bridge (Williamson County MRA), Over Brown's Creek just W of Old Natchez Trace Rd. (04/13/88)
- TENNESSEE, Williamson County, Franklin vicinity, Perkins, Nicholas Tate, House (Williamson County MRA), Del Rio Pike 2/10 mi. W of Cotton Rd. (04/13/88)
- TENNESSEE, Williamson County, Franklin vicinity, Pollard, George, House (Williamson County MRA), Wilson Pike 1 2/10 mi. S of Peytonsville Rd. (04/13/88)

- TENNESSEE, Williamson County, Franklin vicinity, Puryear, Mordecai, House (Williamson County MRA), Lewisburg Pike 2/10 mi. N of Henpeck Ln. (04/13/88)
- TENNESSEE, Williamson County, Franklin vicinity, Rizer, Y. M., House (Williamson County MRA), Del Rio Pike 3/4 mi. W of Hillsboro Rd. (04/13/88)
- TENNESSEE, Williamson County, Franklin vicinity, Seward, John, House (Williamson County MRA), Liberty Pike 3/4 mi. W of Wilson Pike (04/13/88)
- TENNESSEE, Williamson County, Franklin vicinity, Shute, Thomas, House (Williamson County MRA), US 31/Franklin Rd. at Spencer Creek Rd. (04/13/88)
- TENNESSEE, Williamson County, Franklin vicinity, Steele, William, House (Williamson County MRA), Bethesda—Arno Rd. 1/2 mi. E of Bethesda (04/13/88)
- TENNESSEE, Williamson County, Franklin vicinity, Toon, Beverly, House (Williamson County MRA), Arno Rd. 1/2 mi. W of Peytonsville Rd. (04/14/88)
- TENNESSEE, Williamson County, Franklin vicinity, Trinity United Methodist Church (Williamson County MRA), Wilson Pike 1 1/2 mi. S of Clovercroft Rd. (04/13/88)
- TENNESSEE, Williamson County, Franklin vicinity, Wilson, Joseph, House (Williamson County MRA), Clovercroft Rd. 2/10 mi. W of Wilson Pike (04/13/88)
- TENNESSEE, Williamson County, Franklin, Franklin Historic District (Boundary Increase) (Williamson County MRA), Third Ave. S between S. Margin St. and the RR (04/13/88)
- TENNESSEE, Williamson County, Franklin, Glass, Samuel F., House (Williamson County MRA), TN 96 at Boyd Mill Pike (04/13/88)
- TENNESSEE, Williamson County, Franklin, Knights of Pythias Pavilion (Williamson County MRA), TN 96 (04/14/88)
- TENNESSEE, Williamson County, Franklin, Lewisburg Avenue Historic District (Williamson County MRA), Roughly bounded by S. Margin St., Lewisburg Ave., and Adams St. (04/13/88)
- TENNESSEE, Williamson County, Franklin, Maney—Sidway House (Williamson County MRA), Myles Manor Ct. W of Franklin Rd./US 31 (04/13/88)
- TENNESSEE, Williamson County, Franklin, Mayberry, Henry, H. House (Williamson County MRA), US 31 just across the Harpeth River N of Franklin (04/13/88)
- TENNESSEE, Williamson County, Franklin, Truett, Alpheus, House (Williamson County MRA), US 31/Franklin Rd. 3/10 mi. N of the Franklin Sq. (04/13/88)
- TENNESSEE, Williamson County, Franklin, Vaughn, Andrew C., House (Williamson County MRA), 501 Murfreesboro Rd. (04/13/88)
- TENNESSEE, Williamson County, Greenbrier vicinity, Beasley-Parham House (Williamson County MRA), Lick Creek Rd. 1 mi. N of Natchez Trace (04/13/88)
- TENNESSEE, Williamson County, Kirkland, Scales, James, House (Williamson County MRA), US Alt. 31 (04/13/88)
- TENNESSEE, Williamson County, Liberty Hill, Liberty Hill School (Williamson County MRA), Crow Cut Rd. (04/13/88)
- TENNESSEE, Williamson County, Nolensville vicinity, Green, Sherwood, House (Williamson County MRA), Rocky Fork Rd. 1/2 mi. E of Nolensville (04/13/88)
- TENNESSEE, Williamson County, Nolensville vicinity, Jordan—Williams House (Williamson County MRA), Rocky Fork Rd. 2 mi. E of Nolensville (04/13/88)
- TENNESSEE, Williamson County, Nolensville vicinity, Morton, George W., House (Williamson County MRA), US Alt. 41 1/2 mi. N of Sunset Rd. (04/13/88)
- TENNESSEE, Williamson County, Nolensville, Bank of Nolensville (Williamson County MRA), US Alt. 41 (04/13/88)
- TENNESSEE, Williamson County, Peytonsville, Smithson, Nathaniel, House (Williamson County MRA), Peytonsville—Bethesda Rd. (04/13/88)
- TENNESSEE, Williamson County, Thompsons Station vicinity, Buford, Spencer, House (Williamson County MRA), US 31 1/2 mi. S of Critz La. (04/13/88)
- TENNESSEE, Williamson County, Thompsons Station vicinity, Critz, Jacob, House (Williamson County MRA), Evergreen Rd. 1 1/2 mi. E of Pope Chapel Rd. (04/13/88)

TENNESSEE, Williamson County, Thompsons Station vicinity, Critz, Thomas L., House (Williamson County MRA), Critz Ln. 1 mi. E of Columbia Pike/US 31 (04/13/88)

TENNESSEE, Williamson County, Thompsons Station vicinity, Johnson, James P., House (Williamson County MRA), US 31 3/10 mi. S of W. Harpeth Rd. (04/13/88)

TENNESSEE, Williamson County, Thompsons Station vicinity, Neely, John, House (Williamson County MRA), Sedberry Rd. 2 mi. S of W. Harpeth Rd. (04/13/88)

TENNESSEE, Williamson County, Thompsons Station vicinity, Pointer, Henry, House (Williamson County MRA), US 31 S of Thompsons Station (04/13/88)

TENNESSEE, Williamson County, Thompsons Station, Giddens, James, House (Williamson County MRA), Farm Ln. at N boundary of Thompsons Station (04/13/88)

TENNESSEE, Williamson County, Thompsons Station, Thompson Station Bank (Williamson County MRA), Thompson Station Rd. (04/13/88)

TENNESSEE, Williamson County, Triune vicinity, Webb, James, House (Williamson County MRA), US Alt. 31 at Taliaferro Rd. (04/13/88)

TENNESSEE, Williamson County, Triune vicinity, Glenn, Abram, House (Williamson County MRA), McCanless Rd. 1 1/2 mi. E of US Alt. 41(04/13/88)

TENNESSEE, Williamson County, Triune vicinity, Hyde, Hartwell B., House (Williamson County MRA), TN 96, 1 mi. E of TN US Alt. 41 (04/13/88)

TENNÉSSEE, Williamson County, Triune vicinity, Jordan, Newton, House (Williamson County MRA), New Rd. 1 mi. E of US Alt. 41(04/13/88)

TENNESSEE, Williamson County, Triune vicinity, Russwurm, John S., House (Williamson County MRA), Spann Town Rd. 1/2 mi. E of US Alt. 41 (04/13/88)

TENNESSEE, Williamson County, Triune vicinity, Scales, Joseph, House (Williamson County MRA), Off Cox Rd. 1 mi. W of US Alt. 41 (04/13/88)

TEXAS, Johnson County, Cleburne, Johnson County Courthouse, 1 Public Sq. (04/14/88)

UTAH, Summit County, Park City, Rogers, John H. and Margaretta, House (Mining Boom Era Houses TR), 455 Park Ave. (04/14/88)

The following properties were also entered in the National Register but were excluded from a previous notice:

MAINE, Washington County, Calais, Holmes Cottage, 241 Main St. (04/04/88)

MASSACHUSETTS, Norfolk County, Medway, Rabbit Hill Historic District, Roughly bounded by Highland, Main, Franklin, and Milford Sts. (04/01/88)

TENNESSEE, Dickson County, 1790s-1920s MPS) (04/09/88) Bellview Furnace (40DS23) (Iron Industry on the Western Highland Rim

TENNESSEE, Dickson County, Laurel Furnace (40DS4) (Iron Industry on the Western Highland Rim 1790s—1920s MPS) (04/09/88)

TENNESSEE, Hardin County, Tanyard Branch Furnace (40HR121) (Iron Industry on the Western Highland Rim 1790s—1920s MPS) (04/09/88)

TENNESSEE, Hickman County, Lee and Gould Furnace (40HI125) (Iron Industry on the Western Highland Rim 1790s—1920s MPS) (04/09/88)

TENNESSEE, Hickman County, Oakland Furnace and Forge (40HI146) (Iron Industry on the Western Highland Rim 1790s—1920s MPS) (04/09/88)

TENNESSEE, Hickman County, Old Aetna Furnace (40HI148) (Iron Industry on the Western Highland Rim 1790s—1920s MPS) (04/09/88)

TENNESSEE, Hickman County, Standard Furnace (40HI145) (Iron Industry on the Western Highland Rim 1790s-1920s MPS) (04/09/88)

TENNESSEE, Stewart County, Bear Spring Furnace (40SW207) (Iron Industry on the Western Highland Rim 1790s--1920s MPS) (04/09/88)

TENNESSEE, Stewart County, Rough and Ready Furnace (40SW215) (Iron Industry on the Western Highland Rim 1790s-1920s MPS) (04/09/88)

TENNESSEE, Stewart County, Saline Furnace (40SW218) (Iron Industry on the Western Highland Rim 1790s-1920s MPS) (04/09/88)

TENNESSEE, Stewart County, Cumberland City vicinity, Hollister, Henry, House, (Iron Industry on the Western Highland Rim 1790s-1920s MPS) Chapel Ridge Rd. (04/09/88)


TENNESSEE, Wayne County, Marion Furnace (40 WY61) (Iron Industry on the Western Highland Rim 1790s-1920s MPS) (04/09/88)

TENNESSEE, Williamson County, Harpeth Furnace (40WM83) (Iron Industry on the Western Highland Rim 1790s-1920s MPS) (04/09/88)

Additional Information has been accepted for the following listed properties:

OKLAHOMA, Osage County, Pawhuska, Pawhuska Downtown Historic District, Roughly bounded by Grand View Ave., E. Eighth St., Leahy Ave. and E. Fifth St. (04/14/88)

TENNESSEE, Williamson County, Franklin, Franklin Historic District, Roughly bounded by N. Margin St., Second Ave., Margin St., and Fifth Ave. (04/13/88)



### NATIONAL PARK SERVICE

P.O. BOX 37127 WASHINGTON, D.C. 20013-7127

APR 2 9 1988

The Director of the National Park Service is pleased to inform you that the following properties have been entered in the National Register of Historic Places beginning April 17, 1988 and ending April 23, 1988. For further information call (202) 343-9552.

ALABAMA, Jefferson County, Birmingham, Hanover Court Apartments, 2620 Highland Ave. (04/20/88)

ALASKA, Anchorage County, Anchorage, KENI Radio Building, 1777 Forest Park Dr. (04/18/88)

ARIZONA, Maricopa County, Phoenix, Victoria Place Historic District, 700 blk. E. McKinley St. (04/18/88)

CALIFORNIA, San Mateo County, San Mateo, US Post Main Office—San Mateo (US Post Offices in California 1900—1941 TR), 210 S. Ellsworth St. (04/18/88)

ILLINOIS, Pike County, Barry vicinity, McWorter, Free Frank, Grave Site, Off US 36, 4 mi. E of Barry (04/19/88)

INDIANA, Wabash County, Wabash, Wabash Residential Historic District, Bounded roughly by the Northfolk Southern RR and Union St., Wabash and Miami Sts., Main St., Holliday St. (04/21/88)

MAINE, <u>Cumberland County</u>, Bridgton, <u>Cleaves</u>, <u>Benjamin</u>, <u>House</u>, S. High St. (04/20/88) MAINE, <u>Cumberland County</u>, Gorham, <u>South Street Historic District</u>, South St. between Green and Morrill (04/20/88)

MAINE, Somerset County, Skowhegan, Bigelow-Page House, 20 High St. (04/20/88) MAINE, York County, Limington, Libby-MacArthur House, ME 11 (04/20/88)

MISSISSIPPI, Monroe County, Aberdeen, Harmon Subdivision Historic District (Aberdeen MRA), 933—939 and 943 W. Commerce St. (04/22/88)

MISSISSIPPI, Monroe County, Aberdeen, North Aberdeen Historic District (Aberdeen MRA), Roughly bounded by Meridian, Marshall, Long, and Commerce Sts. (04/22/88)

MISSISSIPPI, Monroe County, Aberdeen, South Central Aberdeen Historic District (Aberdeen MRA), Roughly bounded by Locust, Washington, Franklin, and High Sts. (04/22/88)

MISSISSIPPI, Monroe County, Aberdeen, West Commerce Street Historic District (Aberdeen MRA), 721-919 and 730-900 W. Commerce St. (04/22/88)

MISSOURI, Saline County, Marshall vicinity, Free Will Baptist Church of Pennytown, Off MO UU 8 mi. SE of Marshall (04/19/88)

MISSOURI, St. Louis (Independent City), Shelley House, 4600 Labadie Ave. (04/18/88)
MISSOURI, St. Louis (Independent City), Charles Sumner High School, 4248 W. Cottage Ave. (04/19/88)

NEBRASKA, Douglas County, Omaha, Hill Hotel, 509 S. Sixteenth St. (04/20/88)

PENNSYLVANIA, Bucks County, Erwinna, Riverside Farm, River and Headquarters Rds. (04/21/88)

PENNSYLVANIA, Lehigh County (also in Northampton County), Bethlehem, Fountain Hill Historic District, Roughly bounded by Brighton, Wyandotte, W. Fourth and Seminole Sts., and Delaware Ave. (04/21/88)

PENNSYLVANIA, Northampton County, Bethlehem, Elmwood Park Historic District, Roughly bounded by Goepp Circle, Woodruff St., Park Pl., and Carson St. (04/21/88)

PENNSYLVANIA, Philadelphia County, Philadelphia, Grays Road Recreation Center, 2501 Christian St. (04/21/88)

SOUTH DAKOTA, Brookings County, Brookings, Brookings Commercial Historic District, Roughly along Main Ave. between the C&NW Railroad and the alley N of Fifth St. (04/19/88)

TENNESSEE, Stewart County, Bellwood Furnace (40SW210) (Iron Industry on the Western Highland Rim 1790s—1920s MPS), (04/21/88)

TENNESSEE, Stewart County, LaGrange Furnace (40SW214) (Iron Industry on the Western Highland Rim 1790s—1920s MPS), (04/21/88)

WASHINGTON, Thurston County, Olympia, Elks Building (Downtown Olympia MRA), 607-613 S. Capitol Way (04/21/88)

WISCONSIN, Waukesha County, Hartland, Bank of Hartland (Hartland MRA), 112 E. Capitol Dr. (04/21/88)

WISCONSIN, Waukesha County, Hartland, Dansk Evangelical Lutheran Kirke (Hartland MRA), 400 W. Capitol Dr. (04/21/88)

WISCONSIN, Waukesha County, Hartland, Hartland Railroad Depot (Hartland MRA), 301 Pawling Ave. (04/21/88)

WISCONSIN, Waukesha County, Wales vicinity, Statesan Historic District, Boys School Rd. (04/21/88)

The following properties were also entered in the National Register but were excluded from a previous notice:

MARYLAND, Montgomery County, Derwood vicinity, Ridge, The, 1900 Muncaster Rd. (04/05/88)

WISCONSIN, Sauk County, Sauk City, Freethinkers' Hall, 309 Polk St. (03/31/88)

The following properties have been removed from the National Register effective as follows:

ARIZONA, Maricopa County, Phoenix, Arizona Orange Association Packing House (Phoenix Commercial MRA), 520 W. Jackson (04/08/88)

ARIZONA, Maricopa County, Phoenix, Coca Cola Bottling Works (Phoenix Commercial MRA), 547 W. Jefferson (04/08/88)

ARIZONA, Maricopa County, Phoenix, Ellingson Building (Phoenix Commercial MRA), 19 E. Washington (04/08/88)

ARIZONA, Maricopa County, Phoenix, Winters Building/Craig Building (Phoenix Commercial MRA), 39 W. Adams (04/08/88)

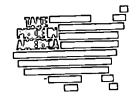
ARIZONA, Maricopa County, Tempe, Kloss, Rev. Daniel, House (Tempe MRA), 202 Sixth St. (04/08/88)

ARIZONA, Maricopa County, Tempe, Ollerton House (Tempe MRA), 1004 S. Mill Ave. (04/08/88) ARIZONA, Maricopa County, Tempe, Openshaw, Samuel, House (Tempe MRA), 104 W. Sixth St.

(04/08/88)

UTAH, Sevier County, Richfield, Richfield Tithing Office (Tithing Offices and Granaries of the Mormon Church TR), 190 W. Center (03/08/88)





### NATIONAL PARK SERVICE

P.O. BOX 37127 WASHINGTON, D.C. 20013-7127

> MAY 6 1988

The Director of the National Park Service is pleased to inform you that the following properties have been entered in the National Register of Historic Places beginning April 24, 1988 and ending April 30, 1988. For further information call (202) 343-9552.

STATE. County, Vicinity, Property, Address, (Date Listed)

ALABAMA, Baldwin County, Battles Wharf, Battles Wharf Historic District, US 98, Eastern Shore Blvd. roughly between Woolworth Ave. and Buerger La. (04/28/88)

ALABAMA, Baldwin County, Point Clear, Brodbeck--Zundel Historic District, US 98 Scenic Route and Old Marlow Rd. (04/28/88)

ALABAMA, Baldwin County, Point Clear, Point Clear Historic District, W side of US 98/Eastern Shore Blvd. (04/28/88)

ARKANSAS, Pulaski County, Little Rock, Buhler House, 1820 Fair Park Blvd. (04/25/88)

MASSACHUSETTS, Norfolk County, Milton, Milton Centre Historic District, Canton Ave. between Readsdale Rd. and Thacher and Highland Sts. (04/28/88)

MASSACHUSETTS, Worcester County, Huguenot Fort (04/27/88)

MASSACHUSETTS, Worcester County, Worcester, Aurora Hotel (Worcester MRA), 652-660 Main St. (04/28/88)

MICHIGAN, Mackinac County, St. Ignace vicinity, St. Helena Island Light Station, St. Helena Island, Lake Michigan (04/27/88)

NEW YORK, Otsego County, Cherry Valley, Cherry Valley Village Historic District, Roughly bounded by Alden St. and Montgomery St., Maple Ave. and Elm St., and Main St. (04/28/88) NEW YORK, Suffolk County, Southampton, Southampton Village Historic District (Southampton Village MRA), Roughly bounded by Hill and Main Sts., Old Town Rd., Atlantic Ocean, Coopers Neck (04/25/88) NEW YORK, Sullivan County, Jeffersonville, Jeffersonville School, Terrace Ave. (04/28/88)

NORTH CAROLINA, Granville County, Amis, Rufus, House and Mill (Granville County MPS) (04/28/88)

NORTH CAROLINA, Granville County, Ellixson, William, House (Granville County MPS) (04/28/88)
NORTH CAROLINA, Granville County, Elmwood (Granville County MPS) (04/28/88)

NORTH CAROLINA, Granville County, Locust Lawn (Granville County MPS) (04/28/88)

NORTH CAROLINA, Granville County, Oak Lawn (Granville County MPS) (04/28/88)

NORTH CAROLINA, Granville County, Bullock vicinity, Smith, William G., House (Granville County MPS), NC 1527 (04/28/88)

NORTH CAROLINA, Granville County, Cornwall vicinity, Blackwell, James, House (Granville County MPS), NC 1411 (04/28/88)

NORTH CAROLINA, Granville County, Grassy Creek vicinity, Brookland (Granville County MPS), NC 1443 (04/28/88)

NORTH CAROLINA, Granville County, Grassy Creek vicinity, Edgewood (Granville County MPS), NC 1437 (04/28/88)

NORTH CAROLINA, Granville County, Grassy Creek vicinity, Rose Hill (Granville County MPS), NC 1442 (04/28/88)

NORTH CAROLINA, Granville County, Grassy Creek vicinity, Sycamore Valley (Granville County MPS), NC 1400 (04/28/88)

NORTH CAROLINA, Granville County, Grassy Creek vicinity, Wimbish, Lewis, Plantation (Granville County MPS), NC 1443 (04/28/88)

NORTH CAROLINA, Granville County, Grissom vicinity, Allen—Mangum House (Granville County MPS), NC 1700 (04/28/88)

NORTH CAROLINA, Granville County, Huntsboro vicinity, Taylor, Col. Richard P., House (Granville County MPS), NC 1524 (04/28/88)

NORTH CAROLINA, Granville County, Oxford, Oxford Historic District (Granville County MPS), Roughly bounded by College, New College and Gilliam and Raliegh, Front, Broad and Goshen and Hayes (04/28/88)

NORTH CAROLINA, Granville County, Oxford, Thorndale (Granville County MPS), 213 W. Thorndale Dr. (04/28/88)

NORTH CAROLINA, Granville County, Satterwhite vicinity, Puckett Family Farm (Granville County MPS), NC 1333 (04/28/88)

NORTH CAROLINA, Granville County, Stovall vicinity, Hart, Maurice, House (Granville County MPS), NC 1430 (04/28/88)

NORTH CAROLINA, Granville County, Wilbourns vicinity, Royster, Marcus, Plantation (Granville County MPS), NC 96 (04/28/88)

NORTH CAROLINA, Granville County, Wilton vicinity, Freeman, James W., House (Granville County MPS), NC 1623 (04/28/88)

NORTH CAROLINA, Granville County, Wilton vicinity, Peace, John Jr., House (Granville County MPS), NC 1627 (04/28/88)

OHIO, Cuyahoga County, Cleveland, Murray Hill School, 2026 Murray Hill Rd. and 2043 Random Rd. (04/28/88)

WISCONSIN, Brown County, Green Bay, Oakland—Dousman Historic District, Roughly bounded by Dousman St., Oakland Ave., Shawano Ave., Antoinette and Francis Sts. (04/27/88)

Additional information has been accepted for the following listed property:

NEW YORK, Suffolk County, Southampton, Southampton Village MRA (cover), (04/25/88)

The following properties were removed from the National Register of Historic Places effective as follows:

MICHIGAN, Calhoun vicinity, Battle Creek, Battle Creek Sanitarium, 197 N. Washington Ave. (04/18/88)

MICHIGAN, Houghton vicinity, Calumet, Italian Hall, Seventh and Elm Sts. (04/18/88)
MICHIGAN, Wayne County, Detroit, Woodward Avenue Baptist Church (Religious Structures of Woodward Avenue TR), 2464 Woodward Ave. (04/18/88)

TEXAS, <u>Fayette County</u>, Flatonia vicinity, <u>Buckner's Creek Bridge</u>, 10 mi. N of Flatonia over Buckner's Creek (04/21/88)



### NATIONAL PARK SERVICE

P.O. BOX 37127 WASHINGTON, D.C. 20013-7127

MAY 1 3 1988

The Director of the National Park Service is pleased to inform you that the following properties have been entered in the National Register of Historic Places beginning May 01, 1988 and ending May 07, 1988. For further information call (202) 343-9552.

STATE. County, Vicinity, Property, Address, (Date Listed)

ALABAMA, Colbert County, Tuscumbia, Johnson's Woods, 801 E. North Commons (05/04/88)

ALABAMA, DeKalb CountyFort Payne, Fort Payne Residential Historic District, Roughly bounded by Forrest Ave. and Elm St., Fifth St. NW, Grand and Alabama Aves., and Fourth St. SW and 2nd St. NW (05/04/88)

ALABAMA, Mobile County, Mauvila vicinity, Davis—Oak Grove District, W side of Oak Grove Rd. just N of Kali Oka Rd. (05/03/88)

ARKANSAS, Garland County, Hot Springs, Jones School, Linwood and Hobson Aves. (05/05/88)
ARKANSAS, Poinsett County, Marked Tree vicinity, Marked Tree Lock and Siphons, On the St. Francis River (05/02/88)

ARKANSAS, Pope County, Russellville, White, John W., House, 1509 W. Main St. (05/05/88)

MONTANA, Fergus County, Lewistown, Judith Place Historic District, Roughly bounded by Main St., the alley between Hawthorne and Ridgelawn Sts., Washington St., and Oullette St. (05/04/88)

NEW YORK, Nassau County, Hempstead, Rectory of St. George's Episcopal Church, 217 Peninsula Blvd. (05/03/88)

OHIO, Franklin County, Canal Winchester, Columbus Street Historic District, 8-129 E. Columbus St. and 57 S. High St. (05/05/88)

PENNSYLVANIA, <u>Bucks County</u>, Bensalem, <u>Belmont</u>, 3779 Bristol Rd. (05/03/88)

PENNSYLVANIA, <u>Chester County</u> (also in <u>Montgomery County</u>), Pheonixville vicinity, <u>Schuylkill Navigation Canal</u>, <u>Oakes Reach Section</u>, N and E bank of Schuylkill River from PA 113 to Lock 61 (05/06/88)

RHODE ISLAND, <u>Providence County</u>, Providence, <u>Parkis—Comstock Historic District</u> (Boundary Increase) (Elmood MRA), 568, 570-572 Broad St. and 39-41, 54-56, and 60-62 Harvard Ave. (05/05/88)

TEXAS, Cameron County, Brownsville, Celaya—Creager House, 441 E. Washington St. (05/05/88)

WYOMING, Sublette County, Boulder vicinity, Jensen Ranch, Martin Jensen County Rd. (05/05/88)

Additional Information has been accepted on the following listed properties:

PENNSYLVANIA, Montgomery County, Port Kennedy, Kennedy Mansion, 1050 Valley Forge Rd. (05/03/88)

TENNESSEE, Rutherford County, Murfreesboro vicinity, Boxwood, Old Salem Pk. (05/05/88)

The following properties were removed from the National Register effective as follows:

OREGON, <u>Jackson County</u>, Medford vicinity, <u>Antelope Creek Covered Bridge (Oregon Covered Bridges</u> TR), Antelope Rd. (04/18/88)

WASHINGTON, Grays Harbor County, Taholah, Chow Chow Bridge Historic Bridges/Tunnels in Washington State TR), Over the Quinault River (04/25/88)

The following property appeared erroneously on the list dated April 29, 1988 and should read as follows:

MARYLAND, Montgomery County, Derwood vicinity, Ridge, The, 19000 Muncaster Rd. (04/05/88)



# TAKE PROPEN AMERICA

### NATIONAL PARK SERVICE

P.O. BOX 37127 WASHINGTON, D.C. 20013-7127

MAY 2 0 1988

The Director of the National Park Service is pleased to inform you that the following properties have been entered in the National Register of Historic Places beginning May 08, 1988 and ending May 14, 1988. For further information call (202) 343-9552.

STATE, County, Vicinity, Property, Address, (Date Listed)

ARIZONA, Graham County, Safford, Oddfellows Home (Safford MRA), 808 Eighth Ave. (05/12/88) ARIZONA, Graham County, Safford, Woman's Club (Safford MRA), 215 Main (05/12/88)

MISSOURI, Shannon County, Eminence vicinity, Owl's Bend Site (23SH10), (05/12/88)

PENNSYLVANIA, Indiana County, Blairsville, St. Peter's Episcopal Church and Rectory, 36--38 W. Campbell St. (05/09/88)

PENNSYLVANIA, Lackawanna County, Scranton, First Church of Christ-Scientist, 520 Vine St. (05/09/88)

PENNSYLVANIA, Lehigh County, Bethlehem, Mount Airy Historic District, Roughly Prospect Ave. between Fifteenth and Eighth Aves. (05/09/88)

PENNSYLVANIA, Northampton County, Bethlehem, Pembroke Village Historic District, Roughly bounded by Radclyffe St., Carlisle St., Stefko Blvd., Arcadia St. and Minsi Trail (05/09/88)

WYOMING, Sweetwater County, Reliance, Reliance School and Gymnasium, 1321 Main St. (05/13/88)

The following properties were also entered in the National Register but were excluded from a previous notice:

OHIO, Athens County (also in Hocking County), Logan to Nelsonville, Hocking Valley Railway Historic District, Roughly between Bridge #494 in Logan and Bridge #629 in Nelsonville (05/05/88)
OHIO, Summit County, Northfield vicinity, Wolcott House, 56 E. Twinsburg Rd. (05/05/88)

TENNESSEE, Lewis County, Napier Furnaces Historic District (40LS14) (Iron Industry on the Western Highland Rim 1790s—1920s MPS), (05/04/88)

TENNESSEE, Lewis County, Steele's Iron Works (40LS15) (Iron Industry on the Western Highland Rim 1790s-1920s MPS) (05/04/88)



### NATIONAL PARK SERVICE

P.O. BOX 37127 WASHINGTON, D.C. 20013-7127



MAY 2 7 1988

The Director of the National Park Service is pleased to inform you that the following properties have been entered in the National Register of Historic Places beginning May 15, 1988 and ending May 21, 1988. For further information call (202) 343-9552.

STATE. County, Vicinity, Property, Address, (Date Listed)

ALASKA, Juneau County, Juneau vicinity, Twin Glacier Camp, Along the Taku River (05/20/88)

ARKANSAS, Sebastian County, Fort Smith, Shaw, Tillman, House, 500 S. Nineteenth St. (05/16/88) ARKANSAS, Pulaski County, Little Rock, Governor's Mansion Historic District (Boundary Increase), Roughly bounded by Louisiana St., Twenty-Third St. and Roosevelt Rd., Chester and State Sts., and Thirteenth and Twelfth Sts. (05/19/88)

CALIFORNIA, Contra Costa County, Concord, Galindo, Don Francisco, House, 1721 Amador Ave. (05/20/88)

CALIFORNIA, Orange County, San Juan Capistrano, Esslinger Building, 31866 Camino Capistrano (05/16/88)

CALIFORNIA, San Diego County, San Diego, San Diego Civic Center, 1600 Pacific Hwy. (05/16/88) CALIFORNIA, San Joaquin County, Lodi, Woman's Club of Lodi, 325 W. Pine St. (05/20/88) CALIFORNIA, Stanislaus County, Modesto, Wood, Walter B., House, 814 Twelfth St. (05/20/88)

GEORGIA, Carroll County, Bowden, Lovvorn, Dr. James L., House, 113 E. College St. (05/19/88) GEORGIA, Thomas County, Thomasville, Thomasville Depot, 420 W. Jackson St./US 319 (05/19/88)

ILLINOIS, Shelby County, Shelbyville, Tallman, Horace M., House, 816 W. Main (05/16/88)

MICHIGAN, Mason County, Ludington, Mason County Courthouse, 300 E. Ludington Ave. (05/19/88)

MINNESOTA, Beltrami County, Bemidji, Park, David, House, 1501 Birchmont Dr. (05/16/88)

MINNESOTA, Clearwater County, Bagley vicinity, Gran Evangelical Lutheran Church, CR 92 and CH 20 (05/19/88)

MINNESOTA, Martin County, Fairmont, First Church of Christ Scientist, 222 Blue Earth Ave., E. (05/19/88)

NEVADA, Clark County, Las Vegas, Las Vegas Grammar School, 400 Las Vegas Blvd. S (05/20/88)

NEW JERSEY, Hunterdon County, Mt. Salem vicinity, Mount Salem Methodist Episcopal Church, CR 579 (05/19/88)

NEW MEXICO, Grant County, Dwyer vicinity, Andazola, Trinidad, House (Mimbres Valley MRA), SE of NM 61 and S of Eby Ranch Rd. (05/16/88)

NEW MEXICO, Grant County, Dwyer vicinity, Eby, Tom, Storage Building (Mimbres Valley MRA), W of NM 61 and N of Eby Ranch Rd. (05/16/88)

NEW MEXICO, Grant County, Dwyer vicinity, NAN Ranch (Mimbres Valley MRA), E of NM 61 (05/16/88)

- NEW MEXICO, Grant County, Dwyer vicinity, Trujillo, Maria J. and Juan, House (Mimbres Valley MRA), E of NM 61 and S of Eby Ranch Rd. (05/16/88)
- NEW MEXICO, Grant County, Mimbres vicinity, Huechling, Otto, House (Mimbres Valley MRA), E of NM 61 (05/16/88)
- NEW MEXICO, Grant County, Mimbres vicinity, Valencia, Ysabel, House (Mimbres Valley MRA), E of NM 61 (05/16/88)
- NEW MEXICO, Grant County, Mimbres vicinity, Wood, Dr. Granville, House (Mimbres Valley MRA), E of NM 61 (05/16/88)
- NEW MEXICO, Grant County, Mimbres, Hooks-Moore Store (Mimbres Valley MRA), NM 61 and Forest Rt. 73 (05/16/88)
- NEW MEXICO, Grant County, Mimbres, Mimbres School (Mimbres Valley MRA), E of NM 61 and Forest Rt. 73 (05/16/88)
- NEW MEXICO, Grant County, Mimbres, Redding, William, House (Mimbres Valley MRA), Off NM 61 (05/16/88)
- NEW MEXICO, Grant County, Mimbres, Sibole, George, Store (Mimbres Valley MRA), E of NM 61, N of Forest Rt. 73 (05/16/88)
- NEW MEXICO, Grant County, San Juan vicinity, Valencia, Jesus, House (Mimbres Valley MRA), E of NM 61 (05/16/88)
- NEW MEXICO, Grant County, San Juan, San Juan Historic District (Mimbres Valley MRA), 2261-2291 NM 61 (05/16/88)
- NEW MEXICO, Grant County, San Lorenzo vicinity, Acklin Store (Mimbres Valley MRA), N of NM 90 of NM 61 (05/16/88)
- NEW MEXICO, Grant County, San Lorenzo vicinity, Grijalva, Luciana B., House (Mimbres Valley MRA), E of NM 61 (05/16/88)
- NEW MEXICO, Grant County, San Lorenzo vicinity, Menard—Galaz House (Mimbres Valley MRA), W of NM 90 (05/16/88)
- NEW MEXICO, Grant County, San Lorenzo vicinity, Portillo, Mauricio, House (Mimbres Valley MRA), E of NM 61 1 mi. S of NM 90 (05/16/88)
- NEW MEXICO, Grant County, San Lorenzo vicinity, Torres, Antonio, House (Mimbres Valley MRA), N of NM 90 W of Mimbres River bridge (05/16/88)
- NEW MEXICO, Grant County, San Lorenzo, San Lorenzo Historic District (Mimbres Valley MRA), Roughly Galaz St. between C and H Sts. (05/16/88)
- NEW MEXICO, Grant County, Sherman vicinity, Perrault, George O., House (Mimbres Valley MRA), E of NM 61 1.7 mi. N of Mimbres Hot Springs Canyon Rd. (05/16/88)
- NEW MEXICO, Grant County, Sherman vicinity, San Juan Teacherage (Mimbres Valley MRA), W of NM 61 1.7 mi. N of Mimbres Hot Springs Canyon Rd. (05/16/88)
- NEW MEXICO, McKinley County, Gallup, Chief Theater (Downtown Gallup MRA), 228 W. Coal Ave. (05/16/88)
- NEW MEXICO, McKinley County, Gallup, El Morro Theater (Downtown Gallup MRA), 205-209 W. Coal Ave. (05/16/88)
- NEW MEXICO, McKinley County, Gallup, Grand Hotel (Downtown Gallup MRA), 306 W. Coal Ave. (05/16/88)
- NEW MEXICO, McKinley County, Gallup, Harvey Hotel (Downtown Gallup MRA), 408 W. Coal Ave. (05/16/88)
- NEW MEXICO, McKinley County, Gallup, Palace Hotel (Downtown Gallup MRA), 236 W. Sixty-six Ave. (05/16/88)
- NEW MEXICO, McKinley County, Gallup, US Post Office (Downtown Gallup MRA), 201 S. First St. (05/16/88)
- NEW MEXICO, Sierra County, Horse Island Site (LA48996) (Prehistoric Adaptations along the Rio Grande Drainage, Sierra County, New Mexico TR), (05/16/88)

NEW MEXICO, Sierra County, Kettle Top Butte Site (LA48995) (Prehistoric Adaptations along the Rio Grande Drainage, Sierra County, New Mexico TR), (05/16/88)

NEW MEXICO, Sierra County, Monticello Point Archeological District (Prehistoric Adaptations along the Rio Grande Drainage, Sierra County, New Mexico TR), (05/16/88)

NEW YORK, <u>Jefferson County</u>, Alexandria, <u>Densmore Methodist Church of the Thousand Islands</u>, Rt. 100 at Densmore Bay (05/19/88)

NEW YORK, Oswego County, Oswego, Oswego Armory, 265 W. First St. (05/19/88)

NEW YORK, Rensselaer County, Troy, Northern River Street Historic District, 403-429 and 420-430 River St. (05/19/88)

NEW YORK, Rockland County, Ramapo, Torne Brook Farm, Torne Brook Rd. (05/19/88)

SOUTH DAKOTA, <u>Lawrence County</u>, Spearfish, <u>Dickey</u>, <u>Walter</u>, <u>House</u>, 815 State St. (05/16/88) SOUTH DAKOTA, <u>Lawrence County</u>, Spearfish, <u>Kroll Meat Market and Slaughterhouse</u>, Spearfish City Park (05/20/88)

SOUTH DAKOTA, <u>Lawrence County</u>, Spearfish, <u>Mail Building</u>, The, 731 Main St. (05/16/88) SOUTH DAKOTA, <u>Lawrence County</u>, Spearfish, <u>Spearfish Filling Station</u>, 706 Main St. (05/16/88)

WASHINGTON, Clallam County, Dungeness, <u>Dungeness School (Rural Public Schools in Washington</u> From Early Settlement to 1945 MPS), 657 Towne Rd. (05/19/88)

WASHINGTON, Douglas County, Waterville, Downtown Waterville Historic District, Locust and Chelan Sts. (05/19/88)

WASHINGTON, King County, Seattle, Adams School, 2637 N.W. Sixty-Second St. (05/19/88)

WASHINGTON, Lewis County, Centralia, Centralia Union Depot, 210 Railroad St. (05/19/88)

WASHINGTON, Pacific County, Seaview, Schulderman, Peter, House, Thirty-Seventh and K Sts. (05/19/88)

WASHINGTON, Pacific County, South Bend, Lumber Exchange Building, Robert Bush Dr./US 101 and Willapa Ave. (05/19/88)

WASHINGTON, Spokane County, Spokane, Coolidge—Rising House, W. 1405 Ninth Ave. (05/19/88) WASHINGTON, Yakima County, Toppenish, Yakima Indian Agency Building, 1 S. Elm (05/19/88)

Confirmation has been approved on the following listed property:

SOUTH CAROLINA, Greenwood County, Ninety Six National Historic Site, (05/12/88)



### NATIONAL PARK SERVICE

P.O. BOX 37127 WASHINGTON, D.C. 20013-7127

JUN -3 1988

The Director of the National Park Service is pleased to inform you that the following properties have been entered in the National Register of Historic Places beginning May 22, 1988 and ending May 28, 1988. For further information call (202) 343-9552.

STATE, County, Vicinity, Property, Address, (Date Listed)

ALABAMA, Mobile County, Mt. Vernon vicinity, Mount Vernon Arsenal—Searcy Hospital Complex, Coy Smith Hwy. 1/2 mi. W of AL 43 (05/26/88)

ARIZONA, Maricopa County, New River, Sun-Up Ranch, W. Frontage Rd. off Black Canyon Hwy./I-17 (05/23/88)

CALIFORNIA, Contra Costa County, Port Costa, Port Costa School Plaza El Hambre (05/25/88) CALIFORNIA, San Joaquin County, Stockton, Cole's Five Cypress Farm, 11221 E. Eight Mile Rd. (05/25/88)

CONNECTICUT, Fairfield County, Norwalk vicinity, Haviland and Elizabeth Streets—Hanford Place Historic District, Roughly bounded by Haviland, Day Sts., Hanford Pl., and S. Main St. (05/26/88) CONNECTICUT, Hartford County, Southington, Meriden Avenue—Oakland Road Historic District, Roughly Oakland Rd. between Meriden and Berlin Aves., and Meriden Ave. between Oakland Rd. and Delhunty Dr. (05/25/88)

GEORGIA, Richmond County, Augusta, Engine Company Number One, 452 Ellis St. (05/25/88) GEORGIA, Rockdale County, Conyers, Conyers Commercial Historic District, Roughly bounded by N. Main St., Warehouse St., GA RR, and Center St. (05/24/88)

KENTUCKY, Franklin County, Bridgeport vicinity, Julian Farm, S side US 60 (05/26/88)
KENTUCKY, Nelson County, Bardstown vicinity, Culpeper, N side of Springfield Rd./US 150 (05/26/88)

MASSACHUSETTS, Middlesex County (also in Worcester County), Cedar Swamp Archeological District, (05/23/88)

MINNESOTA, Beltrami County, Bemidji, Beltrami County Courthouse, Beltrami Ave. and Sixth St. (05/26/88)

MINNESOTA, Beltrami County, Bemidji, Great Northern Depot, Minnesota Ave. (05/26/88)

MISSOURI, St. Louis County (also in the City of St. Louis), Clayton and St. Louis, Wydown—Forsyth District, Roughly bounded by Forsyth, Skinker Blvd., Fauquier and Wydown Terrace Dr., and University Ln. (05/23/88)

MISSOURI, Washington County, Potosi vicinity, Cresswell, George, Furnace, MO F (05/23/88)

NEW JERSEY, Middlesex County, New Brunswick, King Block, 316-324 Memorial Pkwy. (05/26/88)

NEW YORK, Allegany County, Cuba, South Street Historic District, 17, 19-89 South St. (05/26/88)

OHIO, Cuyahoga County, Cleveland, East Eighty-Ninth Street Historic District, E. Eighty-Ninth St. roughly between Chester and Hough Aves. (05/26/88)

OHIO, Cuyahoga County, Cleveland, Notre Dame Academy, 1325 Ansel Rd. (05/26/88)

OHIO, Cuyahoga County, Cleveland, Quad Hill, 7500 Euclid Ave. (05/26/88)

OHIO, Franklin County, Hilliard, Merryman, Dr. James, House, 5232 Norwich St. (05/26/88)

OHIO, Franklin County, Hilliard, Odd Fellows Hall, 4065 Main St. (05/26/88)

OHIO, Montgomery County, Dayton, Schriber, Hyman, Building, 306-308 Washington St. (05/26/88)

SOUTH DAKOTA, Brown County, Aberdeen, Aberdeen Commercial Historic District, 1--523 S. Main St. (05/23/88)

The following properties were also entered in the National Register but were excluded from a previous notice:

RHODE ISLAND, Providence County, Foster, Moosup Valley Historic District (Foster MPS), Roughly bounded by Harrington, Johnson, Moosup Valley and Barb Hill, and Cucumber Hill Rds. (05/11/88)

WYOMING, Laramie County, Cheyenne, Downtown Cheyenne Historic District (Boundary Increase), Roughly bounded by Nineteenth St., Capital Ave., Seventeenth St., and Carey Ave. (05/20/88)

The following property has been removed from the National Register of Historic Places effective as follows:

NEW YORK, Eric County, Buffalo, 17-21 Emerson Place Row (Masten Neighborhood Rows TR), 17-21 Emerson Pl. (05/20/88)

The Cover has been excepted for the following MPS nomination:

SOUTH CAROLINA, Georgetown County, Georgetown County Rice Culture c. 1750-1910 MPS, (05/05/88)



### NATIONAL PARK SERVICE

P.O. BOX 37127 WASHINGTON, D.C. 20013-7127

JUN 1 0 1988

The Director of the National Park Service is pleased to inform you that the following properties have been entered in the National Register of Historic Places beginning May 29, 1988 and ending June 4, 1988. For further information call (202) 343-9552.

STATE, County, Vicinity, Property, Address, (Date Listed)

GEORGIA, Echols County, Statenville, Statenville Consolidated School, GA 94 (06/01/88) GEORGIA, Rabun County, Tallulah Falls, Tallulah Falls Depot, US 441 (05/31/88)

GUAM, Talofofo, Aratama Maru, Talofofo Bay (06/02/88)

KENTUCKY, Fayette County, Lexington, Lexington Dry Goods Company Building, 249-251 E. Main St. (05/31/88)

KENTUCKY, Jefferson County, Louisville, Savoy Historic District (Market and Jefferson Streets MRA), 209-221 W. Jefferson St. (06/01/88)

MISSOURI, Johnson County, Chilhowee, Chilhowee Historic District, Roughly Walnut and Main Sts. (06/02/88)

NEW YORK, Nassau County, East Island vicinity, Shell House, The, 26 Westland Dr. (06/02/88) NEW YORK, Suffolk County, Lloyd Harbor, Fort Hill Estate, Fort Hill Dr. (06/02/88)

NORTH CAROLINA, Cabarrus County, Midland vicinity, Green, John Bunyan, Farm, SR1114.5 mi. E of SR 1178 (06/02/88)

VERMONT, Rutland County, Poultney, Poultney Main Street Historic District, Roughly Main St., E. Main St., Depot St. Knapp Ave., Beaman St., Grove St., Maple Ave., and College Ave. (06/02/88) VERMONT, Windsor County, Hartland, Damon Hall, US 5 and VT 12 (06/02/88)

WISCONSIN, Milwaukee County, Milwaukee, Knickerbocker Hotel, 1028 E. Juneau Ave. (06/02/88) WISCONSIN, St. Croix County, New Richmond, Bell, Marcus Sears, Farm (New Richmond MRA) 1100 Heritage Dr. (05/31/88)

WISCONSIN, St. Croix County, New Richmond, Bernd, William J., House (New Richmond MRA) 210 Second St., E. (05/31/88)

WISCONSIN, St. Croix County, New Richmond, Bernd, William J., House (New Richmond MRA) 143 Arch Ave., N. (05/31/88)

WISCONSIN, St. Croix County, New Richmond, Epley, Dr., Frank W., Office (New Richmond MRA) 137 Third St., E. (05/31/88)

WISCONSIN, St. Croix County, New Richmond, First English Lutheran Church (New Richmond MRA) 354 Third St., N. (05/31/88)

WISCONSIN, St. Croix County, New Richmond, Glover, Ezra Jr., House (New Richmond MRA) 415 Second St. E. (05/31/88)

WISCONSIN, St. Croix County, New Richmond, Kell, William H., House (New Richmond MRA) 215 Green Ave., S. (05/31/88)

WISCONSIN, St. Croix County, New Richmond, Mielke, Joseph, House (New Richmond MRA) 326 Second St., W. (05/31/88)

WISCONSIN, St. Croix County, New Richmond, New Richmond News Building (New Richmond MRA) 145 Second St., W. (05/31/88)

WISCONSIN, St. Croix County, New Richmond, New Richmond Roller Mills Co. (New Richmond MRA) 201 Knowles Ave., N. (05/31/88)

WISCONSIN, St. Croix County, New Richmond, New Richmond West Side Historic District (New Richmond MRA) Roughly bounded by Willow River, Minnesota Ave., W. Second St., S. Washington Ave. (05/31/88)

WISCONSIN, St. Croix County, New Richmond, Soo Line Depot (New Richmond MRA) 120 High St. (05/31/88)

WISCONSIN, St. Croix County, New Richmond, Thompson, Erick J., House (New Richmond MRA) 350 Second St., W (05/31/88)

The following properties were also entered in the National Register but were excluded from a previous notice:

MICHIGAN, Ingham County, Lansing, Franklin Avenue Presbyterian Church, 108 W. Grand River Ave. (05/27/88)

SOUTH DAKOTA, Brown County, Brown's Post (19th Century South Dakota Trading Posts MPS) (05/27/88)

SOUTH DAKOTA, Brown County, Campbell, Colin, Post (19th Century South Dakota Trading Posts MPS) (05/27/88)

SOUTH DAKOTA, Brown County, Robar Trading Post (19th Century South Dakota Trading Posts MPS) (05/27/88)

SOUTH DAKOTA, Deuel County, Gary, South Dakota School for the Blind, Coteau and Third Sts. (05/26/88)

The following properties were removed from the National Register of Historic Places effective as follows:

MISSISSIPPI, Marshall County, Holly Springs, Malone House (Holly Springs MRA), 197 W. College Ave. (05/25/88)

TENNESSEE, Hamilton County, Chattanooga, News-Pound Building (R. H. Hunt Buildings in Hamilton County TR), E. Eleventh St. (05/23/88)

The Cover has been accepted for the following MRA nomination:

KENTUCKY, Jefferson County, Louisville, Market and Jefferson Streets MRA, (06/01/88)

Additional information has been accepted for the cover of the following MPS nomination:

TENNESSEE, Montgomery County, Iron Industry on the Western Highland Rim 1790s—1920s MPS, (06/01/88)

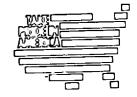
Confirmation has been approved for the following listed property:

UTAH, Box Elder County, Golden Spike National Historic Site, (02/18/88)

Additional information has been accepted for the following property:

UTAH, Box Elder County, Golden Spike National Historic Site, (05/23/88)





### NATIONAL PARK SERVICE

P.O. BOX 37127 WASHINGTON, D.C. 20013-7127

JUN 17 1988

The Director of the National Park Service is pleased to inform you that the following properties have been entered in the National Register of Historic Places beginning June 5, 1988 and ending June 11, 1988. For further information call (202) 343-9552.

STATE, County, Vicinity, Property, Address, (Date Listed)

COLORADO, Grand County, Fraser, Cozens Ranch House, CO 40 1 1/2 mi. S of Fraser (06/09/88)

CONNECTICUT, New Haven County, Waterbury, Overlook Historic District, Roughly bounded by Hecla St., Farmington and Columbia Blvd., Cables Ave. and Clowes Terr., Lincoln and Fiske Sts. (06/07/88) CONNECTICUT, New London County, Stonington, Mechanic Street Historic District, Roughly bounded by W. Broad St., Pawcatuck River, Cedar St., and Courtland St. (06/07/88)

FLORIDA, Broward County, Oakland Park, Oakland Park Elementary School, 936 N.E. Thirty-third St. (06/09/88)

GEORGIA, Fulton County, Atlanta, Villa Lamar (West Paces Ferry Road MRA), 801 W. Paces Ferry Rd. (06/08/88)

MASSACHUSETTS, Essex County, Amesbury, Lowell's Boat Shop, 459 Main St. (06/09/88)

MASSACHUSETTS, Essex County, Peabody, Moore—Hill House, 82 Franklin St. (06/09/88)

MASSACHUSETTS, Hampden County, Palmer, Union Station, Depot St. (06/09/88)

MASSACHUSETTS, Worcestor County, Worcestor, Holy Name of Jesus Complex (Worcester MRA), Illinois St. (06/09/88)

NEW JERSEY, Atlantic County, Folsom Borough, <u>Jacobus Evangelical Lutheran Church</u>, Mays Landing Rd. and NJ 54 (06/09/88)

NEW JERSEY, Atlantic County, Ventnor, Stafford, John, Historic District, Roughly bounded by Atlantic Ave., Vassar Ave., Boardwalk, and Austin Ave. (06/09/88)

NEW JERSEY, Mercer County, Eldridge Park vicinity, Smith—Ribsam House, 45 Pine Knoll Dr. (06/09/88)

NEW YORK, Oswego County, Fulton vicinity, Van Buren, David, House, Van Buren Dr., W end at the Oswego River (06/09/88)

NEW YORK, Rensselaer County, Eagle Mills, Garfield School, NY 2 and Moonlawn Rd. (06/09/88)

NEW YORK, Suffolk County, Stony Brook vicinity, Hawkins Homestead, 165 Christian Ave. (06/09/88)

NEW YORK, Ulster County, Stone Ridge, Main Street Historic District, US 209 (06/07/88)

NORTH CAROLINA, Camden County, South Mills, (also in Chesapeake County, VIRGINIA), Dismal Swamp Canal (Dismal Swamp Canal and Associated Development, Southeast Virginia and Northeast North Carolina MPS), Runs between Chesapeake, VA and South Mills, NC (06/06/88)

NORTH CAROLINA, Haywood County, Waynesville, Masonic Hall, 114 Church St. (06/09/88)

NORTH CAROLINA, Jackson County (also in Transylvania County), Lake Toxaway vicinity, Backus,

NORTH CAROLINA, <u>Jackson County</u> (also in <u>Transylvania County</u>), Lake Toxaway vicinity, <u>Backus</u>, <u>E.M. Lodge</u>, Cold Mountain Gap Rd. (06/09/88)

NORTH CAROLINA, Person County, Roxboro vicinity, Holloway-Jones-Day House, US 501 and SR 1322 (06/09/88)

OHIO, Cuyahoga County, Cleveland, Olney, Charles, House and Gallery, 2241-2255 W. Fourteenth St. (06/06/88)

OHIO, Franklin County, Hilliard, Winterringer Building and House, 5344 Center St. (06/09/88) OHIO, Stark County, Canton, Frances Apartment Building, 534 Cleveland Ave., S.W. (06/07/88)

WEST VIRGINIA, Kanawha County, Charleston, Charleston City Hall, Court and Virginia Sts. (06/06/88)

WEST VIRGINIA, Wetzel County, New Martinsville, North Street Historic District, North St. between Florida and the railroad tracks (06/07/88)

The following properties were also entered in the National Register but were excluded from a previous notice:

CONNECTICUT, New Haven County, North Haven, Pines Bridge Historic District, 3-17 Bishop St., 70-99 Old Broadway, 2-10 Philip Pl., 9-56 State St. (05/27/88)

VIRGINIA, Norfolk (Independent City), Kenmure, 420 W. Bute St. (06/01/88)

The following property was removed from the National Register of Historic Places effective as follows:

TENNESSEE, Grundy County, Tracy City, Miner's Hall (Grundy County MRA), Jasper Rd. (05/23/88)

The following properties have been designated National Historic Landmarks effective as follows:

CALIFORNIA, San Francisco, <u>ALMA (Scow Schooner)</u>, Golden Gate National Recreation Area (06/07/88) NHL

FLORIDA, Hillsborough County, Tampa, El Centro Espanol de Tampa, (06/03/88) NHL

ILLINOIS, Rock Island, Rock Island Arsenal, (06/07/88) NHL

MARYLAND, Carroll County, Westminster, Chambers, Whittaker, Farm, (05/17/88) NHL MARYLAND, Baltimore, USCGC TANEY, (06/07/88) NHL

MISSISSIPPI, Natchez, Monmouth, (06/07/88) NHL

MONTANA, Blaine County, Chief Joseph Battleground of the Bear's Paw, (06/07/88) NHL

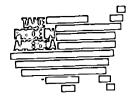
NORTH CAROLINA, Greensboro, Blandwood, (06/07/88) NHL

SOUTH CAROLINA, Stateburg, Borough House, (06/07/88) NHL

VIRGINIA, Madison County, Shenandoah National Park, Camp Hoover, (06/07/88) NHL VIRGINIA, Richmond, Virginia Governor's Mansion, (06/07/88) NHL

WEST VIRGINIA, Elkins, Elkins, Sen. Stephen Benton, House (Halliehurst), (06/07/88) NHL





### NATIONAL PARK SERVICE

P.O. BOX 37127 WASHINGTON, D.C. 20013-7127

JUN 2 4 1988

The Director of the National Park Service is pleased to inform you that the following properties have been entered in the National Register of Historic Places beginning June 12, 1988 and ending June 18, 1988. For further information call (202) 343-9552.

STATE, County, Vicinity, Property, Address, (Date Listed)

ARKANSAS, Saline County, Bauxite vicinity, Rucker House, AR 183 and Gibbons Rd. (06/16/88)

COLORADO, Cheyenne County, Cheyenne Wells, Cheyenne County Jail, 85 W. Second St. (06/16/88) COLORADO, Denver County, Denver, Peters Paper Company Warehouse, 1625—1631 Wazee St. (06/16/88)

CONNECTICUT, Hartford County, Granby, Holcomb, Judah, House, 257 N. Granby Rd. (06/16/88) CONNECTICUT, New Haven County, Madison, Meigs—Bishop House, 45 Wall St. (06/16/88)

DISTRICT OF COLUMBIA, Washington, Chesapeake and Potomac Telephone Company, Old Main Building, 722 Twelfth St., NW (06/13/88)

GEORGIA, Jackson County, Commerce, Hardman, Governor L. G., House, 208 Elm St. (06/16/88)

HAWAII, Honolulu County, Necker Island Archeological District (06/13/88) HAWAII, Honolulu County, Nihoa Island Archeological District (06/13/88)

MARYLAND, <u>Frederick County</u>, Frederick, <u>Frederick Historic District (Boundary Increase)</u>, Roughly bounded by Thirteenth, East and Wisner, South and Madison Sts., W. College Terr. and Rosemont and Trail Aves. (06/13/88)

NEW HAMPSHIRE, Chesire County, Hinsdale, Todd Block, 27-31 Main St. (06/14/88)

NEW HAMPSHIRE, Merrimack County, Concord, New Hampshire Savings Bank Building, 97 N. Main St. (06/14/88)

NEW HAMPSHIRE, Rockingham County, Exeter, Gilman, Major John, House, 25 Cass St. (06/14/88)

NEW MEXICO, Grant County, Dwyer vicinity, Baca, Ramon, House (Mimbres Valley MRA), SE of NM 61 (06/17/88)

NEW MEXICO, Grant County, Dwyer vicinity, Soliz-Baca House (Mimbres Valley MRA), SE of NM 61 and S of Eby Ranch Rd. (06/17/88)

OHIO, Montgomery County, Dayton, South Park Historic District (Boundary Increase), Roughly bounded by Wayne, Wyoming, Nathan, Oak, Alberta, and Blaine (06/16/88)

PUERTO RICO, Caguas County, Caguas, Benitez, Gautier, High School, Calle Gautier Benitez and Calle Cristobal Colon (06/15/88)

PUERTO RICO, Caguas County, Caguas, Logia Union y Amparo No. 44, Calle Acosta No. 39 (06/15/88) PUERTO RICO, Mayaguez County, Mayaguez, Gomez Residencia, Mendez Vigo No. 60 (06/15/88)

SOUTH CAROLINA, Lancaster County, Lancaster vicinity, Wade--Beckham House, SC 200 (06/17/88)

TENNESSEE, Hickman County, New Aetna Furnace Historic District (40 HI149) (Iron Industry on the Western Highland Rim 1790s-1920s MPS) (06/13/88)

VIRGINIA, Prince William County, Buckland, Buckland Historic District, 7980--8205 Buckland Mill Rd. and 16206, 16208, 16210 and 16211 Lee Hwy. (06/17/88)

VIRGINIA, Virginia Beach (Independent City), de Witt Cottage, 1106 Atlantic Ave. (06/16/88)

WASHINGTON, Adams County, Othello, Denver and Rio Grande Western Railroad Business Car No. 101, Bruce and Lee Rds. (06/16/88)

WASHINGTON, Douglas County, Waterville, Canton, William J., House, 305 W. Ash St. (06/16/88) WASHINGTON, King County, Mercer Island, Lakeview School (Rural Public Schools in Washington From Early Settlement to 1945 MPS), Island Crest Way and S.E. Sixty-eighth St. (06/16/88) WASHINGTON, King County, Seattle, Pioneer Square--Skid Road Historic District (Boundary Increase), 500 blk of First Ave., S. (06/16/88)

WISCONSIN, Asland County, Morty Site (47AS40) (06/13/88) WISCONSIN, Dane County, Middleton, First Lutheran Church, Pleasant View Rd. at Old Sauk Rd. (06/16/88)

The following properties were also entered in the National Register but were excluded from a previous notice:

OHIO, Scioto County, South Webster, Tripp-Bauer Building, 51--53 N. Jackson St. (06/09/88)

PUERTO RICO, Arecibo County, Arecibo, Calle Gonzalo Marin No. 61, Calle Gonzalo Marin No. 61 (06/09/88)

PUERTO RICO, Ponce County, Ponce, Nebot, Zaldo de, Residencia, Calle Marina No. 27 (06/09/88)

PUERTO RICO, Ponce County, Ponce, Salazar-Candal House, Calle Isabel No. 53 (06/09/88)

PUERTO RICO, Yauco County, Yauco, Casa Agostini, Calle San Rafael (06/09/88)
PUERTO RICO, Yauco County, Yauco, Logia Masonica Hijos de la Luz, Avenida Jose C. Barbosa (06/09/88)

PUERTO RICO, Yauco County, Yauco, Teatro Ideal, Calle Comerio (06/09/88)

The name of the Crouch, John P., House (McKinney MPS), has been changed. The new name should read:

TEXAS, Collin County, McKinney, Goodner, Jim B., House (McKinney MPS), 302 S. Tennessee

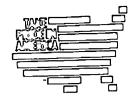
Confirmation has been approved on the following listed property:

TEXAS, Bexar County, San Antonio, San Antonio Missions National Historical Park, 727 E. Durango (06/15/88)

Multiple Resource Areas are identified by MRA Multiple Property Submissions are identified by MPS Thematic Resources are identified by TR NHL designates a National Historic Landmark



## United States Department of the Interior



### NATIONAL PARK SERVICE

P.O. BOX 37127 WASHINGTON, D.C. 20013-7127

JUL | 1988

The Director of the National Park Service is pleased to inform you that the following properties have been entered in the National Register of Historic Places beginning June 19, 1988 and ending June 25, 1988. For further information call (202) 343-9552.

STATE, County, Vicinity, Property, Address, (Date Listed)

ALASKA, Kenai Peninsula Borough, Seward, Brown & Hawkins Store, 205, 207, 209 Fourth Ave. (06/23/88)

CALIFORNIA, Butte County, Chico vicinity, Honey Run Covered Bridge, Honey Run Humbug Rd. (06/23/88)

CALIFORNIA, Contra Costa County, Richmond, Ford Motor Company Assembly Plant, 1414—1422 Harbour Way, S. (06/23/88)

CALIFORNIA, Los Angeles County, Los Angeles, Machell-Seaman House, 2341 Scarff St. (06/23/88) CALIFORNIA, San Bernardino County, Colton, Carnegie Public Library Building, 380 N. La Cadena Dr. (06/23/88)

CALIFORNIA, San Luis Obispo County, San Luis Obispo, Pacific Coast Railway Company Grain Warehouse, 65 Higuera St. (06/23/88)

CALIFORNIA, Santa Clara County, Gilroy, Gilroy Free Library, 195 Fifth St. (06/23/88)

CALIFORNIA, Sonoma County, Petaluma, Free Public Library of Petaluma, 20 Fourth St. (06/23/88)

IOWA, Wright County, Clarion, Burlington, Cedar Rapids and Northern Railroad Passenger Station, 302 S. Main (06/23/88)

KENTUCKY, Bourbon County, Paris, Duncan Avenue Historic District, Duncan, Stoner, Vine, and Massie Sts. (06/23/88)

KENTUCKY, McCracken County, Paducah, Lincoln School, S. Eighth St., between Ohio and Tennessee Sts. (06/23/88)

LOUISIANA, Madison County, Tallulah, Kell House, 502 N. Mulberry St. (06/23/88) LOUISIANA, Union County, Farmerville, Stein, Daniel, House, 208 W. Bayou (06/23/88)

MAINE, Cumberland County, East Harpswell, East Harpswell Free Will Baptist Church, Cundys Harbor Rd. (06/23/88)

MAINE, <u>Cumberland County</u>, New Gloucester vicinity, <u>Universalist Meeting House</u>, ME 231, Intervale (06/23/88)

MAINE, Cumberland County, Yarmouth, Central Parish Church, 146 Main St. (06/23/88)

MAINE, Penobscot County, Bangor, Veazie, Jones P., House, 88 Fountain St. (06/23/88)

MAINE, Somerset County, Norridgewock, Eaton School, Jct. of Main St. and Mercer Rd. (06/23/88)

MAINE, Washington County, Addison vicinity, Indian River Baptist Church, ME 187, Indian River (06/23/88)

MASSACHUSETTS, Bershire County, Sheffield, Sheffield Plain Historic District, Roughly one-half mile of US 7, S from Cook Rd. (06/23/88)

MASSACHUSETTS, Middlesex County, Melrose, Melrose Public Library, 63 W. Emerson St. (06/23/88) MASSACHUSETTS, Suffolk County, Boston, Goodwin, Ozias, House, 7 Jackson Ave. (06/23/88)

MINNESOTA, St. Louis County, Ely vicinity, Burntside Lodge Historic District, Off CR 88 (06/23/88)

NEBRASKA, Buffalo County, Meisner, George, House, (06/23/88)

NEBRASKA, Chase County, Champion, Champion Mill, Mill St. and Second St. (06/23/88) NEBRASKA, Cherry County, Valentine vicinity, Bryan Bridge, US 20 (06/23/88)

NEW JERSEY, Atlantic County, Atlantic City, Barclay Court, 9-11 S. Pennsylvania Ave. (06/22/88) NEW JERSEY, Bergen County, Norwood, Church of the Holy Communion, Summit Ave. (06/23/88)

NEW MEXICO, Otero County, Alamogordo vicinity, White Sands National Monument Historic District, US 70/82 (06/23/88)

NEW YORK, Westchester County, Mount Kisco, St. Mark's Cemetery, E. Main St., corner of St. Mark's Pl. (06/23/88)

OREGON, Lane County, Springfield vicinity, Dorris Ranch, S. Second St. at Dorris Ave. (06/22/88)

PENNSYLVANIA, Adams County, Bermudian vicinity, Pond Mill Bridge (Highway Bridges Owned by the Commonwealth of Pennsylvania, Department of Transportation TR), LR 01009 over Bermudian Creek

PENNSYLVANIA, Adams County, Greenmount vicinity, Bridge in Cumberland Township (Highway Bridges Owned by the Commonwealth of Pennsylvania, Department of Transportation TR), LR 01002 over Marsh Creek (06/22/88)

PENNSYLVANIA, Allegheny County, Cochrans Mill vicinity, Bridge in Jefferson Borough (Highway Bridges Owned by the Commonwealth of Pennsylvania, Department of Transportation TR), Cochran Mill Rd. over Lick Run (06/22/88)

PENNSYLVANIA, Allegheny County, Glassport and McKeesport, Jerome Street Bridge (Highway Bridges Owned by the Commonwealth of Pennsylvania, Department of Transportation TR), Fifth Ave. over Youghiogheny River (06/22/88)

PENNSYLVANIA, Allegheny County, Glenshaw vicinity, Bridge in Shaler Township (Highway Bridges Owned by the Commonwealth of Pennsylvania, Department of Transportation TR), Birchfield Rd. over Pine Creek (06/22/88)

PENNSYLVANIA, Allegheny County, Millvale and Pittsburgh, Fortieth Street Bridge (Highway Bridges Owned by the Commonwealth of Pennsylvania, Department of Transportation TR), Fortieth St. over Allegheny River (06/22/88)

PENNSYLVANIA, Allegheny County, Pittsburgh, Liberty Bridge (Highway Bridges Owned by the Commonwealth of Pennsylvania, Department of Transportation TR), Over the Monongahela River (06/22/88)

PENNSYLVANIA, Armstrong County, Deanville vicinity, Bridge between Madison and Mahoning Townships (Highway Bridges Owned by the Commonwealth of Pennsylvania, Department of Transportation TR), LR 03178 over Mahoning Creek (06/22/88)

PENNSYLVANIA, Armstrong County, Seminole vicinity, Colwell Cut Viaduct (Highway Bridges Owned by the Commonwealth of Pennsylvania, Department of Transportation TR), LR 66 over Pittsburgh & Shawmut RR (06/22/88)

PENNSYLVANIA, Beaver County, Cannelton vicinity, Bridge in South Beaver Township (Highway Bridges Owned by the Commonwealth of Pennsylvania, Department of Transportation TR), Walts Mill Rd. over Little Beaver (06/22/88)

PENNSYLVANIA, Bedford County, Bedford, Bridge in Snake Spring Township (Highway Bridges Owned by the Commonwealth of Pennsylvania, Department of Transportation TR), TR 30 over Raystown branch of Juniata River (06/22/88)

- PENNSYLVANIA, Berks County, Barto vicinity, Barto Bridge (Highway Bridges Owned by the Commonwealth of Pennsylvania, Department of Transportation TR), LR 284 over trib. to Perkiomen Creek (06/22/88)
- PENNSYLVANIA, Berks County, Dauberville, Dauberville Bridge (Highway Bridges Owned by the Commonwealth of Pennsylvania, Department of Transportation TR), Belleman's Church Rd. over Schuylkill River (06/22/88)
- PENNSYLVANIA, Berks County, Morysville vicinity, Ironstone Bridge (Highway Bridges Owned by the Commonwealth of Pennsylvania, Department of Transportation TR), Farmington Ave. over Ironstone Creek (06/22/88)
- PENNSYLVANIA, Berks County, Reading, Lindbergh Viaduct (Highway Bridges Owned by the Commonwealth of Pennsylvania, Department of Transportation TR), US 422/Mineral Spring Rd. over Mineral Spring Creek (06/22/88)
- PENNSYLVANIA, Berks County, Sheridan vicinity, S Bridge (Highway Bridges Owned by the Commonwealth of Pennsylvania, Department of Transportation TR), L.R. 06024 over Tulpehocken Creek (06/22/88)
- PENNSYLVANIA, Berks County, Steinsville vicinity, Bridge in Albany Township (Highway Bridges Owned by the Commonwealth of Pennsylvania, Department of Transportation TR), LR 06173 over Maiden Creek (06/22/88)
- PENNSYLVANIA, Bradford County, Athens vicinity, Bridge in Athens Township (Highway Bridges Owned by the Commonwealth of Pennsylvania, Department of Transportation TR), LR 08081 over Susquehanna River (06/22/88)
- PENNSYLVANIA, Bucks County, Carversville vicinity, Bridge in Solebury Township (Highway Bridges Owned by the Commonwealth of Pennsylvania, Department of Transportation TR), Carversville Rd. over Paunacussing Creek (06/22/88)
- PENNSYLVANIA, <u>Bucks County</u>, Milford Square vicinity, <u>Campbell's Bridge (Highway Bridges Owned by the Commonwealth of Pennsylvania, Department of Transportation TR)</u>, Allentown Rd. over Unami Creek (06/22/88)
- PENNSYLVANIA, Bucks County, Newtown vicinity, Newtown Creek Bridge (Highway Bridges Owned by the Commonwealth of Pennsylvania, Department of Transportation TR), Richoro Rd. over Newtown Creek (06/22/88)
- PENNSYLVANIA, <u>Bucks County</u>, Point Pleasant, <u>Bridge in Tinicum Township</u> (Highway Bridges Owned by the Commonwealth of Pennsylvania, <u>Department of Transportation TR</u>), LR 920 over Pennsylvania Canal (06/22/88)
- PENNSYLVANIA, Bucks County, Scammells Corner vicinity, Bridge in Yardley Borough (Highway Bridges Owned by the Commonwealth of Pennsylvania, Department of Transportation TR), Reading Ave. over VanHorn Creek (06/22/88)
- PENNSYLVANIA, Bucks County, Wycombe vicinity, Bridge in Buckingham Township (Highway Bridges Owned by the Commonwealth of Pennsylvania, Department of Transportation TR), Forest Grove Rd. over Mill Creek (06/22/88)
- PENNSYLVANIA, Cambria County, Johnstown, Bridge in Johnstown City (Highway Bridges Owned by the Commonwealth of Pennsylvania, Department of Transportation TR), LR 525 spur over Stoney Creek (06/22/88)
- PENNSYLVANIA, Cambria County, Lilly, Lilly Bridge (Highway Bridges Owned by the Commonwealth of Pennsylvania, Department of Transportation TR), PA 53 over Burgoon Run (06/22/88)
- PENNSYLVANIA, Cambria County, Oil City vicinity, Bridge in Cassandra Borough (Highway Bridges Owned by the Commonwealth of Pennsylvania, Department of Transportation TR), PA 53 over Bens Creek (06/22/88)
- PENNSYLVANIA, Chester County (also in Montgomery County), Mont Clare vicinity, Black Rock Bridge (Highway Bridges Owned by the Commonwealth of Pennsylvania, Department of Transportation TR), TR 113 over Schuylkill River (06/22/88)

- PENNSYLVANIA, Chester County, Downington vicinity, County Bridge No. 124 (Highway Bridges Owned by the Commonwealth of Pennsylvania, Department of Transportation TR), Edge Hill Rd. over Beaver Creek (06/22/88)
- PENNSYLVANIA, Chester County, Landenberg, Bridge in New Garden Township (Highway Bridges Owned by the Commonwealth of Pennsylvania, Department of Transportation TR), Landenberg Rd. over White Clay Creek (06/22/88)
- PENNSYLVANIA, Chester County, Lenape vicinity, Lenape Bridge (Highway Bridges Owned by the Commonwealth of Pennsylvania, Department of Transportation TR), PA 52 over parking lot (06/22/88) PENNSYLVANIA, Chester County, Little Washington vicinity, Marshall's Bridge (Highway Bridges Owned by the Commonwealth of Pennsylvania, Department of Transportation TR), Marshall Rd. over Culbertson Run (06/22/88)
- PENNSYLVANIA, Chester County, Malvern vicinity, County Bridge No. 171 (Highway Bridges Owned by the Commonwealth of Pennsylvania, Department of Transportation TR), Cedar Hollow Rd. over Valley Creek (06/22/88)
- PENNSYLVANIA, Chester County, Mortonville, Bridge in East Fallowfield Township (Highway Bridges Owned by the Commonwealth of Pennsylvania, Department of Transportation TR), Strasburg Rd. over Mill Race (06/22/88)
- PENNSYLVANIA, Chester County, Port Kennedy vicinity, Bridge in Tredyffrin Township (Highway Bridges Owned by the Commonwealth of Pennsylvania, Department of Transportation TR), Gulph Rd. over Trout Run (06/22/88)
- PENNSYLVANIA, Chester County, Rock Run vicinity, County Bridge No. 101 (Highway Bridges Owned by the Commonwealth of Pennsylvania, Department of Transportation TR), Wagontown Rd. over Brandywine Creek (06/22/88)
- PENNSYLVANIA, Chester County, Steelville vicinity, Bridge in West Fallowfield Township (Highway Bridges Owned by the Commonwealth of Pennsylvania, Department of Transportation TR), Ross Fording Rd. over Octoraro Creek (06/22/88)
- PENNSYLVANIA, Chester County, Warwick vicinity, Brower's Bridge (Highway Bridges Owned by the Commonwealth of Pennsylvania, Department of Transportation TR), Mansion Rd. over French Creek (06/22/88)
- PENNSYLVANIA, Chester County, Westtown, County Bridge No. 148 (Highway Bridges Owned by the Commonwealth of Pennsylvania, Department of Transportation TR), PA 926 over Chester County (06/22/88)
- PENNSYLVANIA, Clearfield County, Bells Landing vicinity, Bridge in Greenwood Township (Highway Bridges Owned by the Commonwealth of Pennsylvania, Department of Transportation TR), LR 17026 over W branch of Susquehanna River (06/22/88)
- PENNSYLVANIA, Clearfield County, Curwensville vicinity, Hogback Bridge (Highway Bridges Owned by the Commonwealth of Pennsylvania, Department of Transportation TR), LR 869 over W branch of Susquehanna River (06/22/88)
- PENNSYLVANIA, Clearfield County, Westover, Bridge in Westover Borough (Highway Bridges Owned by the Commonwealth of Pennsylvania, Department of Transportation TR), LR 17003/TR 185 over Chest Creek (06/22/88)
- PENNSYLVANIA, Columbia County, Bendertown vicinity, Bridge in Fishing Creek Township (Highway Bridges Owned by the Commonwealth of Pennsylvania, Department of Transportation TR), LR 19078 over Little Pine Creek (06/22/88)
- PENNSYLVANIA, Crawford County, Atlantic vicinity, Bridge in East Fallowfield Township (Highway Bridges Owned by the Commonwealth of Pennsylvania, Department of Transportation TR), LR 20012 over Unger Run (06/22/88)

- PENNSYLVANIA, <u>Crawford County</u>, Cambridge Springs, <u>Cambridge Springs Bridge (Highway Bridges Owned by the Commonwealth of Pennsylvania, Department of Transportation TR)</u>, LR 84 spur B over French Creek (06/22/88)
- PENNSYLVANIA, <u>Crawford County</u>, Center Road Corners vicinity, <u>Bridge in West Mead Township</u> (<u>Highway Bridges Owned by the Commonwealth of Pennsylvania, Department of Transportation TR</u>), LR 20027 over French Creek (06/22/88)
- PENNSYLVANIA, Crawford County, Millers Station vicinity, Bridge in Rockdale Township (Highway Bridges Owned by the Commonwealth of Pennsylvania, Department of Transportation TR), LR 20076 over French Creek (06/22/88)
- PENNSYLVANIA, Crawford County, Titusville vicinity, Bridge in Oil Creek Township (Highway Bridges Owned by the Commonwealth of Pennsylvania, Department of Transportation TR), LR 20132 over Oil Creek (06/22/88)
- PENNSYLVANIA, Cumberland County (also in Dauphin County), Harrisburg, Market Street Bridge (Highway Bridges Owned by the Commonwealth of Pennsylvania, Department of Transportation TR), Market St./LR 34 over Susquehanna River (06/22/88)
- PENNSYLVANIA, <u>Dauphin County</u>, Edman vicinity, <u>Bridge in Lykens Township No. 1 (Highway Bridges Owned by the Commonwealth of Pennsylvania, Department of Transportation TR)</u>, LR 22001 over Pine Creek (06/22/88)
- PENNSYLVANIA, <u>Dauphin County</u>, Fearnot vicinity, <u>Bridge in Lykens Township No. 2 (Highway Bridges Owned by the Commonwealth of Pennsylvania, Department of Transportation TR)</u>, LR 22033 over trib. to Pine Creek (06/22/88)
- PENNSYLVANIA, <u>Dauphin County</u>, Harrisburg, <u>Soldiers and Sailors Memorial Bridge</u> (Highway Bridges Owned by the Commonwealth of Pennsylvania, <u>Department of Transportation TR</u>), LR 140/State St. over LR 139 Spur and Paxton Creek (06/22/88)
- PENNSYLVANIA, <u>Dauphin County</u>, Inglenook vicinity, <u>Bridge in Reed Township</u> (Highway Bridges Owned by the Commonwealth of Pennsylvania, Department of Transportation TR), LR 1/TR-147 over Powell's Creek (06/22/88)
- PENNSYLVANIA, <u>Delaware County</u>, Broomall vicinity, <u>Bridge in Radnor Township No. 1</u> (Highway Bridges Owned by the Commonwealth of Pennsylvania, <u>Department of Transportation TR</u>), Goshen Rd. over Darby Creek (06/22/88)
- PENNSYLVANIA, Delaware County, Chester, Second Street Bridge (Highway Bridges Owned by the Commonwealth of Pennsylvania, Department of Transportation TR), PA 291/Second St. over Chester Creek (06/22/88)
- PENNSYLVANIA, <u>Delaware County</u>, Ridley Park, <u>Bridge in Ridley Park Borough (Highway Bridges Owned by the Commonwealth of Pennsylvania, Department of Transportation TR)</u>, W. Ridley Ave. over Little Crum Creek (06/22/88)
- PENNSYLVANIA, <u>Delaware County</u>, Villanova vicinity, <u>Bridge in Radnor Township No. 2 (Highway Bridges Owned by the Commonwealth of Pennsylvania, Department of Transportation TR)</u>, Bryn Mawr Ave. over Meadow Brook Creek (06/22/88)
- PENNSYLVANIA, Fayette County (also in Washington County), Brownsville and West Brownsville, Brownsville Bridge (Highway Bridges Owned by the Commonwealth of Pennsylvania, Department of Transportation TR), LR 268 over Monongahela River (06/22/88)
- PENNSYLVANIA, Fayette County, Layton vicinity, Layton Bridge (Highway Bridges Owned by the Commonwealth of Pennsylvania, Department of Transportation TR), LR 26191 over Youghiogheny River (06/22/88)
- PENNSYLVANIA, Forest County, West Hickory vicinity, West Hickory Bridge (Highway Bridges Owned by the Commonwealth of Pennsylvania, Department of Transportation TR), LR 598 over Allegheny River (06/22/88)

PENNSYLVANIA, <u>Franklin County</u>, Middle Spring vicinity, <u>McClay's Twin Bridge (East) (Highway Bridges Owned by the Commonwealth of Pennsylvania, Department of Transportation TR)</u>, LR 28010 over trib. to Conodoguinet Creek (06/22/88)

PENNSYLVANIA, Franklin County, Middle Spring vicinity, McClay's Twin Bridge (West) (Highway Bridges Owned by the Commonwealth of Pennsylvania, Department of Transportation TR), LR 28010 over Conodoguinet Creek (06/22/88)

PENNSYLVANIA, Franklin County, Social Island vicinity, Bridge between Guilford and Hamilton Townships (Highway Bridges Owned by the Commonwealth of Pennsylvania, Department of Transportation TR), LR 28033 over Conococheque Creek (06/22/88)

PENNSYLVANIA, Franklin County, Upper Strasburg vicinity, Horse Valley Bridge (Highway Bridges Owned by the Commonwealth of Pennsylvania, Department of Transportation TR), LR 28093 over Conodoguinet Creek (06/22/88)

PENNSYLVANIA, Franklin County, Willow Hill vicinity, Bridge in Metal Township (Highway Bridges Owned by the Commonwealth of Pennsylvania, Department of Transportation TR), LR 45 Spur E over W branch of Conococheaque Creek (06/22/88)

PENNSYLVANIA, Greene County (also in Fayette County), Pt. Marion, Marion Bridge (Highway Bridges Owned by the Commonwealth of Pennsylvania, Department of Transportation TR), LR 451 over Mon River (06/22/88)

PENNSYLVANIA, Greene County, Morrisvile vicinity, Bridge in Franklin Township (Highway Bridges Owned by the Commonwealth of Pennsylvania, Department of Transportation TR), LR 268 over Ten Mile Creek (06/22/88)

PENNSYLVANIA, Indiana County, Robinson vicinity, Bridge in West Wheatfield Township (Highway Bridges Owned by the Commonwealth of Pennsylvania, Department of Transportation TR), LR 32008 over Richards Run (06/22/88)

PENNSYLVANIA, Lackawanna County, Scranton, Harrison Avenue Bridge (Highway Bridges Owned by the Commonwealth of Pennsylvania, Department of Transportation TR), LR 5 over LR 35009 Par-Roaring Brook and RR (06/22/88)

PENNSYLVANIA, Lancaster County (also in York County), Columbia and Wrightsville, Old Columbia—Wrightsville Bridge (Highway Bridges Owned by the Commonwealth of Pennsylvania, Department of Transportation TR), LR 128 over Susquehanna River and RR (06/22/88)

PENNSYLVANIA, Lancaster County, Brownstown, Bridge in West Earl Township (Highway Bridges Owned by the Commonwealth of Pennsylvania, Department of Transportation TR), LR 36032 over Conestoga Creek (06/22/88)

PENNSYLVANIA, Lancaster County, Brunnerville vicinity, Hammer Creek Bridge (Highway Bridges Owned by the Commonwealth of Pennsylvania, Department of Transportation TR), LR 36011 over Hammer Creek (06/22/88)

PENNSYLVANIA, Lehigh County, Allentown, Meyers, Albertus L., Bridge (Highway Bridges Owned by the Commonwealth of Pennsylvania, Department of Transportation TR), Eighth St. over Little Lehigh and Railroad Sts. (06/22/88)

PENNSYLVANIA, Lehigh County, Center Valley, Centennial Bridge (Highway Bridges Owned by the Commonwealth of Pennsylvania, Department of Transportation TR), Station Ave. over Saucon Creek (06/22/88)

PENNSYLVANIA, Lehigh County, Germansville, Bridge in Heidelberg Township (Highway Bridges Owned by the Commonwealth of Pennsylvania, Department of Transportation TR), LR 39110 over branch of Jordan Creek (06/22/88)

PENNSYLVANIA, Lehigh County, North Hampton vicinity, Cold Spring Bridge (Highway Bridges Owned by the Commonwealth of Pennsylvania, Department of Transportation TR), Second St. over Spring Creek (06/22/88)

PENNSYLVANIA, Lehigh County, Steinsville vicinity, Bridge in Lynn Township (Highway Bridges Owned by the Commonwealth of Pennsylvania, Department of Transportation TR), LR 39112 over Ontelaunee Creek (06/22/88)

- PENNSYLVANIA, Lehigh County, Weidasville vicinity, Frantz's Bridge (Highway Bridges Owned by the Commonwealth of Pennsylvania, Department of Transportation TR), LR 39060 over Jordan Creek (06/22/88)
- PENNSYLVANIA, <u>Luzerne County</u>, Kingston and Wilkes Barre, <u>Market Street Bridge (Highway Bridges Owned by the Commonwealth of Pennsylvania, Department of Transportation TR)</u>, Market St./LR 11 over Susquehanna River (06/22/88)
- PENNSYLVANIA, <u>Luzerne County</u>, Wilkes-Barre, <u>Bridge in City of Wilkes-Barre (Highway Bridges Owned by the Commonwealth of Pennsylvania, Department of Transportation TR)</u>, LR 5 over Mill Creek (06/22/88)
- PENNSYLVANIA, Lycoming County, Bodines vicinity, Bridge in Lewis Township (Highway Bridges Owned by the Commonwealth of Pennsylvania, Department of Transportation TR), LR 41051 over Lycoming Creek (06/22/88)
- PENNSYLVANIA, Lycoming County, Hillborn, Bridge in Brown Township (Highway Bridges Owned by the Commonwealth of Pennsylvania, Department of Transportation TR), LR 41022 over Pine Creek (06/22/88)
- PENNSYLVANIA, Lycoming County, Jersey Shore vicinity, Bridge in Porter Township (Highway Bridges Owned by the Commonwealth of Pennsylvania, Department of Transportation TR), LR 41017 (06/22/88) PENNSYLVANIA, Lycoming County, Proctor, Bridge in Plunkett's Creek Township (Highway Bridges Owned by the Commonwealth of Pennsylvania, Department of Transportation TR), LR 41053 over Plunkett's Creek (06/22/88)
- PENNSYLVANIA, Mercer County, Carlton vicinity, Bridge in French Creek Township (Highway Bridges Owned by the Commonwealth of Pennsylvania, Department of Transportation TR), LR 43074 over French Creek (06/22/88)
- PENNSYLVANIA, Mercer County, Greenville vicinity, Quaker Bridge (Highway Bridges Owned by the Commonwealth of Pennsylvania, Department of Transportation TR), LR 43135 over Little Shenango River (06/22/88)
- PENNSYLVANIA, Montgomery County, Collegeville vicinity, Perkiomen Bridge (Highway Bridges Owned by the Commonwealth of Pennsylvania, Department of Transportation TR), Ridge Pike over Perkiomen Creek (06/22/88)
- PENNSYLVANIA, Montgomery County, Elvoy vicinity, Bridge in Franconia Township (Highway Bridges Owned by the Commonwealth of Pennsylvania, Department of Transportation TR), Allentown Rd. over Skippack Creek (06/22/88)
- PENNSYLVANIA, Montgomery County, Fagleysville vicinity, Bridge in Upper Fredrick Township (Highway Bridges Owned by the Commonwealth of Pennsylvania, Department of Transportation TR), Fagleysville Rd. over Swamp Creek (06/22/88)
- PENNSYLVANIA, Montgomery County, Ft. Washington vicinity, Horsham-Montgomery Bridge (Highway Bridges Owned by the Commonwealth of Pennsylvania, Department of Transportation TR), Lower State Rd. over Little Neshaminy Creek (06/22/88)
- PENNSYLVANIA, Montgomery County, Gulph Mills, Bridge in Upper Merion Township (Highway Bridges Owned by the Commonwealth of Pennsylvania, Department of Transportation TR), S. Gulph Rd. over Gulph Creek (06/22/88)
- PENNSYLVANIA, Montgomery County, Lower Moreland vicinity, Bryn Athyn-Lower Moreland Bridge (Highway Bridges Owned by the Commonwealth of Pennsylvania, Department of Transportation TR), Byberry Rd. over branch of Pennypack Creek (06/22/88)
- PENNSYLVANIA, Montgomery County, Milford vicinity, Sutch Road Bridge in Marlborough Township (Highway Bridges Owned by the Commonwealth of Pennsylvania, Department of Transportation TR), Sutch Rd. over Unami Creek (06/22/88)
- PENNSYLVANIA, Montgomery County, Prospectville vicinity, County Bridge No. 54 (Highway Bridges Owned by the Commonwealth of Pennsylvania, Department of Transportation TR), Morris Rd. over branch of Wissahickon Creek (06/22/88)

- PENNSYLVANIA, Montgomery County, Sumneytown vicinity, Swamp Creek Road Bridge (Highway Bridges Owned by the Commonwealth of Pennsylvania, Department of Transportation TR), Swamp Creek Rd. over Unami Creek (06/22/88)
- PENNSYLVANIA, Montgomery County, Unionville vicinity, Bridge in Hatfield Township (Highway Bridges Owned by the Commonwealth of Pennsylvania, Department of Transportation TR), Orvilla Rd. over W branch of Neshaminy Creek (06/22/88)
- PENNSYLVANIA, Montgomery County, Zieglersville vicinity, Bridge in Upper Frederick Township (Highway Bridges Owned by the Commonwealth of Pennsylvania, Department of Transportation TR), Gerloff Rd. over Swamp Creek (06/22/88)
- PENNSYLVANIA, Northampton County, Bangor, Bridge in Bangor Borough (Highway Bridges Owned by the Commonwealth of Pennsylvania, Department of Transportation TR), Pennsylvania St. over Martins Creek (06/22/88)
- PENNSYLVANIA, Northampton County, Portland, County Bridge No. 36 (Highway Bridges Owned by the Commonwealth of Pennsylvania, Department of Transportation TR), TR 611 over Jacoby Creek (06/22/88)
- PENNSYLVANIA, Northampton County, Stouts vicinity, Bridge in Williams Township (Highway Bridges Owned by the Commonwealth of Pennsylvania, Department of Transportation TR), LR 48007 over Frey's Run (06/22/88)
- PENNSYLVANIA, Northumberland County (also in Union County), Allenwood and Dewart, Allenwood River Bridge (Highway Bridges Owned by the Commonwealth of Pennsylvania, Department of Transportation TR), LR 460 over W branch of Susquehanna River (06/22/88)
- PENNSYLVANIA, Northumberland County (also in Union County), Watsontown and White Deer, Watsontown River Bridge (Highway Bridges Owned by the Commonwealth of Pennsylvania, Department of Transportation TR), LR 240 spur over W branch of Susquehanna River (06/22/88)
- PENNSYLVANIA, Perry County, Newport, Bridge in Newport Borough (Highway Bridges Owned by the Commonwealth of Pennsylvania, Department of Transportation TR), LR 31 over Little Buffalo Creek (06/22/88)
- PENNSYLVANIA, Philadelphia County, Philadelphia, Adams Avenue Bridge in Philadelphia (Highway Bridges Owned by the Commonwealth of Pennsylvania, Department of Transportation TR), Adams Ave. over Tacony Creek (06/22/88)
- PENNSYLVANIA, Philadelphia County, Philadelphia, Belmont Avenue Bridge in Philadelphia (Highway Bridges Owned by the Commonwealth of Pennsylvania, Department of Transportation TR), Belmont Ave. over Ramp B (06/22/88)
- PENNSYLVANIA, Philadelphia County, Philadelphia, City Line Avenue Bridge (Highway Bridges Owned by the Commonwealth of Pennsylvania, Department of Transportation TR), City Ave. over E branch of Indian Creek (06/22/88)
- PENNSYLVANIA, Philadelphia County, Philadelphia, Frankford Avenue Bridge (Highway Bridges Owned by the Commonwealth of Pennsylvania, Department of Transportation TR), Frankford Ave. over Pennypack Creek (06/22/88)
- PENNSYLVANIA, Philadelphia County, Philadelphia, Frankford Avenue Bridge (Highway Bridges Owned by the Commonwealth of Pennsylvania, Department of Transportation TR), Frankford Ave. over Poquessing Creek (06/22/88)
- PENNSYLVANIA, Philadelphia County, Philadelphia, Holme Avenue Bridge (Highway Bridges Owned by the Commonwealth of Pennsylvania, Department of Transportation TR), Holme Ave. over Wooden Bridge Run (06/22/88)
- PENNSYLVANIA, Philadelphia County, Philadelphia, Ridge Avenue Bridge in Philadelphia (Highway Bridges Owned by the Commonwealth of Pennsylvania, Department of Transportation TR), Ridge Ave. over Wissahickon Creek (06/22/88)
- PENNSYLVANIA, Philadelphia County, Philadelphia, Thirty-third Street Bridge in Philadelphia (Highway Bridges Owned by the Commonwealth of Pennsylvania, Department of Transportation TR), Thirty-third St. over Master St. (06/22/88)

PENNSYLVANIA, Philadelphia County, Philadelphia, Wissahickon Memorial Bridge (Highway Bridges Owned by the Commonwealth of Pennsylvania, Department of Transportation TR), Henry Ave. over Wissahickon Dr. (06/22/88)

PENNSYLVANIA, Snyder County, Selinsgrove vicinity, Bridge between Monroe and Penn Townships (Highway Bridges Owned by the Commonwealth of Pennsylvania, Department of Transportation TR), LR 54013 over Penn's Creek (06/22/88)

PENNSYLVANIA, Somerset County, Pilltown, Bridge in Jenner Township (Highway Bridges Owned by the Commonwealth of Pennsylvania, Department of Transportation TR), LR 55125 over Roaring Run (06/22/88)

PENNSYLVANIA, Susquehanna County, South Gibson vicinity, Bridge in Gibson Borough (Highway Bridges Owned by the Commonwealth of Pennsylvania, Department of Transportation TR), LR 57045 over Tunkhannock Creek (06/22/88)

PENNSYLVANIA, Venango County, Kennerdell vicinity, Bridge in Clinton Township (Highway Bridges Owned by the Commonwealth of Pennsylvania, Department of Transportation TR), LR 60010 over Scrubgrass Creek (06/22/88)

PENNSYLVANIA, Venango County, Kennerdell vicinity, Witherup Bridge (Highway Bridges Owned by the Commonwealth of Pennsylvania, Department of Transportation TR), LR 60007 over Scrubgrass Creek (06/22/88)

PENNSYLVANIA, Venango County, Oleopolis vicinity, Pithole Stone Arch (Highway Bridges Owned by the Commonwealth of Pennsylvania, Department of Transportation TR), LR 60046 over Pithole Creek (06/22/88)

PENNSYLVANIA, Venango County, Titusville vicinity, Bridge in Cherrytree Township (Highway Bridges Owned by the Commonwealth of Pennsylvania, Department of Transportation TR), LR 60052 over Oil Creek (06/22/88)

PENNSYLVANIA, Washington County (also in Westmoreland County), Donora and Webster, Webster Donora Bridge (Highway Bridges Owned by the Commonwealth of Pennsylvania, Department of Transportation TR), A 143 over Monongahela River (06/22/88)

PENNSYLVANIA, Washington County (also in Westmoreland County), Monessen and North Charleroi, Charleroi-Monessen Bridge (Highway Bridges Owned by the Commonwealth of Pennsylvania, Department of Transportation TR), LR 247 over Monongahela River (06/22/88)

PENNSYLVANIA, Wayne County, Haags Mill, Bridge in Dreher Township (Highway Bridges Owned by the Commonwealth of Pennsylvania, Department of Transportation TR), LR 171 over Haags Mill Creek (06/22/88)

PENNSYLVANIA, Wyoming County, Starkville vicinity, Bridge in Nicholson Township (Highway Bridges Owned by the Commonwealth of Pennsylvania, Department of Transportation TR), LR 65021 over Tunkhannock Creek (06/22/88)

PENNSYLVANIA, York County, Cond Wago Heights vicinity, Bridge between East Manchester and Newberry Townships (Highway Bridges Owned by the Commonwealth of Pennsylvania, Department of Transportation TR), LR 250 over Conewago Creek (06/22/88)

PENNSYLVANIA, York County, Kralltown vicinity, Bridge in Washington Township (Highway Bridges Owned by the Commonwealth of Pennsylvania, Department of Transportation TR), LR 66150 over Bermudian Creek (06/22/88)

PENNSYLVANIA, York County, Woodside vicinity, Kise Mill Bridge (Highway Bridges Owned by the Commonwealth of Pennsylvania, Department of Transportation TR), LR 66003 over Bennett Run (06/22/88)

TENNESSEE, Williamson County, Brentwood vicinity, Liberty School (Williamson County MRA), Liberty Church Rd. 1/4 mi. N of Concord Rd. (06/22/88)

TEXAS, Brazos County, Bryan, Smith-Barron House (Bryan MRA), 100 S. Congress (06/20/88)

WASHINGTON, King County, Seattle, Girls' Parental School, 6612 Sixty-fifth Ave., S. (06/22/88)

Additional information has been accepted for the following nomination effective as follows:

FLORIDA, St. Johns County, St. Augustine, Lindsley House, 214 Saint George St. (06/23/88)

Confirmation has been approved on the following listed property:

ALASKA, Sitka Borough, Sitka National Historical Park, (06/21/88)

Multiple Resource Areas are identified by MRA Multiple Property Submissions are identified by MPS Thematic Resources are identified by TR NHL designates a National Historic Landmark



### United States Department of the Interior

### NATIONAL PARK SERVICE

P.O. BOX 37127 WASHINGTON, D.C. 20013-7127

JUL - 8 1988

IN REPLY REFER TO:

The Director of the National Park Service is pleased to inform you that the following properties have been entered in the National Register of Historic Places beginning June 26, 1988 and ending July 2, 1988. For further information call (202) 343-9552.

STATE, County, Vicinity, Property, Address, (Date Listed)

ALABAMA, Baldwin County, Fairhope, Bank of Fairhope (Fairhope MRA), 396 Fairhope Ave. (07/01/88) ALABAMA, Baldwin County, Fairhope, Beckner House (Fairhope MRA), 63 S. Church St. (07/01/88) ALABAMA, Baldwin County, Fairhope, Bloxham, Carl L., Building (Fairhope MRA), 327 Fairhope Ave. (06/30/88)

ALABAMA, Baldwin County, Fairhope, Fairhope Bayfront District (Fairhope MRA), Roughly bounded by Blakeney, N. and S. Summit Sts., Fels Ave. and Mobile Bay (07/01/88)

ALABAMA, Baldwin County, Fairhope, Gaston Building (Fairhope MRA), 336 Fairhope Ave. (07/01/88) ALABAMA, Baldwin County, Fairhope, Golf, Gun & Country Club (Fairhope MRA), 651 Johnson Ave. (07/01/88)

ALABAMA, Baldwin County, Fairhope, School of Organic Education (Fairhope MRA), Bounded by Fairhope and Morphy Aves. and Bancroft and School Sts. (07/01/88)

ALABAMA, Baldwin County, Fairhope, US Post Office (Fairhope MRA), 325 Fairhope Ave. (07/01/88) ALABAMA, Baldwin County, Fairhope, White Avenue Historic District (Fairhope MRA). White Ave. (07/01/88)

ALABAMA, Baldwin County, Fairhope, Zurhorst House (Fairhope MRA), 200 Fels Ave. (07/01/88) ALABAMA, Jefferson County, Birmingham, Woodlawn City Hall, 5525 First Ave., N (06/30/88) ALABAMA, Talladega County, Talladega, Talladega Courthouse Square Historic District (Boundary Increase), Roughly bounded by N. East and E. North and S. East, Coffee and Spring Sts. (06/30/88)

CALIFORNIA, Alameda County, Oakland, California Hotel, 3443-3501 San Pablo Ave. (06/30/88) CALIFORNIA, Los Angeles County, Redondo Beach, Redondo Beach Original Townsite Historic District, N. Gertruda Ave., Carnelian St., N. Gudalupe Ave. and Diamond St. (06/30/88) CALIFORNIA, Orange County, Laguna Beach, St. Francis by-the-Sea American Catholic Church, 430 Park Ave. (06/30/88)

COLORADO, Boulder County, Boulder vicinity, Walker Ranch Historic District (Boundary Increase), 7.5 mi. W of Boulder, off Flagstaff Rd. (06/29/88)

FLORIDA, Dade County, Coral Gables, Coral Gables Elementary School, 105 Minorca Ave. (06/30/88) FLORIDA, Volusia County, Daytona Beach, US Post Office, 220 N. Beach St. (06/30/88)

GEORGIA, Glynn County, St. Simons Island, Hamilton Plantation Slave Cabins, Arthur J. Moore Dr. (06/30/88)

LOUISIANA, DeSoto Parish, Keachi, Keachi Presbyterian Church, LA 5 (06/30/88) LOUISIANA, East Feliciana Parish, Jackson, Wildwood Plantation House, LA 68, near US 61 (06/30/88)

MARYLAND, Baltimore (Independent City), St. Paul's Cemetery, Redwood St. and Martin Luther King Blvd. (06/30/88)

MARYLAND, Charles County, Port Tobacco vicinity, Retreat, MD 484/Poor House Rd. and MD 6, (06/28/88)

```
MARYLAND, Prince George's County, Brandywine, Early, William W., House, 13907 Cherry Tree Crossing Rd. (06/30/88)
```

MASSACHUSETTS, Essex County, Haverhill, Intervale Factory, 402 River St. (06/30/88)
MASSACHUSETTS, Suffolk County, Boston, Greek Orthodox Cathedral of New England, 520 Parker St. (06/30/88)

MISSISSIPPI, Copiah County, Hazlehurst vicinity, Welch, Jenkins H., House, 1/2 mi. N of MS 28 on Dentville Rd. (06/30/88)

MISSISSIPPI, Hinds County, Jackson, Mississippi Federation of Women's Clubs, 2407 N. State St. (06/30/88)

NEW JERSEY, Essex County, Montclair, Anchorage, The (Montclair MRA), 155 Wildwood Ave. (07/01/88)

NEW JERSEY, Essex County, Montclair, Bardsley, Joseph, House (Montclair MRA), 345 Park St. (07/01/88)

NEW JERSEY, Essex County, Montclair, Bradner's Pharmacy (Montclair MRA), 33 Watchung Plaza (07/01/88)

NEW JERSEY, Essex County, Montclair, Carnegie Library (Montclair MRA), Church St. at Valley Rd. (07/01/88)

NEW JERSEY, Essex County, Montclair, Casa Deldra (Montclair MRA), 35 Afterglow Way (07/01/88)

NEW JERSEY, Essex County, Montclair, Chapman, J. M., House, (Montclair MRA), 10 Rockledge (07/01/88)

NEW JERSEY, Essex County, Montclair, Christian Union Congregational Church (Montclair MRA), 176 Cooper Ave. (07/01/88)

NEW JERSEY, Essex County, Montclair, Cliffside Hose Company No. 44 (Montclair MRA), 588 Valley Rd. (07/01/88)

NEW JERSEY, Essex County, Montclair, Congregational Church (Montclair MRA), 42 S. Fullerton Ave. (07/01/88)

NEW JERSEY, Essex County, Montclair, Eastward (Montclair MRA), 50 Lloyd Rd. (07/01/88)

NEW JERSEY, Essex County, Montclair, Egbert Farm (Montclair MRA), 128 N. Mountain Ave. (07/01/88)

NEW JERSEY, Essex County, Montclair, Fenn, Henry, House (Montclair MRA), 208 N. Mountain Ave. (07/01/88)

NEW JERSEY, Essex County, Montclair, First Methodist Episcopal Church (Montclair MRA), 24 N. Fullerton Ave. (07/01/88)

NEW JERSEY, Essex County, Montclair, Free Public Library, Upper Montclair Branch (Montclair MRA), 185 Bellevue Ave. (07/01/88)

NEW JERSEY, Essex County, Montclair, Goodwillie, Frank, House (Montclair MRA), 17 Wayside Pl. (07/01/88)

NEW JERSEY, Essex County, Montclair, Haskell's Bloomfield Villa (Montclair MRA), 84 Llewllyn Rd. (07/01/88)

NEW JERSEY, Essex County, Montclair, House at 147 Park Street (Montclair MRA), 147 Park St. (07/01/88)

NEW JERSEY, Essex County, Montclair, House at 18 Brunswick Road (Montclair MRA), 18 Brunswick Rd. (07/01/88)

NEW JERSEY, Essex County, Montclair, House at 21 Stoneridge Road (Montclair MRA), 21 Stoneridge Rd. (07/01/88)

NEW JERSEY, Essex County, Montclair, House at 52 Wayside Place (Montclair MRA), 52 Wayside Pl. (07/01/88)

NEW JERSEY, Essex County, Montclair, House at 53 Lloyd Road (Montclair MRA), 53 Lloyd Rd. (07/01/88)

NEW JERSEY, Essex County, Montclair, House at 67 Warren Place (Montclair MRA), 67 Warren Pl. (07/01/88)

```
NEW JERSEY, Essex County, Montclair, House at 68 Eagle Rock Way (Montclair MRA), 68 Eagle Rock
Way (07/01/88)
NEW JERSEY, Essex County, Montclair, House at 80 Lloyd Road (Montclair MRA), 80 Lloyd Rd.
NEW JERSEY, Essex County, Montclair, House at 97 Warren Place (Montclair MRA), 97 Warren Pl.
(07/01/88)
NEW JERSEY, Essex County, Montclair, House that Lives, The (Montclair MRA), 83 Watchung Ave.
(07/01/88)
NEW JERSEY, Essex County, Montclair, Marsellis House (Montclair MRA), 190 Cooper Ave. (07/01/88)
NEW JERSEY, Essex County, Montclair, Miller Street Historic District (Montclair MRA). Miller and
Fulton Sts. between Elmwood Ave., Elm, and New Sts. (07/01/88)
NEW JERSEY, Essex County, Montclair, Miller, Goeorge A., House (Montclair MRA), 275 Claremont
Ave. (07/01/88)
NEW JERSEY, Essex County, Montclair, Mulford House (Montclair MRA), 207 Union St. (07/01/88)
NEW JERSEY, Essex County, Montclair, Post Office Building, Upper Montclair (Montclair MRA), 242-
244 Bellevue Ave. (07/01/88)
NEW JERSEY, Essex County, Montclair, Reading, M. F., House (Montclair MRA), 87 Midland Ave.
(07/01/88)
NEW JERSEY, Essex County, Montclair, Red Gables (Montclair MRA), 99 S. Fullerton Ave. (07/01/88)
NEW JERSEY, Essex County, Montclair, Smith, S. C., House (Montclair MRA), 40 Northview Ave.
(07/01/88)
NEW JERSEY, Essex County, Montclair, St. Luke's Church (Montclair MRA), 69 S. Fullerton Ave.
(07/01/88)
NEW JERSEY, Essex County, Montclair, Stone Eagles (Montclair MRA), 60 Undercliff Rd. (07/01/88)
NEW JERSEY, Essex County, Montclair, Von Schmid House (Montclair MRA), 580 Park St. (07/01/88)
NORTH DAKOTA, Bottineau County, Antler, State Bank of Antler, Antler Sq. (06/30/88)
NORTH DAKOTA, Grand Forks County, Grand Forks, St. Michael's Church, 520 N. Sixth St. (06/30/88)
OHIO, Tuscarawas County, Dover, Deis, John, House, 203 W. Sixth St. (06/30/88)
OREGON, Marion County, Salem, Oregon State Capitol, Capitol Mall (06/29/88)
SOUTH CAROLINA, Beaufort County, Fish Haul Archaeological Site (38BU805), (06/30/88)
TEXAS, Bexar County, San Antonia, Fairmount Hotel, The, 401 S. Alamo (06/30/88)
TEXAS, Collin County, McKinney, Bingham, John H., House (McKinney MPS), 800 S. Chestnut
(06/27/88)
TEXAS, Collin County, McKinney, Burrus-Finch House (McKinney MPS), 405 N. Waddill (06/27/88)
TEXAS, Collin County, McKinney, Cline-Bass House (McKinney MPS), 804 Tucker (06/27/88)
TEXAS, Collin County, McKinney, Foote-Crouch House (McKinney MPS), 401 N. Benge (06/27/88)
TEXAS, Collin County, McKinney, Gouch-Hughston House (McKinney MPS), 1206 W. Louisiana
(06/27/88)
TEXAS, Collin County, McKinney, McKinney Cotton Compress Plant (McKinney MPS), 300 Blk.
Throckmorton (06/27/88)
TEXAS, Collin County, McKinney, Neathery, Sam, House (McKinney MPS), 215 N. Waddill (06/27/88)
TEXAS, Collin County, McKinney, Nenney, J. P., House (McKinney MPS), 601 N. Church (06/27/88)
TEXAS, Collin County, McKinney, Rhea, John C., House (McKinney MPS), 801 N. College (06/27/88)
TEXAS, Collin County, McKinney, Scott, L. A., House (McKinney MPS), 513 W. Louisiana (06/27/88)
VIRGINIA, Manassas (Independent City), Manassas Historic District, Roughly bounded by Quarry Rd.,
```

Prescott and Fairview Aves., the Southern RR, and Grant Ave. (06/29/88)

The following properties were also entered in the National Register but were excluded from a previous notice:

ALASKA, Anchorage Borough, Anchorage, Wendler Building, 400 D St. (06/24/88)

CONNECTICUT, Hartford County, Granby, Cossitt, Frederick H., Library, 388 N. Granby Rd. (06/22/88)

MASSACHUSETTS, Suffolk County, Chelsea, Downtown Chelsea Residential Historic District, Roughly bounded by Shurtleff, Marginal, and Division Sts., and Bellingham Sq. (06/22/88)

MASSACHUSETTS, Worcester County, Barre, No. 4 Schoolhouse, Farrington Rd. (06/22/88)

MASSACHUSETTS, Worcester County, Grafton, Grafton Common Historic District, Roughly Worcester, Oak, Millbury, Church, South, Upton, and North Sts. (06/22/88)

MASSACHUSETTS, Worcester County, Leominster, Whitney, F.A., Carriage Company Complex Historic District, Off 124 Water St. (06/23/88)

TEXAS, Travis County, East Austin, Rogers—Bell House (East Austin MRA), 1001 E. Eighth St. (06/24/88)

WASHINGTON, Thurston County, Lacey vicinity, Long Lake Recreation Hall (Thurston County MRA), 3054 Carpenter Rd., SE (06/23/88)

WASHINGTON, Thurston County, Olympia vicinity, Union Mills Superintendent's House (Thurston County MRA), 7716 Union Mills Rd. (06/23/88)

WASHINGTON, Thurston County, Rochester vicinity, Jaaska House and Warehouse (Thurston County MRA), 11300 Independence Rd. (06/24/88)

WASHINGTON, Thurston County, Rochester vicinity, Miller—Brewer House (Thurston County MRA), 17915 Guava (06/23/88)

WASHINGTON, Thurston County, Rochester vicinity, State Training School for Girls Administration Building (Thurston County MRA), 20311 S.W. Old Hwy. 99 (06/23/88)

WASHINGTON, Thurston County, Tenino vicinity, Colvin House (Thurston County MRA), 16828 Old Hwy, 99 (06/23/88)

WASHINGTON, Thurston County, Yelm vicinity, Johnson House (Thurston County MRA), 19540 Johnson Rd. (06/23/88)

WASHINGTON, Thurston County, Yelm vicinity, Salsich Lumber Company Superintendent's House (Thurston County MRA), 10808 Vail Rd. (06/23/88)

The following property has been designated a National Historic Landmark effective as follows:

WEST VIRGINIA, Ohio County, Wheeling, West Virginia Independence Hall, Sixteenth and Market Sts. (06/20/88) (NHL)

The following properties were removed from the National Register of Historic Places effective as follows:

NORTH CAROLINA, Mecklenburg County, Charlotte, Carolina Theater, N. Tyron St. (06/22/88)

PENNSYLVANIA, Westmoreland County, Greensburg, Greene, Gen., Hotel, 24 W. Otterman St. (06/16/88)

Additional information has been accepted for the following properties:

ARKANSAS, Garland County, Hot Springs, Hot Springs Central Avenue Historic District, (06/30/88) ARKANSAS, Pulaski County, Little Rock, Turner—Ledbetter House, 1700 S. Louisiana St. (06/30/88)

FLORIDA, Indian River County, Vero Beach, Vero Railroad Station, 2336 14th Ave. (06/30/88)

CORRECTION: The following properties were erroneously listed in the wrong County and should read as follows:

SOUTH DAKOTA, Roberts County, Brown's Post (19th Century South Dakota Trading Posts MPS)

Roberts County, Roberts County, Robert Trading Post (19th Century South Dakota Trading Posts MPS)

Multiple Resource Areas are identified by MRA Multiple Property Submissions are identified by MPS Thematic Resources are identified by TR NHL designates a National Historic Landmark



## United States Department of the Interior



### NATIONAL PARK SERVICE P.O. BOX 37127 WASHINGTON, D.C. 20013-7127

JUL 15 1988

The Director of the National Park Service is pleased to inform you that the following properties have been entered in the National Register of Historic Places beginning July 3, 1988 and ending July 9, 1988. For further information call (202) 343-9552.

STATE, County, Vicinity, Property, Address, (Date Listed)

CALIFORNIA, Sonoma County, Healdsburg, Healdsburg Carnegie Library, 221 Matheson St. (07/06/88)

COLORADO, El Paso County, Ramah, First Presbyterian Church of Ramah, 113 S. Commercial St. (07/07/88)

COLORADO, Montrose County, Montrose, Lathrop, J. V., House, 718 Main St. (07/08/88)

MINNESOTA, St. Louis County, Archeological Site 21SL55, (07/08/88)

MONTANA, Wheatland County, Harlowton vicinity, Milwaukee Road Historic District, S end of Central Ave. (07/08/88)

NEBRASKA, Polk County, Stromsburg, Wilson, Victor E., House, 518 Main St. (07/07/88)

NEW YORK, Monroe County, Honeoye Falls, St. John's Episcopal Church, 11 Episcopal Ave. (07/07/88) NEW YORK, Tompkins County, Ithaca, Clinton Hall, 108-114 N. Cayuga St. (07/07/88)

OREGON, Benton County, Corvallis vicinity, Irwin, Richard S., Barn, 26208 Finley Refuge Rd. (07/07/88)

TENNESSEE, Giles County, Pulaski vicinity, Whitefield, Copeland, House, Bee Line Hwy. (07/07/88)
TENNESSEE, Haywood County, Brownsville, Hutchison, Joshua K., House, 124 N. Church Ave. (07/07/88)
TENNESSEE, Montgomery County, Clarksville, Drane—Foust House, 319 Home Ave. (07/07/88)

TEXAS, Denton County, Copper Canyon vicinity, Old Alton Bridge, Copper Canyon Rd. (07/08/88)

VIRGIN ISLANDS, St. Croix County, Fairplain Historic and Archeological District (07/06/88)
VIRGIN ISLANDS, St. Croix County, Christiansted vicinity, Bethlehem Middle Works Historic District,
King' Quarter (07/06/88)

VIRGINIA, Halifax County, Providence, Old Providence Presbyterian Church, VA 624 (07/07/88)

Additional information has been accepted for the following property:

ARIZONA, Cochise County, Lehner Mammoth-Kill Site, (07/07/88) (NHL)

Multiple Resource Areas are identified by MRA Multiple Property Submissions are identified by MPS Thematic Resources are identified by TR NHL designates a National Historic Landmark The following properties were also entered in the National Register but were excluded from a previous notice:

MARYLAND, Baltimore (Independent City), Brick Hill, Seneca St., Oakington St., Parkden Ave. (07/01/88) 86003007

NEW JERSEY, Essex County, Montclair, Wight, Allyn, House (Montclair MRA), 75 Gates St. (07/01/88) 88000743

The following property was removed from the National Register effective as follows:

OREGON, Lane County, Horse Creek Bridge (Oregon Covered Bridges TR), Horse Creek Rd. off Hwy. 126 (06/27/88) 79002096

## UNITED STATES DEPARTMENT OF THE INTERIOR NATIONAL PARK SERVICE P.O. BOX 37127 WASHINGTON, D.C. 20013-7127

JUL 22 1988

The Director of the National Park Service is pleased to inform you that the following properties have been entered in the National Register of Historic Places. For further information call 202/343-9552.

WEEKLY LIST OF LISTED PROPERTIES 7/11/88 THROUGH 7/15/88

KEY: Property Name, Multiple Name, Address/Boundary, City, Vicinity, Certification Date, Reference Number, NHL status

ARIZONA

Gila County
Haught Cabin
4 mi. N of Kohl's Ranch
Payson vicinity 7/14/88 87001515

GUAM

Guam County
TOKAI MARU
Apra Harbor
Naval Station 7/14/88 88000967

LOUISIANA

De Soto County
Keachi United Methodist Church
LA 5
Keachi 7/14/88 88001046
Prude House
LA 5
Keachi vicinity 7/14/88 88001048
Spell House
LA 5
Keachi vicinity 7/14/88 88001047

Natchitoches County
Cedar Bend Plantation
LA 119
Natchez vicinity 7/14/88 88001049

### MARYLAND

Prince George's County
Villa DeSales
22410 Aquasco Rd.
Aquasco 7/14/88 88001063

### MINNESOTA

Morrison County
Pike's, Zebulon, 1805--1806 Wintering Quarters
Address Restricted
Little Falls vicinity 7/11/88 88000538

Ramsey County
Manhattan Building
360 N. Robert St.
St. Paul 7/13/88 88001128

### NEW JERSEY

Sussex County
White Deer Plaza & Boardwalk District
White Deer Plaza, Winona Pkwy., and W. Shore Trail
Sparta 7/11/88 88001012

### NEW MEXICO

Eddy County
Rattlesnake Springs Historic District
W of US 62-180, off CR 418
Carlsbad vicinity 7/14/88 88001130

### Santa Fe County

Camino del Monte Sol Historic District
Roughly bounded by Acequia Madre, Camino del Monte Sol, El C
aminito, and Garcia St.
Santa Fe 7/11/88 88000440

NORTH CAROLINA
Mitchell County
Willis, Henry, House
SR 1164
Penland vicinity 7/14/88 88001051

### OHIO

Auglaize County
Nichols, John H., House
103 S. Blackhoof St.
Wapakoneta 7/14/88 88001064

### OHIO

Montgomery County
Memorial Hall
125 E. First St.
Dayton 7/14/88 88001062

### OREGON

Lane County
Hall, Howard A., House
1991 Garden Ave.
Eugene 7/14/88 88001036
Williams, C. S., House
1973 Garden Ave.
Eugene 7/14/88 88001037

Multnomah County
Arminius Hotel
1022--1038 SW Morrison St.
Portland 7/14/88 88001038

Polk County
Eldridge, Kersey C., House
675 Monmouth St.
Independence 7/14/88 88001040

Umatilla County
Greasewood Finnish Apostolic Lutheran Church
Finn Rd. at Finland Cemetery Rd.
Adams vicinity 7/14/88 88001041

Union County
La Grande Neighborhood Club
1108 N Ave.
La Grande 7/15/88 88001042

Washington County
Blank, Stephen and Parthena M., House
2117 A St.
Forest Grove 7/14/88 88001035
Cornelius, Benjamin, Jr., House
2314 Nineteenth Ave.
Forest Grove 7/14/88 88001034
Robb, James D., House
2606 Seventeenth Ave.
Forest Grove 7/14/88 88001033

PUERTO RICO
Arecibo County
Palacio del Marques de las Claras
Calle Gonzalo Marin #58
Arecibo 7/12/88 88000964

### PUERTO RICO

Coamo County

Pomar, Pico, Residence

Corner of Mario Braschi and Jose Quinton St.

Coamo 7/12/88 88000961

### Mayaguez County

Fuentes, Ramirez, Residencia

Calle Mendez Vigo #117

Mayaguez 7/12/88 88000965

Residencia Heygler

Calle Liceo #51

Mayaguez 7/12/88 88000962

### SOUTH DAKOTA

Butte County

Harris, Fred S., House

826 State St.

Belle Fourche 7/13/88 88000575

### Lake County

Daly, Matthew W., House

102 N. E. Ninth St.

Madison 7/13/88 88000571

### Lawrence County

Cook, Fayette, House

840 Eighth Ave.

Spearfish 7/13/88 88000573

Keets, Henry, House

344 E. Illinois

Spearfish 7/13/88 88000572

Wolzmuth, John, House

814 Eighth Ave.

Spearfish 7/13/88 88000562

### Minnehaha County

Huseboe, Andrew O., House

223 S. Prairie Ave.

Sioux Falls 7/13/88 88000569

#### **TENNESSEE**

Coffee County

North Atlantic Street Historic District 200--500 blks. of N. Atlantic St.

Tullahoma 7/14/88 88001052

### TENNESSEE

Lincoln County
Borden Powdered Milk Plant
S. Main St.
Fayetteville 7/14/88 88001060

### **VERMONT**

Addison County
School House and Town Hall
US 7 and Town Hwy. 1
Leicester 7/14/88 88001045

Windham County
Westminster Village Historic District
Main and School Sts., and Grout Ave.
Westminster 7/14/88 88001058

Windsor County
Juniper Hill Farm--Maxwell Evarts House
Juniper Hill Rd.
Windsor 7/14/88 88001044

### WISCONSIN

Taylor County
Big Indian Farms
Address Restricted
Perkinstown vicinity 7/11/88 87001827

Multiple Resource Areas are identified by MRA Multiple Property Submissions are identified by MPS Thematic Resources are identified by TR NHL designates a National Historic Landmark

## UNITED STATES DEPARTMENT OF THE INTERIOR NATIONAL PARK SERVICE P.O. BOX 37127 WASHINGTON, D.C. 20013-7127

## JUL 29 1988

The Director of the National Park Service is pleased to inform you that the following properties have been entered in the National Register of Historic Places. For further information call 202/343-9552.

WEEKLY LIST OF LISTED PROPERTIES 7/18/88 THROUGH 7/22/88

KEY: Property Name, Multiple Name, Address/Boundary, City, Vicinity, Certification Date, Reference Number, NHL status

ARKANSAS

Faulkner County
Springfield Bridge
CR 222 at Cadron Creek
Springfield vicinity 7/21/88 88000660

IOWA

Iowa County
Indian Fish Weir
Address Restricted
Middle Amana vicinity 7/21/88 88001122

Lee County
Beck, Chief Justice Joseph M., House
630 Avenue E
Fort Madison 7/21/88 88001116

MAINE

Oxford County
Norway Historic District
Roughly bounded by Pearl St., Danforth St. and Greenleaf Ave
., Pennesseewassee Stream, and Main and Whitman Sts.
Norway 7/21/88 88000391

MARYLAND
Harford County
Berkley School
Castleton Rd., MD 623
Darlington vicinity 7/22/88 88001011

### MONTANA

Custer County
Mountain States Telephone and Telegraph Company
908 Main St.
Miles City 7/21/88 88001118

Musselshell County
St. Benedict's Catholic School
524 First St., W
Roundup 7/21/88 88001120

### **NEW JERSEY**

Burlington County

Moorestown Friends School & Meetinghouse
Main St. at Chester Ave.

Moorestown 7/22/88 86003796

Essex County

Marlboro Park Historic District

Montclair MRA

Poughly along Fainfield St. Hatenbury Rd. Mon

Roughly along Fairfield St., Waterbury Rd., Montclair Ave., and Watchung Ave. between N. Fullerton and Grove Sts. Montclair 7/22/88 86002967

Mountain District

Montclair MRA

Roughly bounded by Highland, Bradford, Upper Mountain, and C laremont Aves.

Montclair 7/22/88 86002970

### **NEW YORK**

Broome County
State Theater
148 Front St.
Deposit 7/21/88 88001020

Suffolk County

Bald Hill Schoolhouse

Horseblock Rd.

Farmingville 7/21/88 88001018 Briar Patch Road Historic District

Village of East Hampton MRA

End of Briar Patch Rd. along Georgica Pond

East Hampton 7/21/88 88001029

Buell's Lane Historic District

Village of East Hampton MRA

47--114 Buell's La.

East Hampton 7/21/88 88001027

**NEW YORK** Suffolk County East Hampton Village Historic District (Boundary Increase) Village of East Hampton MRA Northeastward along Main St. to Newton La. and Southwestward along Ocean and Lee Aves. and Pond La. to Hedges La. East Hampton 7/21/88 88001032 Egypt Lane Historic District Village of East Hampton MRA 111, 117, and 129 Egypt La. East Hampton 7/21/88 88001031 Jericho Historic District Village of East Hampton MRA Montauk Hwy. East Hampton 7/21/88 88001028 Jones Road Historic District Village of East Hampton MRA Along Jones Rd. from Apaquogue Rd. to Lilly Pond La. East Hampton 7/21/88 88001030 North Main Street Historic District Village of East Hampton MRA N. Main St. East Hampton 7/21/88 88001025 Pantigo Road Historic District Village of East Hampton MRA Along Pantigo Rd. from Egypt La. and Accabonac Rd. to Amy's East Hampton 7/21/88 88001026

### NORTH CAROLINA

Nash County

Hart, Dr. Franklin, Farm

NC 48

Drake vicinity 7/21/88 88001050

Yadkin County

Second Yadkin County Jail

241 E. Hemlock St.

Yadkinville 7/21/88 88001113

### OREGON

Douglas County

Moyer, C. E., Nurseries Property

8374 Old Hwy. 99, S

Winston vicinity 7/22/88 88001114

Jackson County

Lucas, Robert and Ruth, House and Rose, Mary E., House 59, 77 Sixth St.

Ashland 7/21/88 88001115

Multiple Resource Areas are identified by MRA
Multiple Property Submissions are identified by MPS
Thematic Resources are identified by TR
NHL designates a National Historic Landmark

The following properties were also entered in the National Register but were excluded from a previous notice:

MAINE, Cumberland County, North Harpswell, Union Church, ME 123 (06/28/88) (88000889)

MAINE, Lincoln County, Boothbay Harbor, Auld--McCobb House, Oak St. (06/28/88) (88000883)

MAINE, Somerset County, North Anson vicinity, Bailey Farm Windmill, ME 16 (06/28/88) (88000885)

MAINE, York County, Waterboro vicinity, First Baptist Church, West side, Jct. of West Rd. and Federal St. (06/28/88) (88000886)

MASSACHUSETTS, Essex County, Peabody, Peabody, George, House, 205 Washington St. (07/06/88) (88000911)

MASSACHUSETTS, Middlesex County, Lincoln, Woods End Road Historic District, 68 Baker Bridge Rd., 1, 5, 9, and 10 Woods End Rd. (07/08/88) (88000956)

MASSACHUSETTS, Middlesex County, Lowell, Merrimack—Middle Streets Historic District (Boundary Increase), Merrimack, Middle, Prescott, Central and Market Sts. (07/15/88) (88000971)

MASSACHUSETTS, Suffolk County, Boston, Eliot Hall, 7A Eliot St. (07/15/88) (88000959)

MASSACHUSETTS, Suffolk County, Boston, First Church of Jamaica Plain, 6 Eliot St. (07/15/88) (88000955)

NEW JERSEY, Gloucester County, Woodbury, Thompson House (Woodbury MRA), 103 Penn St. (07/13/88) (88000996)

NEW MEXICO, Chaves County, Roswell, Goddard, Robert H., House (Roswell New Mexico MRA), Rt 3 E. on Mescalero Rd. (07/15/88) (85003594)

NEW YORK, Columbia County, Livingston, Richmond Hill, CR 31 (07/06/88) (88000917)

## UNITED STATES DEPARTMENT OF THE INTERIOR NATIONAL PARK SERVICE P.O. BOX 37127 WASHINGTON, D.C. 20013-7127

AUG - 5 1988

The Director of the National Park Service is pleased to inform you that the following properties have been entered in the National Register of Historic Places. For further information call 202/343-9552.

WEEKLY LIST OF LISTED PROPERTIES 7/25/88 THROUGH 7/29/88

KEY: Property Name, Multiple Name, Address/Boundary, City, Vicinity, Certification Date, Reference Number, NHL status

CONNECTICUT

Fairfield County
Greenwich Municipal Center Historic District
101 Field Point Rd., 290, 299, 310 Greenwich Ave.
Greenwich 7/26/88 88000579

DELAWARE

New Castle County
Montgomery House
2900 Old Limestone Rd.
Wilmington vicinity 7/28/88 88001160

Sussex County
Laurel Historic District
West St. to Rossakatum Creek to Tenth St.
Laurel 7/27/88 88001056

IOWA

Allamakee County
Fish Farm Mound Group
Prehistoric Mounds of the Quad-State Region of the Upper Mis
sissippi River Valley MPS
Address Restricted
New Albin vicinity 7/25/88 88001131

LOUISIANA

De Soto Parish Allen House Smyrna Rd. and LA 5 Keachi vicinity 7/28/88 88001154

MASSACHUSETTS Berkshire County North Becket Village Historic District Main, High, and Pleasant Sts. Becket 7/26/88 88000229 Middlesex County Harvard Square Historic District (Boundary Increase) Cambridge MRA Roughly bounded by Massachusetts Ave., Remington, Mt. Auburn , South, Winthrop, Eliot, Story and Church Sts. Cambridge 7/27/88 88001057 Suffolk County Temple Place Historic District 11--55, 26--58 Temple Pl. Boston 7/26/88 88000427 MISSISSIPPI Hancock County Three Sisters Shell Midden (22-Ha-596) Address Restricted Pearlington vicinity 7/28/88 88001138 Williams Site (22-Ha-585) Address Restricted Pearlington vicinity 7/28/88 88001137 Panola County Fredrickson No. 2 (22-Pa-821) Address Restricted Batesville vicinity 7/28/88 88001139 Sharkey County Savory Site (22-Sh-518) Address Restricted Holly Bluff vicinity 7/28/88 88001141 OREGON Douglas County First Presbyterian Church of Roseburg 823 SE Lane St. Roseburg 7/28/88 88001162 Howell--Kohlhagen House 848 SE Jackson St. Roseburg 7/28/88 88001145 Hood River County Oregon--Washington Railroad & Navigation Company Passenger S tation Foot of First St. Hood River 7/28/88 88001159

1

### OREGON

Yamhill County
Briedwell School
11935 SW Bellevue Hwy.
Amity vicinity 7/28/88 88001156

### PENNSYLVANIA

Allegheny County
Firstside Historic District
211--249 Fort Pitt Blvd.; 1--7 Wood St.
Pittsburgh 7/28/88 88001215

### Chester County

Pickwick

West Whiteland Township MRA
N side of Swedesford Rd.
West Whiteland 7/28/88 88001163
Williams Deluxe Cabins
West Whitehead Township MRA
Lincoln Hwy.
West Whiteland 7/28/88 88001165
Woodledge
West Whiteland Township MRA
525 W. Lincoln Hwy.
West Whiteland 7/28/88 88001161

### Fayette County

Conn, John P., House 84 Ben Lomond St. Uniontown 7/28/88 88001164

### Jefferson County

Kurtz, T. M., House 312 W. Mahoning St. Punxsutawney 7/28/88 88001158

### Philadelphia County

Dobson Mills

4001--4041 Ridge Ave.; 33502--3530 Scott's La. Philadelphia 7/28/88 88001214

### **TENNESSEE**

Decatur County

Brownsport I Furnace (40DR85)
Iron Industry on the Western Highland Rim 1790s--1920s MPS
Address Restricted
Gumdale vicinity 7/28/88 88001144

### **TENNESSEE**

Decatur County

Decatur Furnace (40DR84)

Iron Industry on the Western Highland Rim 1790s--1920s MPS Address Restricted Bath Springs vicinity 7/28/88 88001142

Dickson County

Napier, Richard C., House

Iron Industry on the Western Highland Rim 1790s--1920s MPS Old Hwy. 48 Charlotte vicinity 7/26/88 88001110

Humphreys County

Fairchance Furnace (40HS168)

Iron Industry on the Western Highland Rim 1790s--1920s MPS Address Restricted Halls Creek vicinity 7/28/88 88001143

### **TEXAS**

Bexar County
Barnes--Laird House
103 W. Ashby Pl.
San Antonio 7/28/88 88001146

### VERMONT

Addison County
Leicester Meeting House
US 7 and Town Hwy. 1
Leicester 7/28/88 88001043

### WISCONSIN

Outagamie County Kronser, Joseph, Hotel and Saloon 246 Municipal Dr. Greenville 7/28/88 88001153

Portage County
Jensen, J. L., House
1100 Brawley St.
Stevens Point 7/28/88 88001151

Sheboygan County
Windway
CTH Y, N of CTH 0
Sheboygan 7/28/88 88001149

Multiple Resource Areas are identified by MRA Multiple Property Submissions are identified by MPS Thematic Resources are identified by TR NHL designates a National Historic Landmark

(

4

The following actions have been taken on the following properties:

KEY: Property Name, Multiple Name, Address/Boundary, City, Vicinity, Reference Number, NHL status, Requested Action, Decision Date

### TENNESSEE

Cheatham County
Patterson Forge (40CH87) (Boundary Increase)
Iron Industry on the Western Highland Rim 1790s--1920s MPS
Address Restricted
Lillamay vicinity 88001106
BOUNDARY INCREASE 7/27/88

The following properties were also entered in the National Register but were excluded from a previous notice:

TENNESSEE, Cheatham County, Turnbull Forge (40CH97) (Iron Industry on the Western Highland Rim 1790s-1920s MPS), (07/20/88) (88001108)

TENNESSEE, Dickson County, Jones Creek Forge (40DS30) (Iron Industry on the Western Highland Rim 1790s-1920s MPS), (07/19/88) (88001103)

TENNESSEE, Dickson County, Valley Forge (40DS28) (Iron Industry on the Western Highland Rim 1790s-1920s MPS), (07/20/88) (88001102)

TENNESSEE, Lawrence County, Davenport, T. D., Forge (40LR7) (Iron Industry on the Western Highland Rim 1790s—1920s MPS), (07/19/88) (88001101)

TENNESSEE, Maury County, Rockdale Furnace Historic District (40MU487) (Iron Industry on the Western Highland Rim 1790s—1920s MPS), (07/21/88) (88001100)

The following property had a Boundary Increase and a Name Change:

Old Name Brownsport Furnace

TENNESSEE, Decatur County, Brownsport II Furnace (40DR86) (Boundary Increase) (Iron Industry on the Western Highland Rim 1790s—1920s MPS), (07/20/88) (88001105)

The following property had a Name Change and should read as follows:

Old Name Narrows of the Harpeth

TENNESSEE, Cheatham County, Patterson Forge (40CH87) (Boundary Increase) (Iron Industry on the Western Highland Rim 1790s—1920s MPS), (07/27/88) (88001106)

CORRECTION: The following property was erroneously listed as Whitefield, Copeland, House, and should read as follows:

TENNESSEE, Giles County, Pulaski vicinity, Whitfield, Copeland, House, Bee Line Hwy. (07/07/88)

# UNITED STATES DEPARTMENT OF THE INTERIOR NATIONAL PARK SERVICE P.O. BOX 37127 WASHINGTON, D.C. 20013-7127

## AUG 12 1988

The Director of the National Park Service is pleased to inform you that the following properties have been entered in the National Register of Historic Places. For further information call 202/343-9552.

WEEKLY LIST OF LISTED PROPERTIES 8/01/88 THROUGH 8/05/88

KEY: Property Name, Multiple Name, Address/Boundary, City, Vicinity, Certification Date, Reference Number, NHL status

GEORGIA

De Kalb County

Briarcliff

1260 Briarcliff Rd., NE

Atlanta 8/04/88 88001167

KANSAS

Morris County
Cottage House Hotel
25 N. Neosho
Council Grove 8/04/88 88001172

Saline County
Fox--Watson Theater Building
155 S. Santa Fe Ave.
Salina 8/04/88 88001171

MASSACHUSETTS

Essex County
Ten Pound Island Light
Lighthouses of Massachusetts TR
Gloucester Harbor
Gloucester 8/04/88 88001179

MINNESOTA

Brown County
Nora Free Christian Church
MN 257
Hanska vicinity 8/04/88 88001176

1

NORTH CAROLINA
Orange County
Faucett Mill and House
Faucette Mill Rd. on the E side of Eno River
Hillsborough vicinity 8/04/88 88001175

### OHIO

Franklin County
Hilliard Methodist Episcopal Church
4066 Main St.
Hilliard 8/04/88 88000634

RHODE ISLAND
Providence County
Westcote
101 Mountain Laurel Dr.
Cranston 8/03/88 88001126
Wood, Arad, House
407 Pontiac Ave.
Cranston 8/03/88 88001125

Multiple Resource Areas are identified by MRA Multiple Property Submissions are identified by MPS Thematic Resources are identified by TR NHL designates a National Historic Landmark

\* لآيي

The following actions have been taken on the following properties:

KEY: Property Name, Multiple Name, Address/Boundary, City, Vicinity, Reference Number, NHL status, Requested Action, Decision Date

RHODE ISLAND
Providence County
Broadway--Amory Historic District
Providence
Providence 74000047
ADDITIONAL DOCUMENTATION 8/03/88

# UNITED STATES DEPARTMENT OF THE INTERIOR NATIONAL PARK SERVICE P.O. BOX 37127

WASHINGTON, D.C. 20013-7127

ALIG 1 9 1988

The Director of the National Park Service is pleased to inform you that the following properties have been entered in the National Register of Historic Places. For further information call 202/343-9552.

> WEEKLY LIST OF LISTED PROPERTIES 8/08/88 THROUGH 8/12/88

KEY: Property Name, Multiple Name, Address/Boundary, City, Vicinity, Certification Date, Reference Number, NHL status

COLORADO

Eagle County Woods Lake Resort 11 mi. N of Thomasville at Woods Lake Thomasville vicinity 8/11/88 88001226

FLORIDA

Sarasota County Lemon Bay Woman's Club 51 N. Maple St. Englewood 8/11/88 88001150

GEORGIA

Fulton County Southern Belting Company Building 236 Forsyth St., SW Atlanta 8/10/88 88001174

# ILLINOIS

McLean County White Place Historic District White Pl., Clinton Blvd., and E side of Fell Ave. between Em pire and Emerson Sts. Bloomington 8/12/88 88001230

Rock Island County Connor House 702 Twentieth St. Rock Island 8/11/88 88001227

# ILLINOIS

Tazewell County
Allentown Union Hall
2 mi. E of IL 121
Allentown 8/12/88 88001228

Warren County
Carr House
416 E. Broadway
Monmouth 8/11/88 88001229

# INDIANA

Grant County
Wilson, J. Woodrow, House
723 W. Fourth St.
Marion 8/11/88 88001218

# KANSAS

Greenwood County
Eureka Carnegie Library
Carnegie Libraries of Kansas TR
520 N. Main
Eureka 8/10/88 88001170

# MISSOURI

St. Louis Independent City Stockton, Robert Henry, House 3508 Samuel Shepard Dr. St. Louis 8/10/88 88001177

# **NEW YORK**

Oswego County Sloan, George B., Estate 107 W. Van Buren St. Oswego 8/11/88 88001237

# OKLAHOMA

Osage County
Hominy School
200 blk., S. Pettit St.
Hominy 8/12/88 88001183

Sequoyah County
Ellison #2 Site (348085)
Address Restricted
Short vicinity 8/11/88 88001234

# OKLAHOMA

Sequoyah County
Fears Site (348076)
Address Restricted
Nicut vicinity 8/11/88 88001235

#### OREGON

Klamath County Richardson--Ulrich House 636 Conger Ave. Klamath Falls 8/11/88 88001244

# Marion County

Marion County Housing Committee Demonstration House 140 Wilson St., S Salem 8/11/88 88001243

Multnomah County

Price, O. L., House 2681 SW Buena Vista Portland 8/11/88 88001242 Wortman, H. C., House 1111 SW Vista Ave. Portland 8/11/88 88001245

# UTAH

Wasatch County
Huber, John, House and Creamery
Off Snake Creek Rd.
Midway vicinity 8/11/88 88001182

# VIRGINIA

Pulaski County
Pulaski Historic Residential District
Roughly bounded by Eleventh St., Prospect, Madison and Washington Aves., Second St., and Henry Ave.
Pulaski 8/11/88 88001216

Multiple Resource Areas are identified by MRA Multiple Property Submissions are identified by MPS Thematic Resources are identified by TR NHL designates a National Historic Landmark The following properties were also entered in the National Register but were excluded from a previous notice:

MONTANA, Flathead County, Big Prairie vicinity, McCarthy, Margaret, Homestead (Settlement on the North Fork of the Flathead River, Glacier National Park TR), Glacier National Park (07/21/88) (88001095) MONTANA, Flathead County, Big Prairie vicinity, Miller, J. K., Homestead (Settlment on the North Fork of the Flathead River, Glacier National Park TR), Glacier National Park (07/21/88) (88001092)MONTANA, Flathead County, Big Prairie vicinity, Raferty, William, Homestead (Settlement on the North Fork of the Flathead River, Glacier National Park TR), Glacier National Park (07/21/88) (88001099) MONTANA, Flathead County, Big Prairie vicinity, Schoenberger, Anton, Homestead (Settlement on the North Fork of the Flathead River, Glacier National Park TR), Glacier National Park (07/21/88) (88001094)MONTANA, Flathead County, Big Prairie vicinity, Schoenberger, Charlie, Homestead (Settlement on the North Fork of the Flathead River, Glacier National Park TR), Glacier National Park (07/21/88) (88001093)MONTANA, Flathead County, Big Prairie vicinity, Walsh, Johnnie, Homestead (Settlement on the North Fork of the Flathead River, Glacier National Park TR), Glacier National Park (07/21/88) (88001096) MONTANA, Flathead County, Big Prairie vicinity, Walsh's, Johnnie, Guest Lodge (Settlement on the North Fork of the Flathead River, Glacier National Park TR), Glacier National Park (07/21/88)

NEBRASKA, <u>Butler County</u>, Surprise, <u>Surprise Opera House (Opera House Buildings in Nebraska 1867--1917 MPS)</u>, SE corner, intersection of Miller and River Sts. (07/06/88) (88000940) NEBRASKA, Cheyenne County, Lodgepole, Lodgepole Opera House (Opera House Buildings in Nebraska 1867--1917 MPS), W side of Oberfelder at Front (07/07/88) (88000947) NEBRASKA, Dawes County, Crawford, Army Theatre (Opera House Buildings in Nebraska 1867--1917 MPS), Fort Robinson State Park (07/07/88) (88000930)NEBRASKA, Jefferson County, Diller, Diller, Anna C., Opera House (Opera House Buildings in Nebraska 1867--1917 MPS), Commercial and Hilton (07/06/88) (88000932)
NEBRASKA, Knox County, Verdigre, Z.C.B.J. Opera House (Opera House Buildings in Nebraska 1867--1917 MPS), Fourth Ave. and Main (07/06/88) (88000846) NEBRASKA, Pawnee County, Steinauer, Steinauer Opera House (Opera House Buildings in Nebraska 1867--1917 MPS), 215 Main (07/07/88) (88000934)

(88001098)

NEBRASKA, Sheridan County, Rushville, Gourley's Opera House (Opera House Buildings in Nebraska 1867--1917 MPS), Second St. (07/06/88) (88000943)

NEBRASKA, Webster County, Bladen, IOOF Hall and Opera House (Opera House Buildings in Nebraska 1867--1917 MPS), Main St. (07/06/88) (88000953)

NEW MEXICO, Colfax County, Cimarron vicinity, Ring Place, The, Questa Ranger District, Carson National Forest, Forest Rds. 1950 and 1981A (07/19/88) (88001054)

NEW MEXICO, Grant County, Silver City, Bullard Hotel, 105 S.

Bullard St. (07/12/88) (88000435)

Additional information was accepted for the following properties:

MISSOURI, Washington County, Potosi vicinity, Cresswell, George, Furnace, MO F (07/19/88) (88000613)

NEBRASKA, <u>Dodge County</u>, Fremont, <u>Love--Larson Opera House (Opera House Buildings in Nebraska 1867--1917 MPS)</u>, 543--545 Broad (07/07/88) (74001107)

NEBRASKA, <u>Douglas County</u>, Omaha, <u>City National Bank Building and Creighton Orpheum Theatre (Opera House Buildings in Nebraska 1867--1917 MPS)</u>, 409 S. Sixteenth (07/07/88) (73001061)

The Cover was accepted for the following Multiple Property Submission:

IOWA, Polk County, Des Moines, The City Beautiful Movement and City Planning in Des Moines, Iowa 1892--1938 MPS (08/11/88)



# United States Department of the Interior

# TAKE N AMERICA

# NATIONAL PARK SERVICE

P.O. BOX 37127 WASHINGTON, D.C. 20013-7127

AUG 26 1988.

Director of the National Park Service is pleased to inform you that the following properties have been entered in the National Register of Historic Places beginning August 15, 1988 and ending August 19, 1988. For further information call (202) 343-9552.

STATE, County, Vicinity, Property, Address, (Date Listed)

ARIZONA, Pima County, Sutherland Wash Archeological District (08/15/88) (88000228)

SOUTH DAKOTA, Stanley County, Ft. Pierre II (39ST217) (19th Century South Dakota Trading Posts MPS) (08/15/88) (88000732)

TEXAS, Midland County, Midland, Turner, Fred and Juliette, House, 1705 W. Missouri (08/15/88) (88001148)

The following properties were also entered in the National Register but were excluded from a previous notice:

PENNSYLVANIA, Northampton County, Nazareth, Nazareth Historic District, Centered on Center and Main Sts. (08/11/88) (88001203)

RHODE ISLAND, Bristol County, Little Compton, Whalley, William, Homestead, 33 Burchard Ave. (08/03/88) (88001127)

Multiple Resource Areas are identified by MRA Multiple Property Submissions are identified by MPS Thematic Resources are identified by TR NHL designates a National Historic Landmark



# United States Department of the Interior



# NATIONAL PARK SERVICE

P.O. BOX 37127 WASHINGTON, D.C. 20013-7127

IN REPLY REFER TO

The Director of the National Park Service is pleased to inform you that the following properties have been entered in the National Register of Historic Places. For further information call 202/343-9552.

WEEKLY LIST OF LISTED PROPERTIES 8/22/88 THROUGH 8/26/88

KEY: Property Name, Multiple Name, Address/Boundary, City, Vicinity, Certification Date, Reference Number, NHL status

# ALABAMA

Baldwin County

First Baptist Church

Rural Churches of Baldwin County TR

N side D'Olive St.

Bay Minette 8/25/88 88001349

Latham United Methodist Church

Rural Churches of Baldwin County TR

E side Hwy. 59

Latham 8/25/88 88001350

Lebanon Chapel AME Church

Rural Churches of Baldwin County TR

Bounded by Young St. on the West an Middle St. on the North

Fairhope 8/25/88 88001351

Montgomery Hill Baptist Church

Rural Churches of Baldwin County TR

E side Hwy. 59 on CR 80

Tensaw 8/25/88 88001352

St. Mark's Lutheran Church

Rural Churches of Baldwin County TR

W side CR 83

Elberta 8/25/88 88001353

St. Patrick's Catholic Church

Rural Churches of Baldwin County TR

E side Hwy. 90

Loxley 8/25/88 88001354

St. Paul's Episcopal Church

Rural Churches of Baldwin County TR

N side Oak Ave.

Magnolia Springs 8/25/88 88001355

Stockton Methodist Church

Rural Churches of Baldwin County TR

E side Hwy. 59

Stockton 8/25/88 88001356

#### ALABAMA

Baldwin County
Swift Presbyterian Church
Rural Churches of Baldwin County TR
Swift Church Rd.
Miflin 8/25/88 88001357
Twin Beach AME Church
Rural Churches of Baldwin County TR
S side of CR 44
Fairhope 8/25/88 88001358

# Madison County

New Market Presbyterian Church 1723 New Market Rd. New Market 8/25/88 88001348

# CONNECTICUT

Fairfield County
Methodist Episcopal Church
61 E. Putnam Ave.
Greenwich 8/25/88 88001343

# Hartford County

East Granby Historic District
Church and East Sts., Nicholson and Rainbow Rds., N. Main, S chool and S. Main Sts.
East Granby 8/25/88 88001318

# Middlesex County

Broad Street Historic District
Roughly bounded by High, Washington, Broad and Church Sts.
Middletown 8/25/88 88001319

# Windham County

Dayville Historic District
Main and Pleasant Sts.
Killingly 8/25/88 88001422

## INDIANA

Allen County
Blackstone Building
112 W. Washington
Fort Wayne 8/24/88 88001219
Fort Wayne Printing Company Building
114 W. Washington St.
Fort Wayne 8/24/88 88001220
Kresge--Groth Building
914 S. Calhoun St.
Fort Wayne 8/25/88 88001223

# INDIANA Allen County Mohr, Louis, Block 119 W. Wayne St. Fort Wayne 8/26/88 88001222 Schmitz Block 926--930 S. Calhoun St. Fort Wayne 8/26/88 88001224 Bartholomew County McKinley School Seventeenth St. and Home Ave. Columbus 8/25/88 88001221 Marion County Buschmann, William, Block 968--972 Fort Wayne Ave. Indianapolis 8/26/88 88001225 IOWA Muscatine County Chicago, Rock Island and Pacific Railroad--Wilton Depot N. Railroad St. Wilton 8/25/88 88001326 KENTUCKY Wayne County Hotel Breeding 201--211 N. Main St. Monticello 8/25/88 88001315 NEW YORK

# NEW YORK Livingston County St. Rose Roman Catholic Church Complex Lake Ave. Lima 8/25/88 88001345

OHIO
Greene County
Old, The, Hotel
100--101 1/2 W. Main St.
Spring Valley 8/25/88 88001296

Licking County
Pitzer, Anthony, Jr., House
6019 White Chapel Rd.
Newark vicinity 8/25/88 88001297

# OHIO

Montgomery County
Dayton Young Men's Christian Association Building
117 W. Monument Ave.
Dayton 8/25/88 88001299

#### OREGON

Clatsop County

Uniontown--Alameda Historic District
Marine Dr. and Alameda Ave., between Hume and Hull Aves.
Astoria 8/25/88 88001311

Douglas County

Smith, Bernard Pitzer, House 15892 Old Hwy. 99, S Myrtle vicinity 8/25/88 88001313

Multnomah County

Young, John Eben, House 916 S.W. King St. Portland 8/25/88 88001312

# PUERTO RICO

Mayaguez Municipality
Cementerio Municipal de Mayaguez
Cemeteries in Puerto Rico, 1804--1920 MPS
Southern end of Post St.
Mayaguez 8/25/88 88001247

Ponce Municipality

Cementerio Catolico San Vicente de Paul Cementeries in Puerto Rico, 1804--1920 MPS Off PR 10 Ponce 8/25/88 88001249

# SOUTH DAKOTA

Hand County
Miller Ree Creek Bridge
W edge of Miller
Miller 8/25/88 88001314

# VIRGINIA

Pulaski County Hoge, John, House NW side of VA 617 Belspring vicinity 8/25/88 88001320 WEST VIRGINIA
Randolph County
See--Ward House
US 219/250
Mill Creek vicinity 8/25/88 88000671

Multiple Resource Areas are identified by MRA Multiple Property Submissions are identified by MPS Thematic Resources are identified by TR NHL designates a National Historic Landmark

The following properties were also entered in the National Register but were excluded from a previous notice:

NEW JERSEY, <u>Hunterdon County</u>, Little York, <u>Little York Historic District</u>, CR 614 and Sweet Hollow Rd. (08/04/88) (88001207)



# United States Department of the Interior

# NATIONAL PARK SERVICE

P.O. BOX 37127 WASHINGTON, D.C. 20013-7127

SEP 9 1988



The Director of the National Park Service is pleased to inform you that the following properties have been entered in the National Register of Historic Places. For further information call 202/343-9552.

> WEEKLY LIST OF LISTED PROPERTIES 8/29/88 THROUGH 9/02/88

KEY: Property Name, Multiple Name, Address/Boundary, City, Vicinity, Certification Date, Reference Number, NHL status

# **GEORGIA**

Cobb County Mable, Robert, House and Cemetery 5239 Floyd Rd. Mableton 9/01/88 87001345

Fulton County Long, Crawford W., Memorial Hospital 35 Linden Ave., NE Atlanta 9/01/88 88001465

# **MASSACHUSETTS**

Barnstable County Rowell House Gull Pond Rd. Wellfleet 9/01/88 88001458

Berkshire County New Boston Inn Jct. of MA 8 and MA 57 Sandisfield 9/01/88 88001459

Franklin County Burkeville Covered Bridge Main Poland Rd. over South River Conway 9/01/88 88001456

Middlesex County Shirley Center Historic District Brown, Center, Horsepond, Parker and Whitney Rds. Shirley 9/01/88 88001454

#### MONTANA

Ravalli County

Hamilton Commercial Historic District

Hamilton MRA

Main, N. Second, S. Second, S. Third, and State Sts.

Hamilton 9/01/88 88001273

Hamilton Southside Residential Historic District

Hamilton MRA

S. First, S. Second, S. Third, S. Fourth, and S. Fifth Sts.

Hamilton 9/01/88 88001272

Rocky Mountain Laboratory Historic District

Hamilton MRA

900 blk. of Fourth St.

Hamilton 9/01/88 88001274

# NEW HAMPSHIRE

Grafton County

Lyme Common Historic District

Dorchester Rd., John Tomson Way, On the Common; Pleasant and Union Sts., E. Thetford Rd., Main and Market Sts.

Lyme 9/01/88 88001435

# NEW YORK

Albany County

Clinton Avenue Historic District

Along Clinton Ave. from Quail to N. Pearl Sts.

Albany 9/01/88 88001445

Franklin County

Joseph, Beth, Synagogue

Lake and Mill Sts.

Tupper Lake 9/01/88 88001441

Hamilton County

Wells Baptist Church

Main St.

Wells 9/01/88 88001440

### NORTH CAROLINA

Granville County

Adoniram Masonic Lodge

Granville County MPS

Jct. of NC 1410 and NC 1300

Cornwall vicinity 8/31/88 88001253

Bobbitt -- Rogers House and Tobacco Manufactory District

Granville County MPS

Address Restricted

Wilton vicinity 8/31/88 88001262

NORTH CAROLINA Granville County Brassfield Baptist Church Granville County MPS NC 96 and NC 1700 Wilton vicinity 8/31/88 88001267 Central Orphanage Granville County MPS Antioch Dr. and Raleigh Rd. Oxford 8/31/88 88001257 First National Bank Building Granville County MPS 302 Main St. Creedmoor 8/31/88 88001254 Harris--Currin House Granville County MPS Address Restricted Wilton vicinity 8/31/88 88001258 Hunt, Joseph P., Farm Granville County MPS NC 1514 Dexter vicinity 8/31/88 88001265 Lawrence, John P., Plantation Granville County MPS NC 1700 Grissom vicinity 8/31/88 88001264 Littlejohn, Joseph B., House Granville County MPS 219 Devin St. Oxford 8/31/88 88001268 Mount Energy Historic District Granville County MPS NC 1636 and NC 56 Mount Energy 8/31/88 88001266 Oliver--Morton Farm Granville County MPS NC 1417 Oak Hill vicinity 8/31/88 88001269 Royster, John Henry, Farm Granville County MPS Address Restricted Bullock vicinity 8/31/88 88001260 Salem Methodist Church Granville County MPS NC 1522 Huntsboro vicinity 8/31/88 88001259 Sherman, Elijah, Farm Granville County MPS US 158 Berea vicinity 8/31/88 88001256 Stovall, John W., Farm Granville County MPS NC 1507 Stovall vicinity 8/31/88 88001270

```
NORTH CAROLINA
  Granville County
    Tunstall, Eldon B., Farm
      Granville County MPS
      NC 1500
      Bullock vicinity 8/31/88 88001255
    Winston, Obediah, Farm
      Granville County MPS
      NC 1638
      Creedmoor vicinity 8/31/88 88001261
OHIO
  Cuyahoga County
    Newton Avenue Historic District
      9700--10003 Newton Ave.
      Cleveland 8/31/88 88001298
OREGON
 Multnomah County
    Ladd's Addition Historic District
      Bounded by S.E. Division, Hawthorne, Twelfth and Twentieth S
      ts.
      Portland 8/31/88 88001310
PUERTO RICO
  Manati Municipality
    Brunet--Calaf Residence
      Quinones corner of Patriota Pozo St.
      Manati 9/01/88 88001306
    La Colectiva Tabacalera
      18 Quinones St.
      Manati 9/01/88 88001305
RHODE ISLAND
  Providence County
    Bridgham--Arch--Wilson Streets Historic District
      Roughly bounded by Lester and Bridgham Sts., Elmwood Ave., W
      arren and Dexter Sts.
      Providence 9/01/88 88001433
VERMONT
  Franklin County
    St. Bartholomew's Episcopal Church
      VT 118
      Montgomery 9/01/88 88001467
```

# VERMONT

Windham County
Dover Town Hall
School House Rd.
Dover 9/01/88 88001466

# WISCONSIN

Iowa County
Roberts House
Barneveld MRA
302 Front St.
Barneveld 9/01/88 86002311

Multiple Resource Areas are identified by MRA Multiple Property Submissions are identified by MPS Thematic Resources are identified by TR NHL designates a National Historic Landmark The following properties were also entered in the National Register but were excluded from a previous notice:

MONTANA, Ravalli County, Hamilton, Bean, Daniel V., House (Hamilton MRA), 611 N. Second (08/26/88) (88001288)

MONTANA, Ravalli County, Hamilton, Blood, Oliver, House (Hamilton MRA), 524 S. First St. (08/26/88) (88001279)

MONTANA, Ravalli County, Hamilton, Conway House (Hamilton MRA), 805 S. Fourth St. (08/26/88) (88001291)

MONTANA, Ravalli County, Hamilton, Drinkenberg's, F. H., First Home (Hamilton MRA), 701 N. Second (08/26/88) (88001289)

MONTANA, Ravalli County, Hamilton, Ellis, E. G., House (Hamilton MRA), 801 N. Third (08/26/88) (88001281)

MONTANA, Ravalli County, Hamilton, Gill, Sherman, House (Hamilton MRA), 605 N. Third (08/26/88) (88001282)

MONTANA, Ravalli County, Hamilton, Foye Rental Houses (Hamilton MRA), 819 and 821 N. Fourth (08/26/88) (88001292)

MONTANA, Ravalli County, Hamilton, Goff House (Hamilton MRA), 115 N. Fifth (08/26/88) (88001283) MONTANA, Ravalli County, Hamilton, Gordon House (Hamilton MRA), 806 S. Fourth (08/26/88) (88001294)

MONTANA, Ravalli County, Hamilton, Granke, Charles, House (Hamilton MRA), 406 S. Seventh St. (08/26/88) (88001278)

MONTANA, Ravalli County, Hamilton, Hoffman, Charles, House (Hamilton MRA), 807 S. Third (08/26/88) (88001277)

MONTANA, Ravalli County, Hamilton, Lagerquist, John, House (Hamilton MRA), 701 N. Fourth (08/26/88) (88001284)

MONTANA, Ravalli County, Hamilton, McGlauflin House (Hamilton MRA), 518 S. Eighth (08/26/88) (88001276)

MONTANA, Ravalli County, Hamilton, Pine Apartments (Hamilton MRA), 804 S. Fourth St. (08/26/88) (88001295)

MONTANA, Ravalli County, Hamilton, Reinkeh, Allison, House (Hamilton MRA), 207 Adirondac St. (08/26/88) (88001280)

MONTANA, Ravalli County, Hamilton, Stout, John, House (Hamilton MRA), 1000 S. First (08/26/88) (88001290)

MONTANA, Ravalli County, Hamilton, Trosdahl, Erick, House (Hamilton MRA), 206 S. Seventh (08/26/88) (88001275)

MONTANA, Ravalli County, Hamilton, VFW Club (Hamilton MRA), 930 Adirondae (08/26/88) (88001287)

MONTANA, Ravalli County, Hamilton, Wallin, Frank, House (Hamilton MRA), 608 N. Seventh (08/26/88) (88001293)

MONTANA, Ravalli County, Hamilton, Wamsley, Other C., House (Hamilton MRA), 200 N. Fifth St. (08/26/88) (88001285)

NEW MEXICO, Santa Fe County, Santa Fe, Archbishop Lamy's Chapel, Bishop's Lodge Rd. (08/19/88) (88000897)

PUERTO RICO, Manati County, Manati, Plaza del Mercado de Manati, Quinones, Padial and Baldorioty Sts. (08/19/88) (88001303)

Additional information has been accepted for the cover of the Granville County MPS effective (8/31/88) located in NORTH CAROLINA



# United States Department of the Interior

# PHIOX IN

# NATIONAL PARK SERVICE

P.O. BOX 37127 WASHINGTON, D.C. 20013-7127

SEP | 6 1988

IN REPLY REFER TO:

The Director of the National Park Service is pleased to inform you that the following properties have been entered in the National Register of Historic Places. For further information call 202/343-9552.

WEEKLY LIST OF LISTED PROPERTIES 9/05/88 THROUGH 9/09/88

KEY: Property Name, Multiple Name, Address/Boundary, City, Vicinity, Certification Date, Reference Number, NHL status

#### ALASKA

Juneau Borough-Census Area Fries Miners' Cabins 500 blk., Kennedy St. Juneau 9/08/88 88001347

# COLORADO

San Juan County
Cascade Boy Scout Camp
Adjacent to Lime Creek Rd., San Juan National Forest
Durango vicinity 9/08/88 88001529

# FLORIDA

Lee County
Ford, Henry, Estate
2400 McGregor Blvd.
Fort Myers 9/08/88 88001822

# **GEORGIA**

Bartow County
Pine Log Methodist Church, Campground, and Cemetery
GA 140, W of US 411
Rydal vicinity 9/09/88 86002176

# IOWA

Polk County
Denny, Professor Charles O., House
Drake University and Related Properties in Des Moines, Iowa,
1881--1918 MPS
1084 Twenty-fifth St.
Des Moines 9/08/88 88001329

IOWA Polk County Drake University Campus Historic District Drake University and Related Properties in Des Moines, Iowa, 1881-1918 MPS Roughly two blks. along University Ave. near Twenty-fifth St Des Moines 9/08/88 88001341 Kirkham, Francis M., House Drake University and Related Properties in Des Moines, Iowa, 1881--1918 MPS 1026 Twenty-fourth St. Des Moines 9/08/88 88001328 Knotts, Nellie and Thomas, House Drake University and Related Properties in Des Moines, Iowa, 1881--1918 MPS 1021 Twenty-sixth St. Des Moines 9/08/88 88001333 Lord, Richard T. C., and William V. Wilcox House Drake University and Related Properties in Des Moines, Iowa, 1881--1918 MPS 2416 Kingman Blvd. Des Moines 9/08/88 88001336 Norman Apartment Building Drake University and Related Properties in Des Moines, Iowa, 1881--1918 MPS 3103 University Ave. Des Moines 9/08/88 88001327 Reynolds, Anson O., House Drake University and Related Properties in Des Moines, Iowa, 1881--1918 MPS 1022 Twenty-sixth St. Des Moines 9/08/88 88001331 Scott, Mary A. and Caleb D., House Drake University and Related Properties in Des Moines, Iowa, 1881--1918 MPS 1014 Twenty-sixth St. Des Moines 9/08/88 88001332 Sherman, Lampson P., House Drake University and Related Properties in Des Moines, Iowa, 1881--1918 MPS 1052 Twenty-sixth St. Des Moines 9/08/88 88001335 Stuart, Dr. Richard and Paulina, House Drake University and Related Properties in Des Moines, Iowa, 1881--1918 MPS 1060 Twenty-fifth St. Des Moines 9/08/88 88001330 KENTUCKY Oldham County Central La Grange Historic District Primarily along Washington, Main, and Jefferson Sts., Kentuc ky Ave., and First through Sixth Aves. La Grange 9/08/88 88001316

```
OHIO
```

Highland County
Saint Mary's Episcopal Church and Parish House
232 N. High St.
Hillsboro 9/08/88 88001421

# OKLAHOMA

Alfalfa County

Cherokee Armory

WPA Public Bldgs., Recreational Facilities and Water Quality Improvements in Northwestern Oklahoma, 1935--1943 TR Second and Kansas Sts.

Cherokee 9/08/88 88001371

# Atoka County

Atoka Armory

WPA Public Bldgs., Recreational Facilities and Cemetery Improvements in Southeastern Oklahoma, 1935--1943 TR Ohio and C Sts.

Atoka 9/08/88 88001372

Atoka Community Building

WPA Public Bldgs., Recreational Facilities and Cemetery Improvements in Southeastern Oklahoma, 1935--1943 TR First and Delaware Sts. Atoka 9/08/88 88001373

# Bryan County

Caddo Community Building

WPA Public Bldgs., Recreational Facilities and Cemetery Improvements in Southeastern Oklahoma, 1935--1943 TR E. Buffalo St.

Caddo 9/08/88 88001376

Lee, Robert E., School

WPA Public Bldgs., Recreational Facilities and Cemetery Improvements in Southeastern Oklahoma, 1935--1943 TR

Ninth and Louisiana Sts.

Durant 9/08/88 88001374

Roberta School Campus

WPA Public Bldgs., Recreational Facilities and Cemetery Improvements in Southeastern Oklahoma, 1935--1943 TR Off OK E70

Durant vicinity 9/08/88 88001377

Williams, Robert Lee, Public Library

WPA Public Bldgs., Recreational Facilities and Cemetery Improvements in Southeastern Oklahoma, 1935--1943 TR Fourth and Beech Sts.

Durant 9/08/88 88001375

# Canadian County

Goff, William I. and Magdalen M., House 506 S. Evans El Reno 9/08/88 88001317

# OKLAHOMA Choctaw County Hugo Armory WPA Public Bldgs., Recreational Facilities and Cemetery Impr ovements in Southeastern Oklahoma, 1935--1943 TR Jefferson and Third Sts. Hugo 9/08/88 88001378 Hugo Public Library WPA Public Bldgs., Recreational Facilities and Cemetery Impr ovements in Southeastern Oklahoma, 1935--1943 TR E. Jefferson St. Hugo 9/08/88 88001379 Speer School WPA Public Bldgs., Recreational Facilities and Cemetery Impr ovements in Southeastern Oklahoma, 1935--1943 TR Off US 271 E on a county road Hugo vicinity 9/08/88 88001380 Spencerville School Campus WPA Public Bldgs., Recreational Facilities and Cemetery Impr ovements in Southeastern Oklahoma, 1935--1943 TR S of Spencerville Spencerville vicinity 9/08/88 88001381 Coal County Coalgate School Gymnasium -- Auditorium WPA Public Bldgs., Recreational Facilities and Cemetery Impr ovements in Southeastern Oklahoma, 1935--1943 TR Fox and Frev Sts. Coalgate 9/08/88 88001382 Garfield County Enid Armory WPA Public Bldgs., Recreational Facilities and Water Quality Improvements in Northwestern Oklahoma, 1935--1943 TR Sixth and Elm Sts. Enid 9/08/88 88001370 Grant County Dayton School WPA Public Bldgs., Recreational Facilities and Water Quality Improvements in Northwestern Oklahoma, 1935--1943 TR SE of Lamont Lamont vicinity 9/08/88 88001369 Medford Bathhouse and Swimming Pool WPA Public Bldgs., Recreational Facilities and Water Quality Improvements in Northwestern Oklahoma, 1935--1943 TR Guthrie and Fifth Sts. Medford 9/08/88 88001368 Harper County Buffalo City Park Pavilion WPA Public Bldgs., Recreational Facilities and Water Quality Improvements in Northwestern Oklahoma, 1935--1943 TR US 64

Buffalo 9/08/88 88001367

OKLAHOMA Haskell County Kinta High School WPA Public Bldgs., Recreational Facilities and Cemetery Impr ovements in Southeastern Oklahoma, 1935--1943 TR OK 2 Kinta 9/08/88 88001383 Stigler School Gymnasium--Auditorium WPA Public Bldgs., Recreational Facilities and Cemetery Impr ovements in Southeastern Oklahoma, 1935--1943 TR Fourth and E Sts. Stigler 9/08/88 88001384 Hughes County Dustin Agricultural Building WPA Public Bldgs., Recreational Facilities and Cemetery Impr ovements in Southeastern Oklahoma, 1935--1943 TR Rutherford and Fourth Sts.

Dustin 9/08/88 88001385 Holdenville Armory

WPA Public Bldgs., Recreational Facilities and Cemetery Improvements in Southeastern Oklahoma, 1935--1943 TR

US 270 and N. Butts St.

Holdenville 9/08/88 88001386

Moss School Gymnasium

WPA Public Bldgs., Recreational Facilities and Cemetery Improvements in Southeastern Oklahoma, 1935--1943 TR

Off the intersection of US 270 and US 75

Holdenville vicinity 9/08/88 88001388

Spaulding School Gymnasium--Auditorium

WPA Public Bldgs., Recreational Facilities and Cemetery Improvements in Southeastern Oklahoma, 1935--1943 TR

Section Line Hwy. and Second St.

Spaulding 9/08/88 88001389

Wetumka Armory

WPA Public Bldgs., Recreational Facilities and Cemetery Improvements in Southeastern Oklahoma, 1935--1943 TR

St. Louis and Wetumka Sts.

Wetumka 9/08/88 88001390

Wetumka Cemetery Pavilion and Fence

WPA Public Bldgs., Recreational Facilities and Cemetery Improvements in Southeastern Oklahoma, 1935--1943 TR E of Wetumka

Wetumka vicinity 9/08/88 88001391

# Kay County

Blackwell Armory

WPA Public Bldgs., Recreational Facilities and Water Quality Improvements in Northwestern Oklahoma, 1935--1943 TR Sixth and Doolin Sts.

Blackwell 9/08/88 88001366

# **OKLAHOMA** Kay County Blaine Stadium and Fieldhouse WPA Public Bldgs., Recreational Facilities and Water Quality Improvements in Northwestern Oklahoma, 1935--1943 TR Fifth and Brookfield Sts. Ponca City 9/08/88 88001364 Newkirk Water Purification Plant WPA Public Bldgs., Recreational Facilities and Water Quality Improvements in Northwestern Oklahoma, 1935--1943 TR Tenth and Elm Sts. 9/08/88 88001365 Newkirk Tonkawa Armory WPA Public Bldgs., Recreational Facilities and Water Quality Improvements in Northwestern Oklahoma, 1935--1943 TR Third and North Sts. Tonkawa 9/08/88 88001363 Latimer County Ash Creek School WPA Public Bldgs., Recreational Facilities and Cemtery Impro vements in Southeastern Oklahoma, 1935--1943 TR Off Ash Creek Rd. Wilburton vicinity 9/08/88 88001392 Bowers School WPA Public Bldgs., Recreational Facilities and Cemetery Impr ovements in Southeastern Oklahoma, 1935--1943 TR Off US 270 on county road Wilburton vicinity 9/08/88 88001393 Cambria School WPA Public Bldgs., Recreational Facilities and Cemetery Impr ovements in Southeastern Oklahoma, 1935--1943 TR NE of Hartshorne Hartshorne vicinity 9/08/88 88001394 Colony Park Pavilion WPA Public Bldgs., Recreational Facilities and Cemetery Impr ovements in Southeastern Oklahoma, 1935--1943 TR Veterans Colony Wilburton vicinity 9/08/88 88001395 Degnan School WPA Public Bldgs., Recreational Facilities and Cemetery Impr ovements in Southeastern Oklahoma, 1935--1943 TR NW of Wilburton off OK 2 Wilburton vicinity 9/08/88 88001396 Panola High School and Gymnasium WPA Public Bldgs., Recreational Facilities and Cemetery Impr ovements in Southeastern Oklahoma, 1935--1943 TR Off US 270, on the southside of the railroad tracks Panola 9/08/88 88001397 Le Flore County Arkoma School WPA Public Bldgs., Recreational Facilities and Cemetery Impr ovements in Southeastern Oklahoma, 1935--1943 TR Arkoma and Blocker Sts.

Arkoma 9/08/88 88001398

```
OKLAHOMA
 Le Flore County
   Dog Creek School
     WPA Public Bldgs., Recreational Facilities and Cemetery Impr
      ovements in Southeastern Oklahoma, 1935--1943 TR
     SW of Shady Point
      Shady Point vicinity 9/08/88 88001399
   Poteau Community Building
     WPA Public Bldgs., Recreational Facilities and Cemetery Impr
     ovements in Southeastern Oklahoma, 1935--1943 TR
     Hill and Hopkins Sts.
      Poteau 9/08/88 88001403
    Poteau School Gymnasium--Auditorium
     WPA Public Bldgs., Recreational Facilities and Cemetery Impr
      ovements in Southeastern Oklahoma, 1935--1943 TR
     Walter and Parker Sts.
      Poteau 9/08/88 88001404
    Shady Point School
     WPA Public Bldgs., Recreational Facilities and Cemetery Impr
      ovements in Southeastern Oklahoma, 1935--1943 TR
      NE edge of the community
      Shady Point 9/08/88 88001405
    Summerfield School
     WPA Public Bldgs., Recreational Facilities and Cemetery Impr
      ovements in Southeastern Oklahoma, 1935--1943 TR
      Off US 271
      Summerfield 9/08/88 88001406
    Tucker School
      WPA Public Bldgs., Recreational Facilities and Cemetery Impr
      ovements in Southeastern Oklahoma, 1935--1943 TR
      Off US 59
      Spiro vicinity 9/08/88 88001407
    Twyman Park
      WPA Public Bldgs., Recreational Facilities and Cemetery Impr
      ovements in Southeastern Oklahoma, 1935--1943 TR
      West St.
      Poteau vicinity 9/08/88 88001402
    Williams School
      WPA Public Bldgs., Recreational Facilities and Cemetery Impr
      ovements in Southeastern Oklahoma, 1935--1943 TR
      NW of Cameron
      Cameron vicinity 9/08/88 88001408
 McCurtain County
    Idabel Armory
     WPA Public Bldgs., Recreational Facilities and Cemetery Impr
      ovements in Southeastern Oklahoma, 1935--1943 TR
      Washington and SE Avenue F Sts.
      Idabel 9/08/88 88001409
    Valliant School Gymnasium--Auditorium
      WPA Public Bldgs., Recreational Facilities and Cemetery Impr
      ovements in Southeastern Oklahoma, 1935--1943 TR
      Wilbor and Lucas Sts.
      Valliant 9/08/88 88001410
```

OKLAHOMA Noble County Perry Armory WPA Public Bldgs., Recreational Facilities and Water Quality Improvements in Northwestern Oklahoma, 1935--1943 TR Delaware and Fourteenth Sts. Perry 9/08/88 88001362 Rein School WPA Public Bldgs., Recreational Facilities and Water Quality Improvements in Northwestern Oklahoma, 1935--1943 TR Off US 177 Ponca City vicinity 9/08/88 88001361 Pittsburg County Cole Chapel School WPA Public Bldgs., Recreational Facilities and Cemetery Impr ovements in Southeastern Oklahoma, 1935--1943 TR N of Hartshorne Hartshorne vicinity 9/08/88 88001411 Lee, Jeff, Park Bath House and Pool WPA Public Bldgs., Recreational Facilities and Cemetery Impr ovements in Southeastern Oklahoma, 1935--1943 TR Third and Fillmore Sts. McAlester 9/08/88 88001413 McAlester Armorv WPA Public Bldgs., Recreational Facilities and Cemetery Impr ovements in Southeastern Oklahoma, 1935--1943 TR Third and Polk Sts. McAlester 9/08/88 88001412 New State School WPA Public Bldgs., Recreational Facilities and Cemetery Impr ovements in Southeastern Oklahoma, 1935--1943 TR S of Hartshorne near North Fork Elm Creek Hortshorne vicinity 9/08/88 88001414 Pittsburg School and Gymnasium WPA Public Bldgs., Recreational Facilities and Cemetery Impr ovements in Southeastern Oklahoma, 1935--1943 TR Off OK 63 Pittsburg 9/08/88 88001415 Tipton Ridge School WPA Public Bldgs., Recreational Facilities and Cemetery Impr ovements in Southeastern Oklahoma, 1935--1943 TR N of Blocker Blocker vicinity 9/08/88 88001417 Pushmataha County Clayton High School--Auditorium WPA Public Bldgs., Recreational Facilities and Cemetery Impr ovements in Southeastern Oklahoma, 1935-1943 TR W. Pine St. Clayton 9/08/88 88001418

# OKLAHOMA

Pushmataha County

Fewell School

WPA Public Bldgs., Recreational Facilities and Cemetery Improvements in Southeastern Oklahoma, 1935--1943 TR Off OK 144

Nashoba vicinity 9/08/88 88001419

Snow School

WPA Public Bldgs., Recreational Facilities and Cemetery Improvements in Southeastern Oklahoma, 1935--1943 TR
US 271

Snow 9/08/88 88001420

# Woods County

Alva Armory

WPA Public Bldgs., Recreational Facilities and Water Quality Improvements in Northwestern Oklahoma, 1935--1943 TR Choctaw and Third Sts.
Alva 9/08/88 88001360

# Woodward County

Woodward Crystal Beach Park

WPA Public Bldgs., Recreational Facilities and Water Quality Improvements in Northwestern Oklahoma, 1935--1943 TR Jim Ben and Temple Houston Sts. Woodward 9/08/88 88001359

#### OREGON

Clackamas County
Hall--Chaney House
10200 SE Cambridge La.
Milwaukie 9/08/88 88001522

# Clatsop County

Warren, Daniel Knight, House 107 Skipanon Rd. Warrenton 9/08/88 88001521

# Klamath County

Valley Hospital 405 Pine St. Klamath Falls 9/08/88 88001524

# Lane County

Pacific Cooperative Poultry Producers Egg-Taking Station 506 Olive St.
Eugene 9/08/88 88001523

# Multnomah County

Lipman--Wolfe and Company Building 521 SW Fifth Ave.
Portland 9/08/88 88001531

PUERTO RICO Arecibo Municipality Casa de la Diosa Mita 251 Fernandez Juncos St. Arecibo 9/09/88 88000966 Mayaguez Municipality Baunin, Baldomero, Residence Calle Ramos Antonini No. 62 Mayaguez 9/09/88 88000687 Esmoris, Duran, Residencia Mendez Vigo B204 L204 Mayaguez 9/07/88 88000655 TENNESSEE Henry County Bruce, H. L., House Paris MRA 202 S. Poplar St. Paris 9/07/88 88001431 Jernigan, E. K., House Paris MRA 207 Dunlap St. Paris 9/07/88 88001429 Jernigan, Thomas P., House Paris MRA 918 Dunlap St. Paris 9/07/88 88001430 Lee, Robert E., School Paris MRA 402 Lee St. Paris 9/07/88 88001426 North Poplar Historic District Paris MRA Along sections of N. Poplar St. and E. Church St. Paris 9/07/88 88001428 Paris Commercial Historic District Paris MRA Along sections of E. and W. Wood, W. Washington, N. and S. P oplar, N. and S. Market, Fentress and W. Blythe Sts. Paris 9/07/88 88001424 Sweeney, Judge John C., House Paris MRA 1212 Chickasaw Rd. Paris 9/07/88 88001427 West Paris Historic District Paris MRA Along sections of W. Washington, N. College and Hudson Sts. Paris 9/07/88 88001432 White, Charles M., House

Paris MRA

403 Whitehall Circle Paris 9/07/88 88001425

# TENNESSEE

Knox County
Gibbs, Nicholas, House
Emory Rd.
Knoxville 9/09/88 88001447

Sullivan County
Bristol Virginia--Tennessee Slogan Sign
E. State St.
Bristol 9/08/88 88001568

# WASHINGTON

Pend Oreille County
Metaline Falls School
302 Park
Metaline Falls 9/08/88 88001518

Yakima County

Holtzinger, C. M., Fruit Company Building
N. Second Ave. and W. Yakima Ave.
Yakima 9/08/88 88001517
Union Pacific Freight Building
104 W. Yakima Ave.
Yakima 9/08/88 88001519

Multiple Resource Areas are identified by MRA Multiple Property Submissions are identified by MPS Thematic Resources are identified by TR NHL designates a National Historic Landmark The following properties were also entered in the National Register but were excluded from a previous notice:

# **MASSACHUSETTS**

Berkshire County

Monument Square-Eagle Street Historic District (Boundary Increase)

North Adams MRA

Roughly bounded by Holden, Center and Union Sts., East Middle School, Summer

and Main Sts.

North Adams 8/25/88 85003623

# Bristol County

Tucker Farm

1178 Tucker Rd.

Dartmouth 8/25/88 88000705

# Worcester County

Lunenburg Historic District

Leominster Rd., Highland St., Oak and Massachusetts Aves., Main St.,

and Lancaster Ave.

Lunenburg 8/24/88 87001060

# MISSOURI

Jackson County

Coca-Cola Building

2101--11 Grand Ave.

Kansas City 8/18/88 88001300

# NEW MEXICO

Eddy County

Caverns, The, Historic District

End of NM 7

Carlsbad vicinity 8/18/88 88001173

# NEW YORK

Dutchess County

Reformed Dutch Church of Fishkill Landing

44--50 Ferry St.

Beacon 8/31/88 88001438

# Otsego County

Wright, Roswell, House

25 Main St.

Unadilla 9/01/88 88001271

# NORTH DAKOTA

Ramsey County

Newport Apartments

601 Seventh St.

Devils Lake 7/11/88 88000985



# United States Department of the Interior

# NATIONAL PARK SERVICE

P.O. BOX 37127 WASHINGTON, D.C. 20013-7127 SEP 2 3 1988

IN REPLY REFER TO:

The Director of the National Park Service is pleased to inform you that the following properties have been entered in the National Register of Historic Places. For further information call 202/343-9552.

> WEEKLY LIST OF LISTED PROPERTIES 9/12/88 THROUGH

KEY: Property Name, Multiple Name, Address/Boundary, City, Vicinity, Certification Date, Reference Number, NHL status

# ARKANSAS

Hot Spring County Jones Mill Site (3HS28) Address Restricted Jones Mill vicinity 9/12/88 87001385

# CALIFORNIA

Santa Barbara County SS WINFIELD SCOTT (Steamship) Address Restricted Anacapa Island vicinity 9/12/88 87002111

# CONNECTICUT

Hartford County

Barber, Giles, House

18th and 19th Century Brick Architecture of Windsor TR 411--413 Windsor Ave.

Windsor 9/15/88 88001498

Case, Benomi, House

18th and 19th Century Brick Architecture of Windsor TR 436 Rainbow Rd.

Windsor 9/15/88 88001497

Chapman, Taylor, House

18th and 19th Century Brick Architecture of Windsor TR 407 Palisado Ave.

Windsor 9/15/88 88001492

Ellsworth, Horace H., House

18th and 19th Century Brick Architecture of Windsor TR 316 Palisado Ave.

Windsor 9/15/88 88001489

# CONNECTICUT

Hartford County

First Church Parsonage

18th and 19th Century Brick Architecture of Windsor TR 160 Palisado Ave.

Windsor 9/15/88 88001488

Former Fire Station

18th and 19th Century Brick Architecture of Windsor TR 14 Maple Ave.

Windsor 9/15/88 88001485

Grace Church Rectory

18th and 19th Century Brick Architecture of Windsor TR 301 Broad St.

Windsor 9/15/88 88001477

Hartford & New Haven Railroad Depot

18th and 19th Century Brick Architecture of Windsor TR Central St.

Windsor 9/15/88 88001479

Hartford & New Haven Railroad--Freight Depot

18th and 19th Century Brick Architecture of Windsor TR 40 Central St.

Windsor 9/15/88 88001505

Harvey, William H., House

18th and 19th Century Brick Architecture of Windsor TR 1173 Windsor Ave.

Windsor 9/15/88 88001503

Hathaways Store

18th and 19th Century Brick Architecture of Windsor TR 32 East St.

Windsor 9/15/88 88001482

Hayden, Captain Nathaniel, House

18th and 19th Century Brick Architecture of Windsor TR 128 Hayden Station Rd.

Windsor 9/15/88 88001483

House at 111 Maple Avenue

18th and 19th Century Brick Architecture of Windsor TR 111 Maple Ave.

Windsor 9/15/88 88001486

House at 130 Hayden Station Road

18th and 19th Century Brick Architecture of Windsor TR 130 Hayden Station Rd.

Windsor 9/15/88 88001484

House at 44 Court Street

18th and 19th Century Brick Architecture of Windsor TR 44 Court St.

Windsor 9/15/88 88001480

House at 736 Palisado Avenue

18th and 19th Century Brick Architecture of Windsor TR 736 Palisado Ave.

Windsor 9/15/88 88001494

Loomis, Capt. James, House

18th and 19th Century Brick Architecture of Windsor TR 881 Windsor Ave.

Windsor 9/15/88 88001499

```
CONNECTICUT
```

Hartford County

Loomis, Col. James, House

18th and 19th Century Brick Architecture of Windsor TR 208--210 Broad St.

Windsor 9/15/88 88001476

Loomis, George G., House

18th and 19th Century Brick Architecture of Windsor TR 1003 Windsor Ave.

Windsor 9/15/88 88001500

Loomis, Gordon, House

18th and 19th Century Brick Architecture of Windsor TR 1021 Windsor Ave.

Windsor 9/15/88 88001501

Loomis, Ira, Jr., House

18th and 19th Century Brick Architecture of Windsor TR 1053 Windsor Ave.

Windsor 9/15/88 88001502

Magill, Henry, House

18th and 19th Century Brick Architecture of Windsor TR 390 Palisado Ave.

Windsor 9/15/88 88001491

Mills, Timothy Dwight, House

18th and 19th Century Brick Architecture of Windsor TR 184 Deerfield Rd.

Windsor 9/15/88 88001481

Moore, Edward and Ann, House

18th and 19th Century Brick Architecture of Windsor TR 464 Broad St.

Windsor 9/15/88 88001478

Murphy, Patrick, House

18th and 19th Century Brick Architecture of Windsor TR 345 Palisado Ave.

Windsor 9/15/88 88001490

Payne, Daniel, House

18th and 19th Century Brick Architecture of Windsor TR 27 Park Ave.

Windsor 9/15/88 88001495

Phelps, Eli, House

18th and 19th Century Brick Architecture of Windsor TR 18 Marshall Phelps Rd.

Windsor 9/15/88 88001487

Shelton, William, House

18th and 19th Century Brick Architecture of Windsor TR 40 Pleasant St.

Windsor 9/15/88 88001496

Stony Hill School

18th and 19th Century Brick Architecture of Windsor TR 1195 Windsor Ave.

Windsor 9/15/88 88001504

Sweetland, Sophia, House

18th and 19th Century Brick Architecture of Windsor TR 458 Palisado Ave.

Windsor 9/15/88 88001493

#### CONNECTICUT

New Haven County

Branford Point Historic District

Roughly along Harbor St. N from Curve St. to Branford Point, also Maple St. E. from Reynolds St. to Harbor St. Branford 9/15/88 88001583

# FLORIDA

Volusia County

South Beach Street Historic District

Roughly bounded by Volusia Ave., S. Beach St., South St., and US 1

Daytona Beach 9/15/88 88001597

#### INDIANA

Allen County

Wells Street Bridge

Wells St. at the St. Mary's River

Fort Wayne 9/15/88 88001575

# LOUISIANA

East Baton Rouge Parish

Louisiana State University, Baton Rouge

Highland Rd.

Baton Rouge 9/15/88 88001586

# Rapides Parish

McNutt Rural Historic District Belgard Bend Rd. and LA 121 McNutt 9/15/88 88001595

# MASSACHUSETTS

Barnstable County

Bray, Thomas, Farm

280 Weir Rd.

Yarmouth 9/15/88 88001455

Newcomb, John, House

Address Restricted

Wellfleet vicinity 9/15/88 88001457

# MISSISSIPPI

Alcorn County

Dilworth, Thomas F., House

Turn W off Hwy. 45, S of Biggersville at Doty's Grove and To ny's Service Station

Biggersville vicinity 9/15/88 88001463

```
NEW HAMPSHIRE
  Belknap County
    Gordon--Nash Library
      Main St.
      New Hampton 9/15/88 88001437
  Grafton County
    Minot--Sleeper Library
      14 Pleasant St.
      Bristol 9/15/88 88001434
NEW MEXICO
  Chaves County
    Flying H. Ranch
      Roswell New Mexico MRA
      Off US 70 between Hope and Elk Area
      Roswell vicinity 9/14/88 85003633
  Lincoln County
    Archeological Site LA 12151
      Prehistoric and Historic Agricultural Sites in the Lower Rio
       Bonito Valley TR
      Address Restricted
      Lincoln vicinity 9/13/88 88001507
    Archeological Site LA 61201
      Prehistoric and Historic Agricultural Sites in the Lower Rio
       Bonito Valley TR
      Address Restricted
      Lincoln vicinity 9/13/88 88001510
    Archeological Site LA 61204
      Prehistoric and Historic Agricultural Sites in the Lower Rio
       Bonito Valley TR
      Address Restricted
      Lincoln vicinity 9/13/88 88001512
    Archeological Site LA 61206
      Prehistoric and Historic Agricultural Sites in the Lower Rio
       Bonito Valley TR
      Address Restricted
      Lincoln vicinity 9/13/88 88001513
    Archeological Site LA 61208
      Prehistoric and Historic Agricultural Sites in the Lower Rio
       Bonito Valley TR
      Address Restricted
      Lincoln vicinity 9/13/88 88001514
    Archeological Site LA 61211
      Prehistoric and Historic Agricultural Sites in the Lower Rio
       Bonito Valley TR
      Address Restricted
      Lincoln vicinity 9/13/88 88001515
    Archeological Site LA 61210
      Prehistoric and Historic Agricultural Sites in the Lower Rio
       Bonito Valley TR
      Address Restricted
      Lincoln vicinity 9/13/88 88001516
```

# NEW YORK

Kings County

Sunset Park Historic District

Roughly bounded by Fourth Ave., Thirty-eighth St., Seventh Ave. and Sixty-fourth St.

Brooklyn 9/15/88 88001464

Orange County

District School No. 9

NY 17A

Goshen vicinity 9/15/88 88001451

Suffolk County

St. Andrew's Episcopal Church

Main St.

Yaphank 9/15/88 88001442

Ulster County

Common School No. 10

Northside of Upper Cherrytown Rd.

Accord vicinity 9/15/88 88001439

## NORTH CAROLINA

Nash County

Spring Hope Historic District

Roughly bounded by Franklin, Louisburg, Second and Community Sts.

Spring Hope 9/15/88 88001591

# PUERTO RICO

Mayaguez Municipality

Rivera, Nazario, Residencia

Post St. No. 105

Mayaquez 9/13/88 88000686

# WEST VIRGINIA

Marion County

Shaw House

425 Morgantown Ave.

Fairmont 9/14/88 88001461

Multiple Resource Areas are identified by MRA Multiple Property Submissions are identified by MPS Thematic Resources are identified by TR NHL designates a National Historic Landmark The following actions have been taken on the following properties:

KEY: Property Name, Multiple Name, Address/Boundary, City, Vicinity, Reference Number, NHL status, Requested Action, Decision Date

# MISSOURI

St. Louis County
Wydown--Forsyth District
Roughly bounded by Forsyth, Skinker Blvd., Fauquier and Wydo
wn Terrace Dr., and University Ln.
Clayton 88000628
ADDITIONAL DOCUMENTATION 9/15/88

The following property was also entered in the National Register but was excluded from a previous notice:

PUERTO RICO
Manati County
Plaza del Mercado de Manati
Quinones, Padial and Baldorioty Sts.
Manati 8/19/88 88001303



# United States Department of the Interior



# NATIONAL PARK SERVICE

P.O. BOX 37127 WASHINGTON, D.C. 20013-7127

IN REPLY REFER TO: SEP 3 0 1988

The Director of the National Park Service is pleased to inform you that the following properties have been entered in the National Register of Historic Places. For further information call 202/343-9552.

> WEEKLY LIST OF LISTED PROPERTIES 9/19/88 THROUGH

KEY: Property Name, Multiple Name, Address/Boundary, City, Vicinity, Certification Date, Reference Number, NHL status

CONNECTICUT

Hartford County Robbins, John, House 262 Old Main St. Rocky Hill 9/20/88 88001526

Litchfield County

Beaver Meadow Complex Prehistoric Archeological District Address Restricted Barkhamsted vicinity 9/21/88 88000858

New Haven County

Edgerton

840 Whitney Ave.

New Haven 9/19/88 88001469

Riverside Cemetery

Riverside St., from Sunnyside to Summit Sts.

Waterbury 9/20/88 88001525

# KENTUCKY

Caldwell County

Princeton Downtown Commercial District Roughly along Main St., E. and W. Court Sq. Sts. Princeton 9/19/88 88001017

# MISSISSIPPI

Lauderdale County

Merrehope Historic District

Meridian MRA

Roughly bounded by Thirty-third Ave., Thirtieth Ave., Fourte enth St., Twenty-fifth Ave. and Eighth St.

Meridian 9/19/88 88000973

# **NEW JERSEY**

Burlington County

Vincentown Historic District

Roughly bounded by Mill, Church, Pleasant, Main, & Race Sts.

, & Red Lion Rd.

Vincentown 9/21/88 87002107

# NEW YORK

Westchester County
Austin, Richard, House
196 Croton Ave.
Ossining 9/20/88 88001527

# NORTH CAROLINA

Alamance County

US Post Office

430 S. Spring St.

Burlington 9/23/88 88001594

#### OREGON

Coos County

Abernethy, Edwin and Ethel, House

Box 103, Sitkum Route

Myrtle Point vicinity 9/22/88 88001532

# Jackson County

Fort Lane Military Post Site

Address Restricted

Central Point vicinity 9/20/88 88001121

# Union County

Anthony, John, House

1606 Sixth St.

La Grande 9/22/88 88001530

# PENNSYLVANIA

Allegheny County

Campbell Building

Three Crafton Sq.

Crafton 9/19/88 88001157

# SOUTH CAROLINA

Orangeburg County

Gilmore House

S of intersection of State St. and Eutaw Rd.

Holly Hill 9/19/88 88001470

# TENNESSEE Benton County US Post Office 81 N. Forest St. Camden 9/23/88 88001577 Gibson County US Post Office 200 S. College St. Trenton 9/23/88 88001576 Lauderdale County US Post Office 17 E. Jackson Ave. Ripley 9/23/88 88001582 WASHINGTON Thurston County Rice, L. N., House Thurston County MRA 12247 Vail Rd., SE Yelm vicinity 9/23/88 88000700 Whitman County Canyon Grain Bin and Chutes Grain Production Properties in Eastern Washington MPS E of County Rd. 7030, 2 mi. NE of jct. County Rds. 7030 and 7010 Hay vicinity 9/22/88 88001539 Heilsberg, Gustave, Farm Grain Production Properties in Eastern Washington MPS Rt. 2 Colfax vicinity 9/22/88 88001534 McGregor Ranch Grain Production Properties in Eastern Washington MPS 6 mi. S of Hooper Hooper vicinity 9/22/88 88001535 Steinke, Max, Barn Grain Production Properties in Eastern Washington MPS Rt. 1, Box 130 St. John vicinity 9/22/88 88001536 Tekoa Grain Company Elevator & Flathouse Grain Production Properties in Eastern Washington MPS 4 mi. W of Tekoa Lone Pine vicinity 9/22/88 88001537

# WEST VIRGINIA Kanawha County Canty House WV 25 Institute 9/23/88 88001587

# WEST VIRGINIA

Wetzel County

New Martinsville Downtown Historic District Main, Washington Sts., and Monroe Alley New Martinsville 9/23/88 88000675

#### WISCONSIN

Ashland County

P-Flat Site (47AS47)

Address Restricted

Bayfield vicinity 9/19/88 88000144

# Waukesha County

Baer, Albert R., House

Menomonee Falls MRA

W166 N8990 Grand Ave.

Menomonee Falls 9/21/88 88001645

Barnes, Andrew, House

Menomonee Falls MRA

N89 W16840 Appleton Ave.

Menomonee Falls 9/21/88 88001652

Camp, Thomas, Farmhouse

Menomonee Falls MRA

W204 N8151 Lannon Rd.

Menomonee Falls 9/21/88 88001670

Davis, Cyrus--Davis Brothers Farmhouse

Menomonee Falls MRA

W204 N7818 Lannon Rd.

Menomonee Falls 9/21/88 88001672

Friederich Farmstead Historic District

Menomonee Falls MRA

N96 W15009 County Line Rd.

Menomonee Falls 9/21/88 88001631

Henze, LeRoy A., House

Menomonee Falls MRA

N89 W15781 Main St.

Menomonee Falls 9/21/88 88001638

Hoeltz, Herbert, House

Menomonee Falls MRA

N87 W15714 Kenwood Blvd.

Menomonee Falls 9/21/88 88001636

Hoos, Elizabeth, House

Menomonee Falls MRA

W164 N9010 Water St.

Menomonee Falls 9/21/88 88001640

Hoos--Rowell House

Menomonee Falls MRA

W164 N8953 Water St.

Menomonee Falls 9/21/88 88001644

Koehler, Frank, House and Office

Menomonee Falls MRA

N88 W16623 Appleton Ave.

Menomonee Falls 9/21/88 88001669

# WISCONSIN

Waukesha County

Lincoln High School

Menomonee Falls MRA

N88 W16913 Main St.

Menomonee Falls 9/21/88 88001662

Mace, Garwin A., House

Menomonee Falls MRA

W166 N8941 Grand Ave.

Menomonee Falls 9/21/88 88001650

Main Street Historic District

Menomonee Falls MRA

Main and Appleton Sts.

Menomonee Falls 9/21/88 88001629

Menomonee Falls City Hall

Menomonee Falls MRA

N88 W16631 Appleton Ave.

Menomonee Falls 9/21/88 88001667

Menomonee Golf Club

Menomonee Falls MRA

N73 W13430 Appleton Ave.

Menomonee Falls 9/21/88 88001663

Pratt, John A., House

Menomonee Falls MRA

N88 W15634 Park Blvd.

Menomonee Falls 9/21/88 88001634

Third Street Bridge

Menomonee Falls MRA

Roosevelt Dr.

Menomonee Falls 9/21/88 88001647

Village Park Bandstand

Menomonee Falls MRA

Village Park on Garfield Dr.

Menomonee Falls 9/21/88 88001653

Wick, Michael, Farmhouse and Barn

Menomonee Falls MRA

N72 W13449 Good Hope Rd.

Menomonee Falls 9/21/88 88001665

Zimmer, Johann, Farmhouse

Menomonee Falls MRA

W156 N9390 Pilgrim Rd.

Menomonee Falls 9/21/88 88001632

Multiple Resource Areas are identified by MRA Multiple Property Submissions are identified by MPS Thematic Resources are identified by TR NHL designates a National Historic Landmark

```
The following properties were also entered in the National Register but were
excluded from a previous notice:
DELAWARE
  Kent County
    Palmer Home
      115 American Ave.
               9/13/88
                         88001443
      Dover
DISTRICT OF COLUMBIA
    Chesapeake and Potomac Telephone Company Building
      730 12th St., NW
                   8/5/88
      Washington
                             88001112
NEW MEXICO
  Chaves County
   CA Bar Ranch
      Roswell New Mexico MRA
      US 82 3 mi. W of jct. with NM 24
     Mayhill vicinity
                          8/29/88
                                    85003634
    Diamond H Ranch
      Roswell New Mexico MRA
      US 380 14 mi. W of Roswell
                          8/29/88
      Roswell vicinity
                                    85003635
    Flying H Ranch
      Roswell New Mexico MRA
      Off US 70 between Hope and Elk Area
      Roswell vicinity
                          9/14/88
                                    85003633
    Garrett, Patrick Floyd, House
      Roswell New Mexico MRA
      Bosque Rd. 3 mi. N of Roswell
      Roswell vicinity
                         8/29/88
                                   85003637
    Millhiser--Baker Farm
      Roswell New Mexico MRA
      Rt. 1
      Roswell
                 8/29/88
                            85003638
    Milne--Bush Ranch
      Roswell New Mexico MRA
      Rt. 3
      Roswell
                 8/29/88
                            85003639
    Slaughter--Hill Ranch
```

Roswell New Mexico MRA 1601 E. Second St.

Roswell New Mexico MRA

8/29/88

8/29/88

85003640

85003641

Roswell

Rt. 3 Roswell

Urton Orchards

WEST VIRGINIA

Kanawha County

Gilmore, Elizabeth Harden, House

514 Broad St.

Charleston 9/17/88 88001462

Randolph County

Perly, Fred A., House

Address restricted

Jenningston vicinity 9/14/88 88001453

Covers have been accepted for the following MPSs:

IOWA

Stutsman County

Jamestown MPS 7/6/88

NORTH DAKOTA

Black Hawk County

Waterloo MPS 9/8/88

Additional information has been accepted for the cover of the following MRA:

NEW MEXICO

Chaves County

Roswell New Mexico MRA 9/14/88