

## Tucson Washes and Watersheds



53. Roger Wash54. Roller Coaster Wash

55. Rolling Hills Wash 56. Rose Hill Wash

57. Ruthrauff Wash

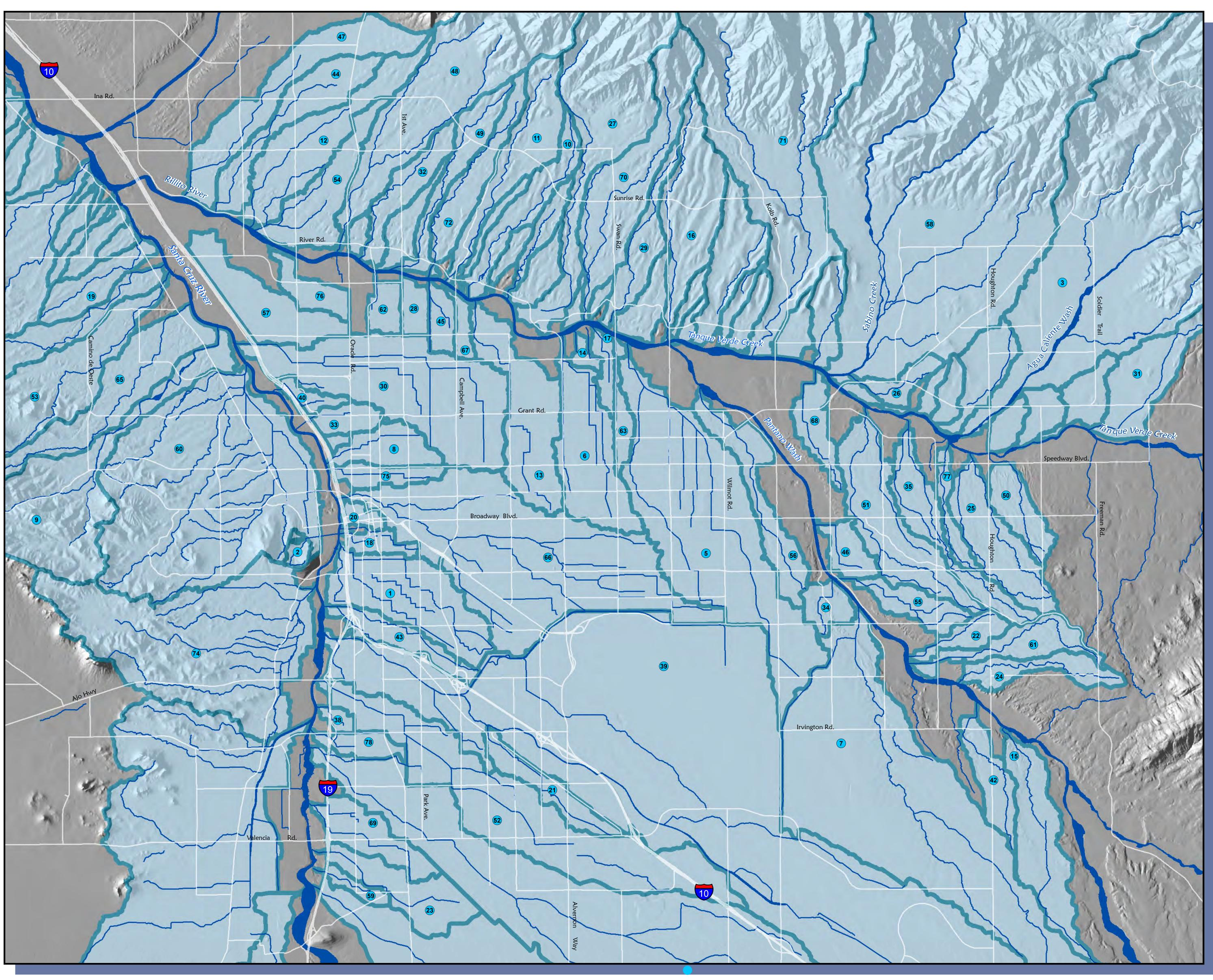
59. Santa Clara Wash

61. Spanish Trail Wash

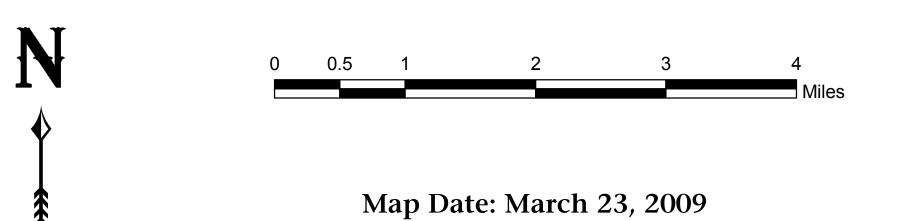
62. Stone Avenue Wash

60. Silvercroft Wash

58. Sabino Creek



TerraSystems Southwest and the Watershed Management Group, Inc. would like to thank Pima County Department of Transportation Geographic Information Services Division and the City of Tucson Department of Transportation for graciously providing the datasets displayed on this map. The Hydrologic Unit Code (HUC) data, aggregated to subregions, was provided by the USDA-NRCS National Cartography and Geospatial Center. All data is accepted as-is, with all known and unknown inaccuracies and/or errors, and without warranty of any kind.









## Named Tucson Basin Watersheds

27. Finger Rock Wash

28. First Avenue Wash

29. Fletcha Caida Wash

30. Flowing Wells Wash

31. Fortyniners Wash

48. Pima Wash

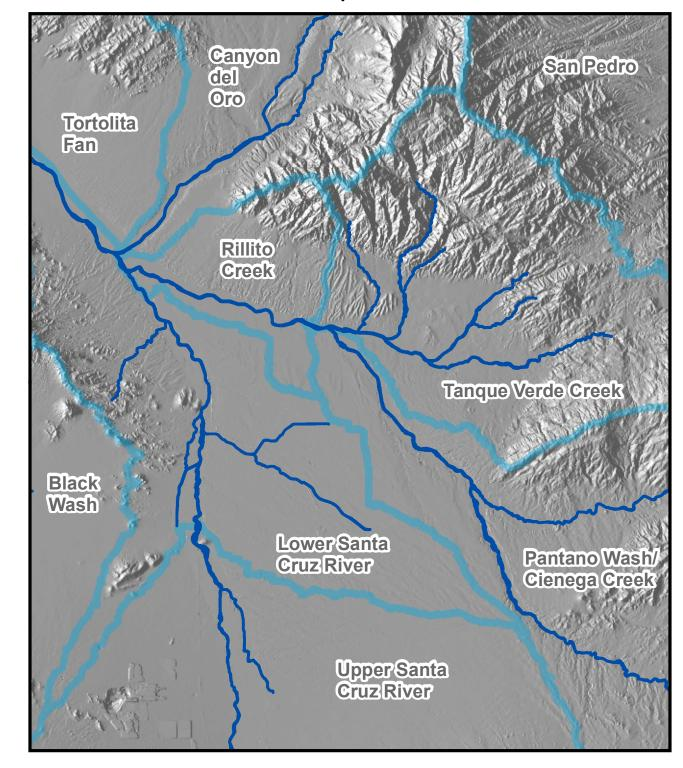
50. Reyes Wash

51. Robb Wash 52. Rodeo Wash

49. Race Track Wash

- 1. 18th Street Wash 2. A Mtn Detention
- 3. Agua Caliente 4. Airport Wash
- 5. Alamo Wash 6. Alvernon Wash 7. Atterbury Wash
- 8. Bronx Wash 9. Camino de Oeste Wash 10. Camino Real Wash
- 11. Campbell Wash 12. Casas Adobes Wash 13. Christmas Wash 14. Christopher City Wash
- 15. Civano Wash 16. Craycroft Wash 17. Creekside Wash
- 18. Cushing Street Wash 19. Del Cerro Wash 20. Downtown Watershed 46. Owen Park Wash 21. Earp Wash
- 22. Eastview Wash 23. El Vado Wash 24. Escalante Wash
- 25. Este Wash 26. Fahringer Wash
- 32. Friendly Village Wash 33. Grant Road Wash 34. Guillermo Wash 35. Hidden Hills Wash 36. Hughes Wash 37. Idle Hour Wash
- 63. Swan Road Wash 38. Irvington (Michigan) Wash 64. Sweetwater Wash 39. Julian Wash 65. Trails End Wash 40. Kreuger Wash
- 66. Tucson Arroyo 41. Los Reales Diversion Channel 67. Tucson General Wash 42. Mesqute Ranch Wash 68. Udall Park Wash 43. Mission View Wash 69. Valencia Wash
- 44. Nanini Wash 70. Valley View Wash 45. North Mountain Ave. Wash 71. Ventana Canyon Wash 72. Villa Entrada Wash 47. Pegler Wash
  - 73. WBSCR Diversion Channel 74. West Branch Santa Cruz River
  - 75. West University Wash 76. Wetmore Wash
  - 77. Wrightstown Wash 78. Wyoming Wash

## Pima County Watersheds



## Arizona Watersheds





TERRASYSTEMS SOUTHWEST, INC.
Geographic Information Systems Solutions

(520) 322- 0334 • www.terrasw.com



