

OF THE SANTA FE TRAIL

When traders moved west from Missouri on the Santa Fe Trail, they traveled out of the tall grass prairie and onto the buffalo grass-covered plains. In this area, there were buffalo herds, Plains Indians, and limited water sources. On William Becknell's first trip in 1821, he brought a pack train of horses. He followed the Arkansas River west into present-day Colorado and then crossed the Sangre de Cristo Mountains into New Mexico. This became known as the Mountain Route or the Bent's Fort Route.

In 1822, William Becknell took his second trip with farm wagons. Because of the heavy load of his wagons, he took a different route. Becknell crossed the Arkansas River and moved the **caravan** toward the Cimarron River. Between the two stretches of the rivers, it was difficult to find

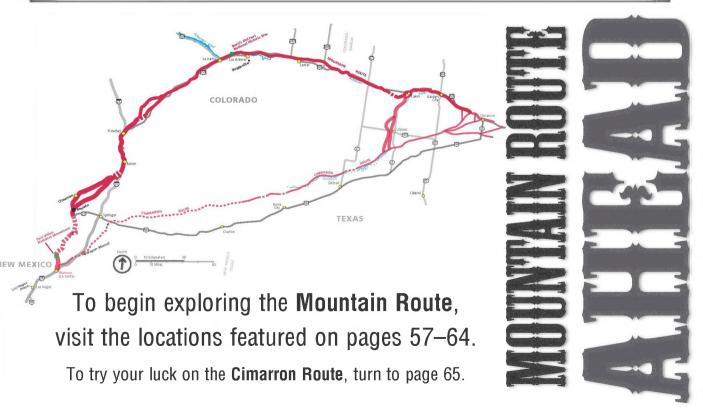
reliable water. Mexican traders called this area the **Jornada**, meaning "a day's journey." This part of the Santa Fe Trail became known as the Cimarron Route, and later the Cimarron Cutoff. Cimarron is a Spanish word for wild and unruly.

The Cimarron Crossing of the Arkansas River was the half-way point of the journey between Independence and Santa Fe. In the earlier years of the trail, the Arkansas River crossing was the **international boundary** between United States and Mexico. After the Mexican War in 1846-1848, you didn't enter another country when crossing the Arkansas River. The United States now owned the beginning and the end of the trail territory. The Mountain and Cimarron Routes joined together at **Fort Union** in New Mexico before they entered into the city of Santa Fe.





As many traders discovered, deciding whether to take the Mountain Route or the Cimarron Route could affect the rest of the journey to or from Santa Fe dramatically. You are now faced with a similar choice. Although your journey on either route won't take as long as it did during Trail days, you'll find that there are surprising discoveries to learn on both the Mountain and Cimarron Routes.









CIMARRON BIVER CROSSING

KANSAS (MOUNTAIN ROUTE)



US Hwy 50 to the town of Cimarron, Kansas. Turn south on KS Hwy 23, also called Main Street. Proceed through Cimarron to the south end of Main Street. Cimarron Crossing Park is on the right to the west.

THERE ARE SEVERAL PLACES WHERE the traders crossed the Arkansas River and headed southwest toward Santa Fe on the Cimarron Route. Three major areas to ford the river were used and known as the lower, middle, and upper crossings, although there were several other crossings. Although Cimarron Crossing's middle crossing area was used most frequently, it was actually just one of the many river crossings.

TRADE GOODS

Study the Kansas Historical Marker and then answer the questions below.


-11	In 1824, what	Trade Goods to Santa Fe	Exchanged Goods to Missouri
	trade goods were		
	taken in wagons to Santa Fe?		· -
	What was		
	brought back -		
	and sold in Missouri?		
	172000000		
	-		







ON THE MOUNTAIN ROUTE



WHEN TAKING THE MOUNTAIN ROUTE of the Santa Fe Trail in modern times, there are boundary lines for each state. For that reason, there is a state line marker between Kansas and Colorado. The Daughters of the American Revolution (DAR) identified the Santa Fe Trail locations using stone markers such as this one between Missouri and New Mexico.

WHICH IS WHICH?

Find the granite D.A.R. - Santa Fe Trail marker.

What state is
written on the
East side of the
marker?

What state is written on the West side of the marker?

Hint:	Highway	50 run	s east a	nd west,	not i	ıorth a	nd s	outh
And re	emember,	the sun	rises ir	the east	and	sets in	the	west.





West Side

East Side







COLORADO (MOUNTAIN ROUTE)



Located in downtown Lamar, just east of Main Street (US Hwy 50/287) on East Beech Street. The Colorado Visitor's Center is in the old depot building. 109 E. Beech Street

Lamar, CO 81052 (719) 336-3483

LAMAR, COLORADO IS SOUTH OF the Arkansas River and near the Santa Fe Trail. Lamar was founded in 1886, after trading on the Santa Fe Trail was diminished due to the railroad reaching Santa Fe in 1880. The town was organized by the Santa Fe Railroad as a rail head for shipping cattle. The National and the Goodnight cattle trails passed near here. Therefore, Lamar represents the end of the Santa Fe Trail era.

PIONEER MOTHER

Look at the statue called the "Madonna of the Trail." Notice the woman. She is wearing heavy shoes and a bonnet. She is carrying a rifle.

1	would she	Ioday, wnat kind of shoes
	need these b. Bonnet:	are you
_	things? c. Rifle:	wearing?
1	Would your shoes	
4	have been good shoes for traveling	
	the Santa Fe Trail? Why?	

Sand Creek Massacre Site: see Page 76















BENTS OLD FORT

COLORADO (MOUNTAIN ROUTE)



From **La Junta**, **Colorado**: from US Hwy 50; take CO 109 North one mile to CO 194, then east 6 miles. From **Las Animas**, **Colorado**: on U.S. Hwy 50 to CO 194, travel west 13 miles.

35110 CO Highway 194 East La Junta, CO 81050 (719) 383-5010

The Mountain Route was the rugged, northern route of the Santa Fe Trail. Brothers Charles and William Bent and Céran Saint Vrain built an **adobe** structure near the Arkansas River in 1833. This structure came to be known as Bent's Old Fort, and is sometimes described as Castle of the Plains. The **adobe** walls were fourteen feet high and the central courtyard was surrounded by lower and upper levels of rooms. Behind the fort, there was an **adobe** corral for animals. On top of the high walls, prickly pear cacti were planted to keep out invaders.

In the 1830's and 1840's, Bent's Old Fort was on the boundary line between the United States and Mexico. It was six hundred miles from the nearest town in Missouri.

William Bent managed the fort and traded with Indians, Mexicans, and trappers for furs, mules, buffalo robes, blankets, and horses. It was a place for people to stop and rest while traveling on different trails. In 1846, **Susan Magoffin**, wife of a Santa Fe Trail trader, recovered from an injury here. In her diary, she left detailed descriptions of Bent's Fort. Army Engineer, Lt. James Abert, a government map maker, drew detailed maps of the fort. Between these two fort visitors, Bent's Fort could be reconstructed with great accuracy. William Bent abandoned this fort in 1849 and built Bent's New Fort in 1853, forty miles downstream on the Arkansas River from his first fort. In 1976, the National Park Service reconstructed Bent's Old Fort on the original location. Now it is called Bent's Old Fort National Historic Site.

VISITING A NATIONAL HISTORIC SITE



Pick up a Bent's Old Fort Junior Ranger booklet. Ask one of the staff members to sign this page. Enjoy your visit to the fort and consider the completion of the Junior Ranger booklet as part of the requirement for the Junior Wagon Master Program.

SIGNATURE OF BENT'S OLD FORT STAFF MEMBER







BOCCSVILLE

COLORADO (MOUNTAIN ROUTE)




From U.S. Hwy 50, turn south onto Bent's Avenue/Main Street of Las Animas, Colorado. Then proceed 2 miles south on CO 101. Boggsville will be on the northeast side of the road. The Pioneer Historical Society of Bent County now owns the Boggsville site and the Thomas Boggs and John Prowers houses have been structurally restored through fundraisings.

BOGGSVILLE, LOCATED ON THE PURGATOIRE River, was first used as a campsite by the Plains Indians. With the fur trade vanishing, many former mountain men found work raising livestock. Through his wife's government land grant connections, Thomas Boggs started his ranch near the river on a branch of the Santa Fe Trail. It became known as Boggsville after he and his wife, Rumalda Luna

Bent Boggs, built their first home. John Wesley Prowers moved to the Boggs's ranch in 1867 along with frontiersman **Kit Carson** and his family. A year later, with Carson in poor health, his wife, Josefa, died from childbirth complications. Kit died several weeks later at nearby Fort Lyon. Thomas Boggs was the executor of Carson's will.

WHAT'S IN A NAME?

Pick up tour brochures from the front porch of the Boggs House.



















COLORADO (MOUNTAIN ROUTE)



Take I-25 and US Hwy 350; US Hwy 350 becomes Main Street. Proceed to 312 Main Street. The complex is on the south side of the street. Contact the museum for information or appointments for off-season tours. 312 East Main Street, P.O. Box 377

> Trinidad, Colorado 81082 (719)846-7217

Trinidad, Colorado was founded in 1862 by Felipe Baca. This village sits at the base of Fisher's Peak on the Santa Fe Trail. All wagons going through Raton Pass to Santa Fe came through the Trinidad area. The Trinidad History Museum overlooks the Santa Fe Trail and is a complex of four different attractions: the Baca House,

the Bloom Mansion, the Heritage Gardens, and the Santa Fe Trail Museum. The Baca House was originally built for John Hough who moved from Boggsville. Later, the house was purchased by Felipe Baca. The Santa Fe Trail Museum is an adobe structure and housed the servants who worked for the Baca family.

THE COAT THAT FIT KIT

Go to the Trinidad History Museum's Santa Fe Trail Museum. Find the coat bought by Kit Carson. Do you think a coat like this worn every day by bullwhackers or to a special occasion like a wedding? Why?

It would have been worn	



Stonewall, CO Cemetery: see Page 77













FORT UNION NATIONAL NONUMENT

NEW MEXICO (MOUNTAIN ROUTE)



Travel along I-25 and take Exit #366 at Watrous. Then turn west and proceed eight miles on NM 161.

P.O. Box 127, Watrous, New Mexico 87753 (505) 425-8025

During the forty years of its existence, Fort
Union hosted three different forts. The first fort was
established in 1851 and became the Military Department
Headquarters, replacing Fort Marcy in Santa Fe. The
fort was known as the "guardian of the Santa Fe Trail,"
protecting travelers from Indian raids. The first fort was
built near the foot of the long ridge (west of the current
Visitors' Center) and some ruins can still be seen. This
fort is open once a year for visitors. In 1861, the Star Fort
east of the first fort was built.

This second earthwork structure had an eight-pointed star design. This was built as a defense fort during the Civil War although no Confederate attacks ever took place at this site. In 1863, adjoining the Star Fort on the north, the third fort was built and became the largest military depot in the American Southwest. It functioned as a troop station for soldiers, and supply depot of goods and weapons for distribution to other Western forts. Fort Union closed in 1891 after the railroad reached Watrous in 1879.

VISITING A NATIONAL HISTORIC SITE



Pick up a Fort Union Junior Ranger booklet.

Ask one of the staff members to sign this page.

Enjoy your visit to the fort and the Junior

Ranger booklet as part of the requirement
for the Junior Wagon Master Program.

Signature of Fort Union Staff member

WAGON WASHER

 $C \cdot H \cdot A \cdot L \cdot L \cdot E \cdot N \cdot G \cdot E$

Find the words listed below:

T T \mathbf{O} D L A E T D E E R D L T E O 0 R 0 R R N L R A R T 0 0 L B D L D B E D R E N R D U Ι \mathbf{O} M 0 F T 0 R F D R U 0 B T U L U U B F U N MN D 0 R L T A L 0 S R R \mathbf{C} 0 A L R M E T 0 R T F S T T L E

route

soldier

trader fort

adobe

toll road

scout

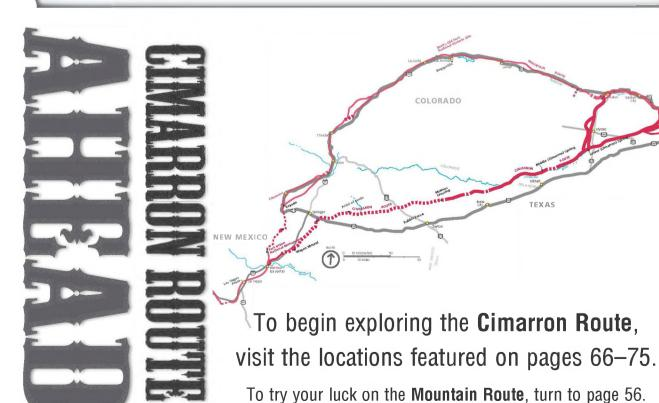
buffalo

monument





As many traders discovered, deciding whether to take the Mountain Route or the Cimarron Route could affect the rest of the journey to or from Santa Fe dramatically. You are now faced with a similar choice. Although your journey on either route won't take as long as it did during Trail days, you'll find that there are surprising discoveries to learn on both the Mountain and Cimarron Routes.













MORTON COUNTY HISTORICAL SOCIETY NUSEUM

ELKHART, KANSAS (CIMARRON ROUTE)



When traveling on US Hwy 56, the Morton County Historical Society Museum is approximately ½ mile from the beginning of Elkhart on the east side of the highway. Look for the red caboose and the windmill. The museum is open Tuesday through Fridays from 1:00 PM to 5:00 PM, as well as by appointment on Saturdays and Sundays. Closed Mondays.

Morton County Historical Society Museum East Highway US 56, PO Box 1248, Elkhart, KS 67950-1248 (620) 697-2833



There are more miles of the Santa Fe Trail in Morton County, Kansas, than in any other county along the entire length of the Santa Fe Trail

A 20-FOOT BY 40-FOOT MURAL by artist Charles Goslin depicts the nearby Middle Springs and Point of Rocks area.

Wagon Bed Spring (Lower Spring)
Kansas: see Page 78



MOUNTAIN ROUTE & CIMARRON ROUTE

ANIMALS ON THE TRAIL

Go to the Santa Fe Trail room.
Sit and look at the mural and
its surroundings.

List the different animals that you see. Do you think you could still see these animals out on the road today?

	Draw your
- 7	favorite animal
	below.

Mural Animals	SEEN BY TRAIL TRAVELER? YES OR NO	SEEN TODAY? YES OR NO
ANIMALS	1ES OR NO	1ES OR IVO
	_	
	_	
	_	
	_	









SPOINT OF ROCKS

KANSAS (CIMARRON ROUTE)



To **Middle Spring**: From US Hwy 56 in Elkhart, Kansas, proceed to the traffic light and turn right on Morton Street, the main street of town. Go through the town and at the "T" intersection, turn right on Baca Street and join KS Hwy 27 heading north. You can miss going through town by taking KS Hwy 27 off US 56 and go north. At approximately eight miles north, cross the Cimarron River and see many limestone markers on both sides of the road showing you exactly where the Santa Fe Trail runs. One half mile past the bridge, turn left on a dirt road. This is USDA Forest Service land and is part of the Cimarron National Grassland. Proceed about two miles. A small road intercepts from the right or north. Turn right and go approximately ¼ mile. Middle Spring is on the right.

To **Point of Rocks**: Go back to the intersection and turn right (west). There are more limestone markers here showing the trail. Go 1½ miles to the top of the hill. Take the left fork into the Point of Rocks turn around.

BEWARE OF RATTLESNAKES & WATCH WHERE YOU WALK

MIDDLE SPRING WAS A VITAL water stop on the Cimarron Route, also called the Dry Route. This area, fed by natural springs, had water all year long. There were three springs: the lower, middle and upper springs. The lower spring was also known as Wagon Bed Spring. The upper spring was known as Flag Spring. Middle Spring had no other name. Because the Cimarron River usually had no water at this point (it runs underground in this area), the springs were essential to survival on this route of the Santa Fe Trail.

Point of Rocks is a landmark. There are several places on the Santa Fe Trail called the Point of Rocks. From the top of the Point of Rocks, there is a good view of the Cimarron River valley and the many ruts passing between the base of the bluff and the river. Notice the series of little hills called the Cimarron Breaks. There is a steep hiking trail leading down the face of the bluff. At the bottom is a DAR marker, which was rededicated in 1997. When travelers on the trail saw the Point of Rocks, they knew they were close to finding water at Middle Spring.

Autograph Rock, Boise City, OK: see Page 79



AS THE RIVER RUNS

Go to Point of Rocks. Stand on the point and look out.

Find the river. How do you know where the river is?

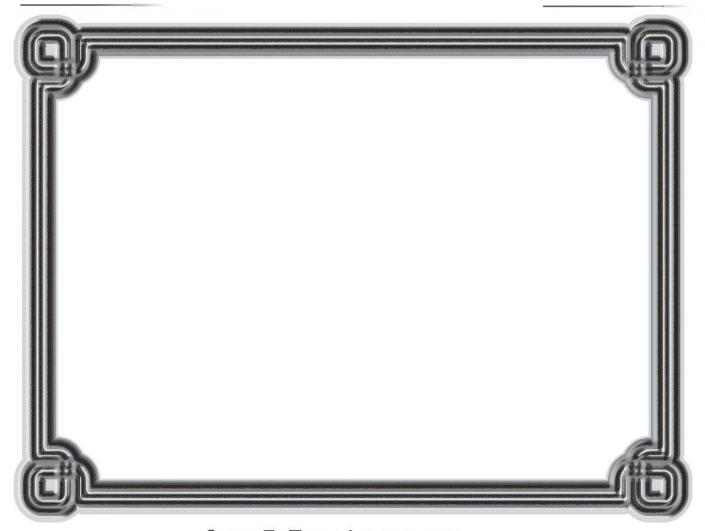
I know the river is there because:

Is there water in the Cimarron River?

Yes, I saw water in the Cimarron River bed.

No, I didn't see water in the Cimarron River bed.

Try drawing the Cimarron River in the space below.



Santa Fe Trail Association
Cimarron Cutoff Chapter









CROSSING

NEW MEXICO (CIMARRON ROUTE)



From Boise City, Oklahoma: Leave Boise City on US 412/56/64 toward Clayton, New Mexico. Continue for approximately 40 miles. Turn right on NM 406/NM 18. Continue to follow NM 406 for 18½ miles.

Traveling from Clayton, New Mexico: Go east out of the town of Clayton on Main Street/US 412/56/64 for a little over three miles. Turn left on NM 406/NM 18. Continue to follow NM 406 for 18½ miles.

Turn right into the pasture. THIS IS PRIVATE PROPERTY. PLEASE CLOSE THE GATE BEHIND YOU, as there could be livestock in the pasture. Follow the ranch road for a little over ½ mile, passing the stock tank and windmill. Park your car near the tall square monument. Walk down the dirt ramp to the crossing.

BEWARE OF RATTLESNAKES & WATCH WHERE YOU WALK

MCNEES CROSSING IS A ROCK bed crossing on the North Canadian River. Other crossing places had only dirt bottoms and wagons would get stuck, so most travelers preferred to cross here. If you stand on the rock bed edge of the river and look up the hill and to the east, you can see ruts coming into the crossing from two sides of the hill. Look at the riverbed—some say the marks in the rocks are from the heavy wagons that crossed here. The dirt ramp leading down to the crossing has been cut by all of the wagon traffic - this cut is 25 feet wide and eight feet deep.

In the fall of 1828, two scouts for a wagon train heading from Santa Fe to Missouri went ahead of the train to see if there was water and grass for all of the animals on the wagon train. These scouts were Robert McNees and Daniel Monroe. There was water and grass, so the two men sat down on the bank of the river to rest and wait for the wagon train to arrive.

They fell asleep. An Indian hunting party came across the men. McNees was killed and Monroe was severely wounded. The wagon train found the two men and buried McNees somewhere in this area. Monroe was put aboard a wagon and cared for as the train continued northward. He did not survive his wounds and died when the train was near the Cimarron River. The deaths of these men caused the traders to ask the army for more protection.

WATCHING FOR THE WAGON TRAIN

Walk down to the North Canadian River crossing. With your parents help, look across and up the hill to the right. You can see the ruts coming down to the crossing. Imagine you are a scout watching the train arrive.













I see:				
I smell:				
I would	would not	take a nap here because		









RABBIT EARS NOUNTAINS

NEW MEXICO (CIMARRON ROUTE)



Rabbit Ears is six miles northwest of Clayton, New Mexico, on private property in Union County. The mountains are readily seen while traveling on Highway 56 and also on NM 370 to Clayton State Lake.





THE RABBIT EARS LANDMARK IS a **butte** and a mountain peak that were quite visible when merchants crossed into New Mexican Territory from Oklahoma. From different locations on the Trail, travelers thought the landmark vaguely resembled a pair of rabbit ears.

The Santa Fe Trail passed about seven miles north of this important landmark. According to one story, Rabbit Ears was named for an Indian chief who was killed in the area by Spanish Cavalry.

From here, travelers had approximately two hundred miles to travel before reaching Santa Fe.

Rabbit Ears is a prominent landmark on the Santa Fe Trail, so it is mentioned in this booklet. Because it is on private property, there are no activities for this site. Do you think it looks like rabbit's ears?

Point of Rocks, between Clayton and Springer, New Mexico: see Page 80



C H A L L E N G E How many new words can you make using the letters from the words below: RABBIT EARS











WAGON MOUND

NEW MEXICO (CIMARRON ROUTE)



Travel on I-25 and then take exit number 387 for Wagon Mound. Drive through the town of Wagon Mound on NM 120 for a distance of approximately seven-tenths of a mile. Finally, turn right into the cemeteries.

WAGON MOUND IS A VOLCANIC rock landmark and from a distance it reminded travelers on the Santa Fe Trail of a large wagon pulled by draft animals. A spring at the base of the mountain made it an excellent rest stop and camp site.


Near here, in 1849, a Jicarilla Apache princess and daughter of Chief Lobo Blanco was killed while in the custody of the U.S. Army.

At the same place in May of 1850, ten teamsters accompanying a mail wagon were attacked and killed by Chief Lobo Blanco and his warriors in retaliation for the death of his daughter.

Days later, a military patrol came upon the scattered remains and government mail. This was the first attack on a mail wagon on the Santa Fe Trail.

TALES OF TWO CEMETERIES

The village of Wagon Mound in Mora County was first settled in the 1860's. East of the village are two cemeteries. The cemetery on the left is called the Protestant Hillside Cemetery. The cemetery on the right is called the Catholic Santa Clara Cemetery. In the Catholic cemetery, there is a white tombstone of the Santa Fe Trail freighter Charles Fraker who was active in the Trail trade during the later years. The two cemeteries reflect two cultures involved in trade on the Santa Fe Trail.



With some pieces of paper and the side of the crayon, make four stone rubbings, two from each cemetery. Use gravestones of people who would have lived during the Santa Fe Trail from 1821 to 1880. Label your stone rubbings with the name of the cemetery, you name, and today's date. Place them in the pocket of your folder.











LAS VEGAS

NEW MEXICO (CIMARRON ROUTE)



To reach Las Vegas, New Mexico, drive on I-25. Take exit number 345. Keep right at the fork to go on NM 65/W/E University Ave. Go ½ mile and turn right onto 7th Street/NM-518/NM-65. Turn left onto National Ave/NM-65; go ½ mile. Turn right onto N. Gonzales Street/Plaza Street. The plaza is on the left.

THE TRANSLATION OF LAS VEGAS from the Spanish is "the meadows." In this area, William Becknell and his men came through a gap from the Sangre de Cristo Mountains and were met by a Mexican military patrol and their commander in 1821. Becknell's group was escorted to Santa Fe to sell their goods. Mexico had won its independence from Spain and Santa Fe was now open to trade with the Americans.

Las Vegas was established in 1835 after a group of settlers received a land grant from the Mexican government. The Santa Fe Trail went through the old original settlement **plaza**, in the center of town, which was a key trading spot on the Santa Fe Trail. For eastern traders, Las Vegas was the town toward the end of the Trail. For western traders, it was first town after leaving Santa Fe.

During the 1846 Mexican-American War, General **Stephen Watts Kearny**, came down the mountain route and marched his army to the central plaza. On top of a flat roof, he announced that Las Vegas was now the property of the United States. His army came through the same gap as Becknell. It is now known as Kearny's Gap.

Between Las Vegas and Mora sits the mountain of Hermit's Peak. In the mid 1860s, Giovanni Maria Augustini from Italy lived on the summit in a cave. He traveled from Council Grove with a Santa Fe Trail caravan and lived as a hermit on this mountain. He claimed to be a holy man and carved trinkets and traded them for food. He left this area and moved to the Organ Mountains in southern New Mexico. Augustini was murdered in 1869.

BRIDGE TO HISTORY

Walk back to the bridge over the Gallinas River on National Avenue. Watch out for cars. There are three inscriptions on the bridge. What are the topics of these three inscriptions?

2

Circle the topics which are related to the Santa Fe Trail.

75

Kearny's Gap:

see Page 81



a.			

1			
υ.			

c.			

Explore More—Take a Santa Fe Trail

If you're near Lamar (page 59) visit:





Photo Filename/Date:

SAND CREEK MASSACRE NATIONAL HISTORIC SITE



The Sand Creek Massacre Site is a National Park Service site in Kiowa County, Colorado. To visit the site, follow Colorado State Hwy 96 east off Hwy 287 near Eads, or west off Hwy 385 at Sheridan Lake. Near Chivington, turn north onto County Road (CR) 54/Chief White Antelope Way or at Brandon, turn north onto CR 59. Follow these roads to their intersections with CR W. The park entrance is along CR W a mile east (right) of CR 54 or several miles west (left) of CR 59.

910 Wansped, Eads, Colorado 81036 (714) 729-3003

DURING THE 1850'S AND 1860'S, the population growth of the Colorado Territory increased due to the discovery of gold and silver in the Rocky Mountains. The Colorado Territory Governor, John Evans, wanted the Cheyenne and Arapaho hunting grounds available for white development. The Indians refused to sell their lands and move to the reservations for settlement. The angered Indians attacked wagon trains, stagecoach lines, and mining camps. The governor requested that Colonel John Chivington and his volunteer militiamen go out and talk to the Indians about giving up their lands. At Camp Weld, outside of Denver, the Indian representatives met with Evans and Chivington on September 28, 1864.

No treaties were signed and the Cheyenne and Arapaho, thinking they would have protection of Fort Lyon, traveled to Sand Creek to set-up their village. Chivington knew that the Indians had surrendered. On November 29, 1864, under Chivington's command, around seven hundred men from the Colorado Territory Militia attacked and destroyed an **encampment** of Cheyenne and Arapaho Indians at Sand Creek in southeastern Colorado Territory. Over one hundred Indians were killed: most of them were old men, woman, and children, including Cheyenne Chief Yellow Wolf as well as his brother. Chivington resigned from military service but he was never convicted for the Sand Creek killings.

If you're near Trinidad (page 62) visit:



Photo Filename/Date:

STONEWALL CEMETERY, COLORADO



Take CO 12 west of Trinidad approximately forty miles to the town of Stonewall. Just before the town on the north side of the road is the unmarked entrance gate. The dirt road leads to the cemetery which is one-half mile from the highway. Please close all gates after passing through in your vehicle.

Marion Sloan (Russell) was Born on January 26, 1845, in Peoria, Illinois. In 1852, Marion and her brother, Will, accompanied their mother, Eliza, on a trip to California going down the Santa Fe Trail. Due to a robbery in Albuquerque, Eliza did not take the children to California but instead ran a boarding house in both Albuquerque and Santa Fe. This was one of the five trips that Marion took on the Santa Fe Trail from childhood through her teenage years. In Santa Fe, Marion was one of the few Anglo-Americans to attend the Loretto Academy for girls. During her stay in New Mexico Territory, she met Kit Carson and French Bishop Jean-Baptiste Lamy.

Marion found her true love when she and her mother were living at Fort Union where Marion's mom cooked for unmarried officers. Marion married Richard Russell at the Fort Union Chapel in 1865 and spent her honeymoon at **Camp Nichols** in Oklahoma Territory. When Richard was mustered out of the army, they established a trading post along with partner Mr.

De Hague at Tecolote on the Santa Fe Trail south of Las Vegas. After DeHague ran away with the store's money, the Russell family sold the trading post and moved to southern Colorado just west of Trinidad. Here they established a cattle ranch and called it Stonewall. During the Maxwell land grant disputes, Marion Sloan (Russell)'s husband was shot while carrying a white flag of truce as he walked toward the hotel to have a meeting with the land grant committee. He died five days later and was buried in the Stonewall Cemetery. Marion continued to raise her children and live on the ranch. In her later years, she went over the Santa Fe Trail again but this time in an automobile. Marion dictated her memoirs to her daughter-in-law, Winnie Russell, and this book is called The Land of Enchantment which gives the modern reader vivid descriptions of the Santa Fe Trail era. In 1936, Marion died of injuries from a car accident at the age of ninety-one and is buried alongside her husband in the Stonewall Cemetery.

Explore More—Take a Santa Fe Trail

If you're near the Morton County Museum (page 66) visit:













Photo Filename/Date:

WAGON BED SPRING NEAR ULYSSES, KANSAS




From Ulysses take US 25 south for approximately 7½ miles. As the road veers left, stay on the right fork. Go three miles and turn right on a narrow dirt road into a pasture. Proceed about one mile to the parking area, marker, and fenced in spring.

On May 27, 1831, NEAR THIS AREA, Jedediah Smith, a mountain man and scout, was killed as he was looking for water for a wagon train. He was attacked by Comanches as he was digging for water in the sand of the Cimarron River's bed.

There were three springs on the Cimarron Route: the lower, middle and upper springs. The lower spring was also known as Wagon Bed Spring. The upper spring was known as Flag Spring. Middle Spring had no other name. Because the Cimarron River often had no water, the springs were essential to survival on this route of the Santa Fe Trail. In 1847, someone decided to sink a wagon bed into the spring. This made a holding tank of sorts for the water, making it easier to obtain water.

Born on January 6, 1799 in Bainbridge New York, Smith left home at 22 years of age to trap beaver in the upper Missouri. A year later, he trapped all the way to Oregon-California territory. Smith had many scars from his mountain man days, including a large scar from his eyebrow to his ear from a run-in with a grizzly bear. He was a devout Christian and kept his Bible and his rifle with him at all times.





If you're near Middle Spring & Point of Rocks, KS (page 68) visit:













Photo Filename/Date:

AUTOGRAPH ROCK NEAR BOISE CITY, OKLAHOMA

From Boise City, Oklahoma, take 325 West four miles to 23 Rd. Turn right on 23 Rd. Proceed four miles. Pavement ends. Turn Left on EW 15 Rd. At the "T" turn right on NS 21 Road. Proceed to Sharp's Ranch. YOU ARE REQUIRED TO SET UP AN APPOINTMENT BEFORE SEEING THIS SITE, WHICH IS ON PRIVATE PROPERTY.

To set up an appointment please call one of two of the following organizations:

Cimarron Heritage Center 1300 N Cimarron Street Boise City, OK 73933 (580) 544-3479 Cimarron County Chamber of Commerce 6 North East Square Boise City, OK 73933 (580) 544-3344

COLD SPRINGS CREEK, A TRIBUTARY of the Cimarron River, was a well-known campsite located in what became known as the Panhandle of Oklahoma. People camped here because of the nearness of water and protection from attack by the high cliffs. Numerous people carved their names on the sandstone wall of the cliffs. The signatures came from soldiers, teamsters, gold seekers, and others

traveling on the Santa Fe Trail. Because of all the names carved in the rock, Cold Springs Creek became known as Autograph Rock. The name written most often was F. B. Delgado. He owned a mule and ox train that freighted up and down on the trail. Autograph Rock is part of the Santa Fe National Historic Trail and is located on a ranch owned by Dan and Carol Sharp.

Explore More—Take a Santa Fe Trail

If you're passing Rabbit Ears (page 72) keep going to visit:













Photo Filename/Date:

POINT OF ROCKS BETWEEN CLAYTON & SPRINGER, NM



Located in Colfax County, approximately 25 miles northeast of Springer. To access the site, proceed approximately 20 miles east from Springer along US Hwy 56 (Santa Fe Trail) to County Road C-52 (Windmill Road), at mile marker 23. Turn north and travel for approximately seven miles on C 52. Between miles six and seven, there is a deep swale that crosses the road. Turn right (northeast) on C 54 and drive two miles, turn North one mile to the site. HCR 60, Box 27, Springer, New Mexico 87747

BEWARE OF RATTLESNAKES & WATCH WHERE YOU WALK

Points of Rocks, New Mexico, is a **mesa** above low and rolling hills with a spring at its base. Next to the mesa on the eastern side is a **landmark**, the ridge of Hogback Butte. Santa Fe Trail caravans and Indian buffalo hunting parties would camp near the rocks which provided an excellent view of the Rocky Mountains plus a year-round spring available to the campers. This was also near the site of the White Family Ambush in 1849 by Jicarilla Apache Indians. They killed six people including James White and William Callaway and captured Ann White

and her daughter. **Kit Carson** guided the military party to the Apache camp to rescue mother and daughter but Mrs. White was found dead. The child was never found. In present day, one can see the following: Jicarilla Apache Indian tipi-ring marks in the rocks, Santa Fe Trail ruts, the grave of Isaac Allen who died in 1848 and eleven unmarked graves. It is located on the ranch of Faye Gaines and the late Pete Gaines in Colfax County. Even though this site is on private land, access is unrestricted. An outdoor kiosk along with a picnic shelter is also on the site.

If you're near Las Vegas (page 75) visit:















Photo Filename/Date:

KEARNY'S GAP



From the southwest corner of the plaza proceed out Pacific Street to Hwy NM 85 (Grand Avenue). Turn right on NM 85, when approaching the Interstate 25 ramp, go left and follow the frontage road (do not take the I-25 on-ramp). After passing under the interstate highway, turn right; continue for two-tenths of a mile and turn right again, going back over the interstate (NM 283). Continue to follow the road toward the gap between the two mountains. Stop at the marker on the right side of the road. Go back the way you came in—there is no alternate route back to I-25.

William Becknell and fellow Missouri traders passed through this spot on November 13, 1821. It was here that they were met by Mexican militia under the command of Captain Pedro Gallego. Becknell officially learned that Mexico was no longer controlled by Spain. The militia escorted the traders into Santa Fe and thus started the international trade route between the United States and Mexico.

In 1846, during the Mexican-American War, General Stephen W. Kearny's famed Army of the West also passed through this area. They were on their way to declare Santa Fe as part of the United States.

