Rugged Men, Rigorous Rides

Pony Express riders changed horses at relay stations located about every 12-15 miles. At home stations, spaced about every 75-100 miles, a fresh rider and mount would continue with the mail in a mochila (leather pouch) to the next relay station. Riders carried the mochila across the trail system 24 hours a day, seven

days a week. You too can trot (hike or drive) across this portion of the Pony Express route. Along the way, you will pass five historic station sites across 53 miles. The Wild West surrounds you as you traverse a path that has come to symbolize America's work ethic, entrepreneurship, and individual heroism.

Local Heritage - Eureka!

If you ride your pony into the town of Eureka (19 miles south), you are bound to meet descendants of people who came to Eureka County in the 1860s. Some former Pony Express employees settled ranches in this area, taking advantage of the Homestead Act of 1862. The people of Eureka who own former station sites take pride in their connection to the Pony Express.

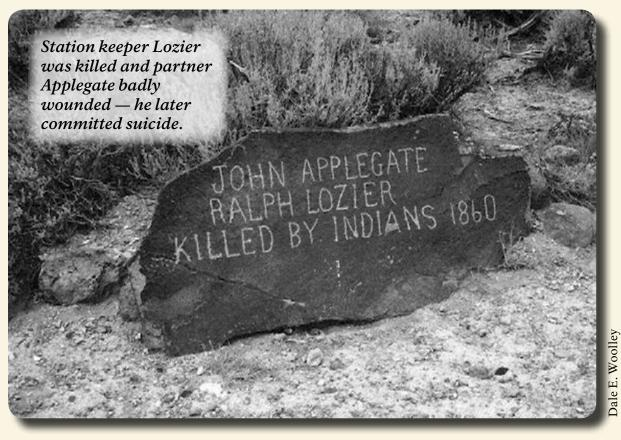
Dry Creek Station

Camp Station (Grubb's Well)

Robert's Creek Station


Sulphur Springs Station

Diamond Springs Station




Established in the spring of 1860, Dry Creek Station served as a home station. After the transcontinental telegraph halted the Pony Express, the Overland Mail Company stage line still stopped here from 1861 to 1869.

- 13 miles to Camp Station
- In 1960, a stone monument with brass plaque was erected near the ruins
- Stone foundations remain but on private property




Also known as Grubb's Well, Camp Station was built as a relay station in July 1861 and was also used as an Overland Mail Company stage stop. During the last few months of the Pony Express, it split the ride between Robert's Creek and Dry Creek Stations.

- 13¹/₄ miles to Robert's Creek Station
- A stone and concrete marker with a brass Pony Express emblem stands southwest of the site, eight miles north of Highway 50.




One of the original Pony Express stations built in the spring of 1860, Robert's Creek Station kept busy after November 1861 as a telegraph station and served the Overland Mail Company.

- 14½ miles to Sulphur Springs Station
- In the early 1900s there was still a bunkhouse with two fireplaces,
- one at each end
- All structures were gone by the late 1920s or early 1930s



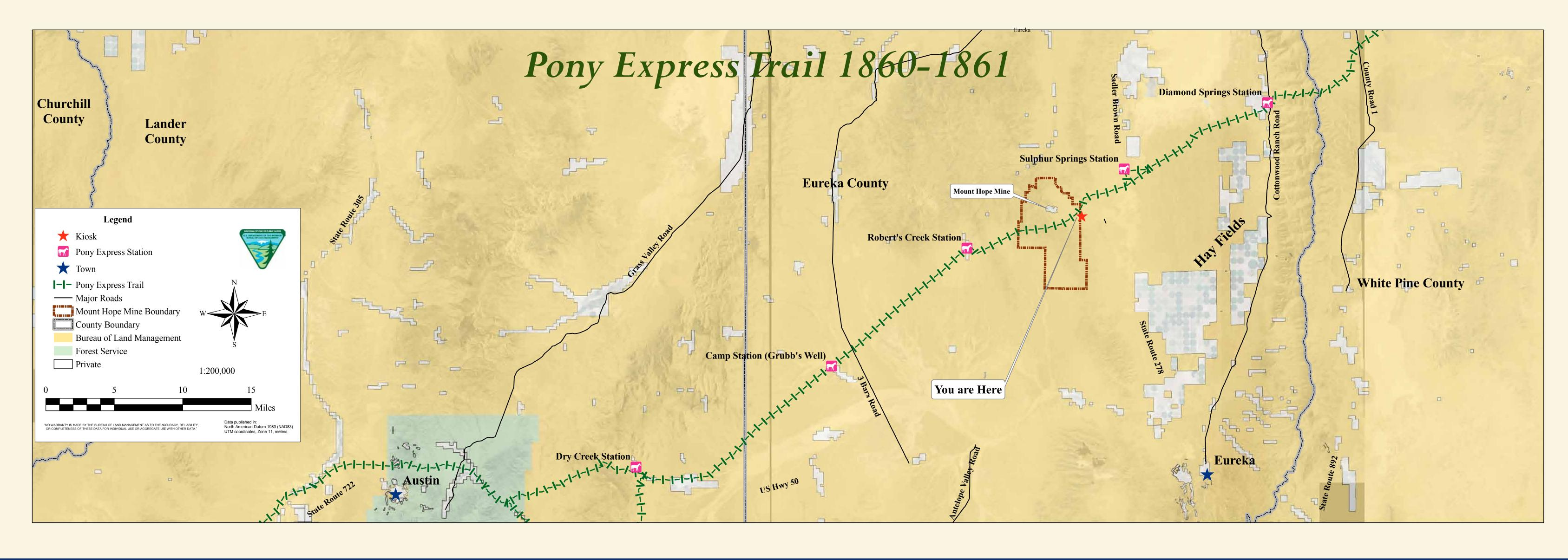
When Sulphur Springs Station was constructed around July of 1861, no one knew that the Pony Express would cease to exist in less than five months. The station eased the miles for riders between Diamond Springs and Robert's Creek Stations.

- 12½ miles to Diamond Springs Station
- Local Eureka resident Isadore Sara said
- the station was built out of cedar postIt burned in the early 1930s



"Warm, but sweet and beautifully clear water bubbling up from the earth" describes the water at Diamond Springs in 1860 — a perfect place to refresh pony and rider.

- 53¹/₄ miles back to Dry Creek Station
- Remnants of the telegraph station exist near the mouth of Telegraph Canyon
- A stone and concrete marker with bronze plaques stands 350 feet east of the station site



Things To Do

Trail Description:
The Basin and Range
topography of Nevada
offers up rolling terrain
through sagebrush country.
Ride through mountains
and open valleys, home
to coyotes, livestock, wild
horses, and burros. You
may see mule deer foraging
grass and sage grouse
feeding on forbs. Look for
wildflower color. No water.

Pine Nuts: You can collect up to 25 pounds of pine nuts for personal use only. A permit from Bureau of Land Management (BLM) is required for more. Finding the Trail:
Carsonite sign posts mark the trail.

Trail Access: You can hike, ride your pony, or take a 4-wheel drive vehicle between the five stations. There is controlled access to the trail within the active mining area. The only exception is during the Pony Express re-ride that happens every year. See People to Contact for access.

Weather: Plan your trip around harsh Nevada winters and check the forecast for high winds.

Where You Can Camp:
A limited section of the
Pony Express Trail runs
through an active mining
area — camping is not
allowed. You may camp
on BLM lands for 14
consecutive days. See the
map above for BLM land
and mine boundary.

Your Safety: Abandoned mine shafts and adits (horizontal openings) exist in remote areas throughout the western United States. Stay out. Stay alive!



Sage grouse and coyote



People To Contact

Bureau of Land Management
Battle Mountain District
Battle Mountain, NV
775-635-4000
www.blm.gov/nv/st/en/fo/battle_mountain_field.html

National Park Service National Trails Intermountain Region www.nps.gov/poex

Mt. Hope Mine
Eureka Moly, LLC.
55 N. Main Street
Eureka, NV
775-237-1951
See access requirements at
www.EurekaMoly.com

Nevada Division of Minerals Information on abandoned mines 775-684-7040 www.minerals.state.nv.us