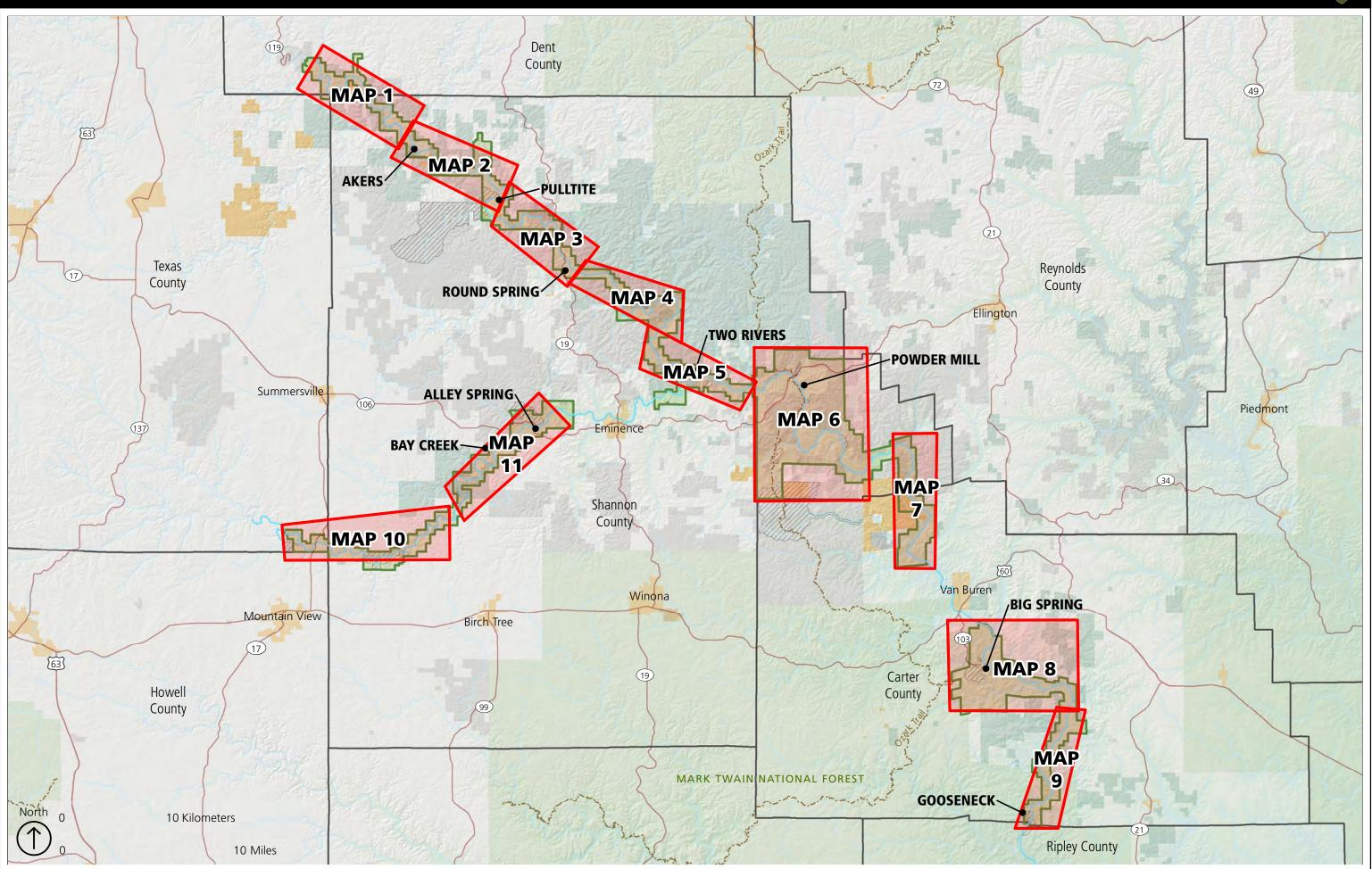
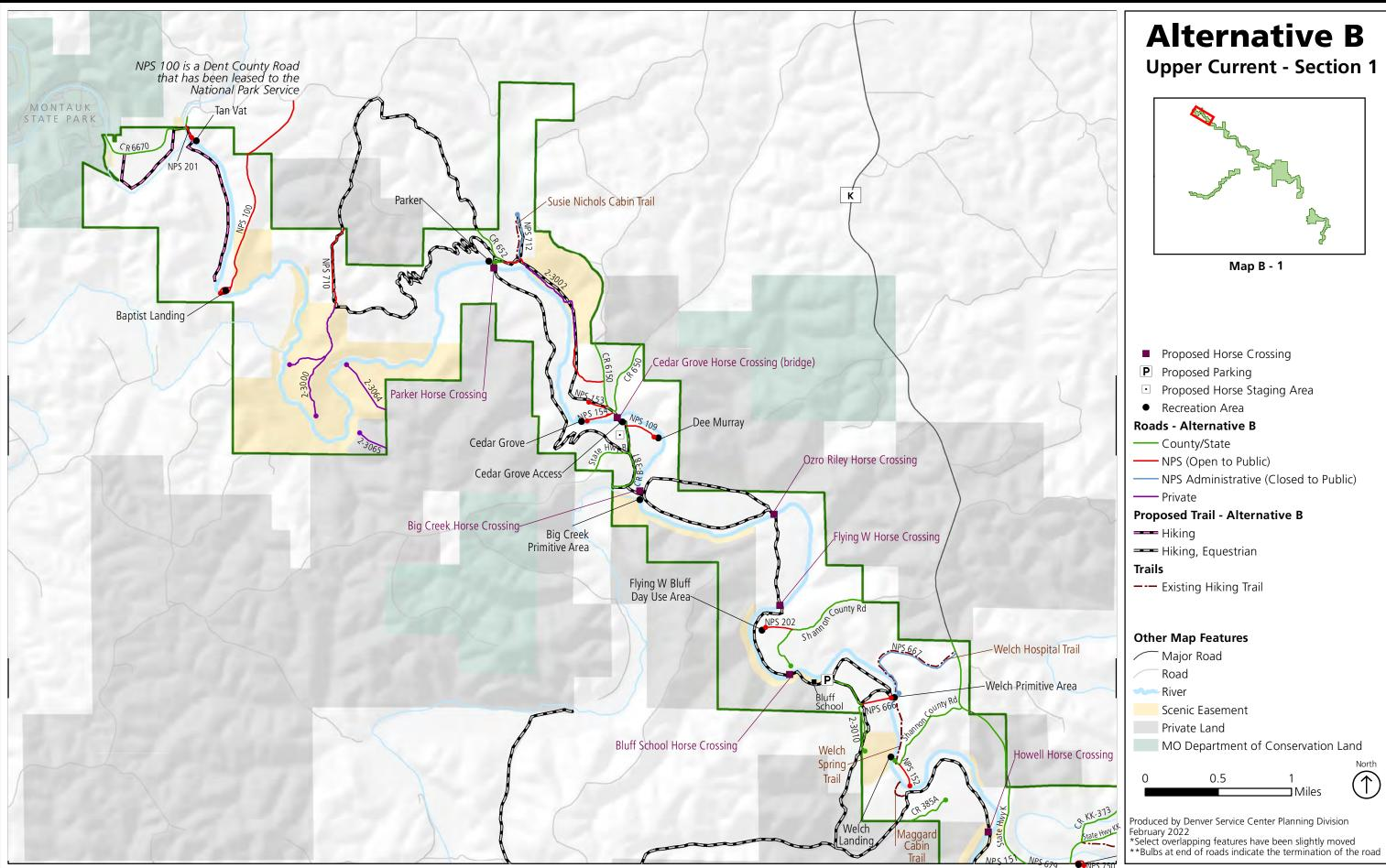
Roads and Trails Management Plan Section Overview



National Park Service U.S Department of the Interior

Preferred Alternative

Ozark National Scenic Riverways Missouri



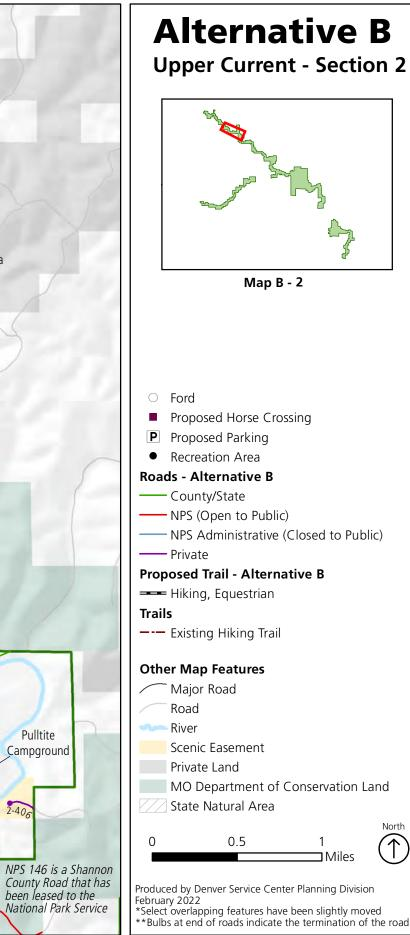


Roads and Trails Management Plan Preferred Alternative

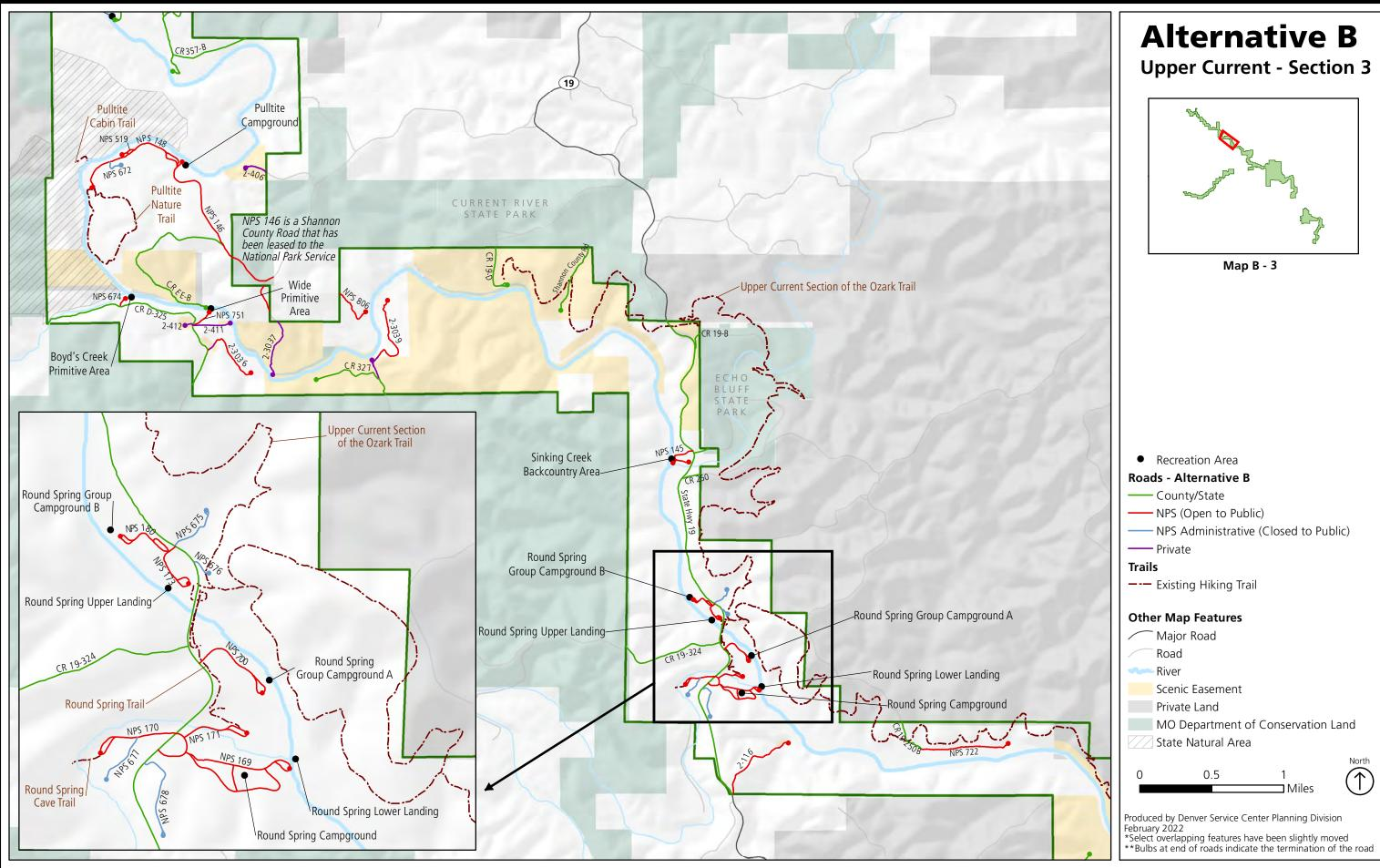
Ozark National Scenic Riverways Missouri

County Rd -Welch Hospital Trail IPS 66> Welch Primitive Area Bluff unty Rd. School Welch Howell Horse Crossing Spring 670 Trail San NPS 823 285A R KK-373 -Akers Ferry Trail - Devils Well Day Use Area State Hwy KK Welch Maggard Cabin Landing - Akers Ferry Ranger Station Trail NPS 15 VPS 679 NPS 750 NPS 150 Akers Ferry Group Site - Akers Ferry Lower Landing NPS 668 Devils Well Loop Trail~ NPS 669 Akers Ferry Upper Landing -Akers Ferry West Primitive Area NPS BOJ Akers Ferry Ford Cave CR ##.359 CR 361 Spring Trail NPS 111, ĸ Banks Ford-Lipps Tract Primitive Area 9-357 Banks Ford Primitive Area CR357-B Pulltite Cabin Trail NPS 519 NPS 140 NPS 672 Pulltite Nature Trail





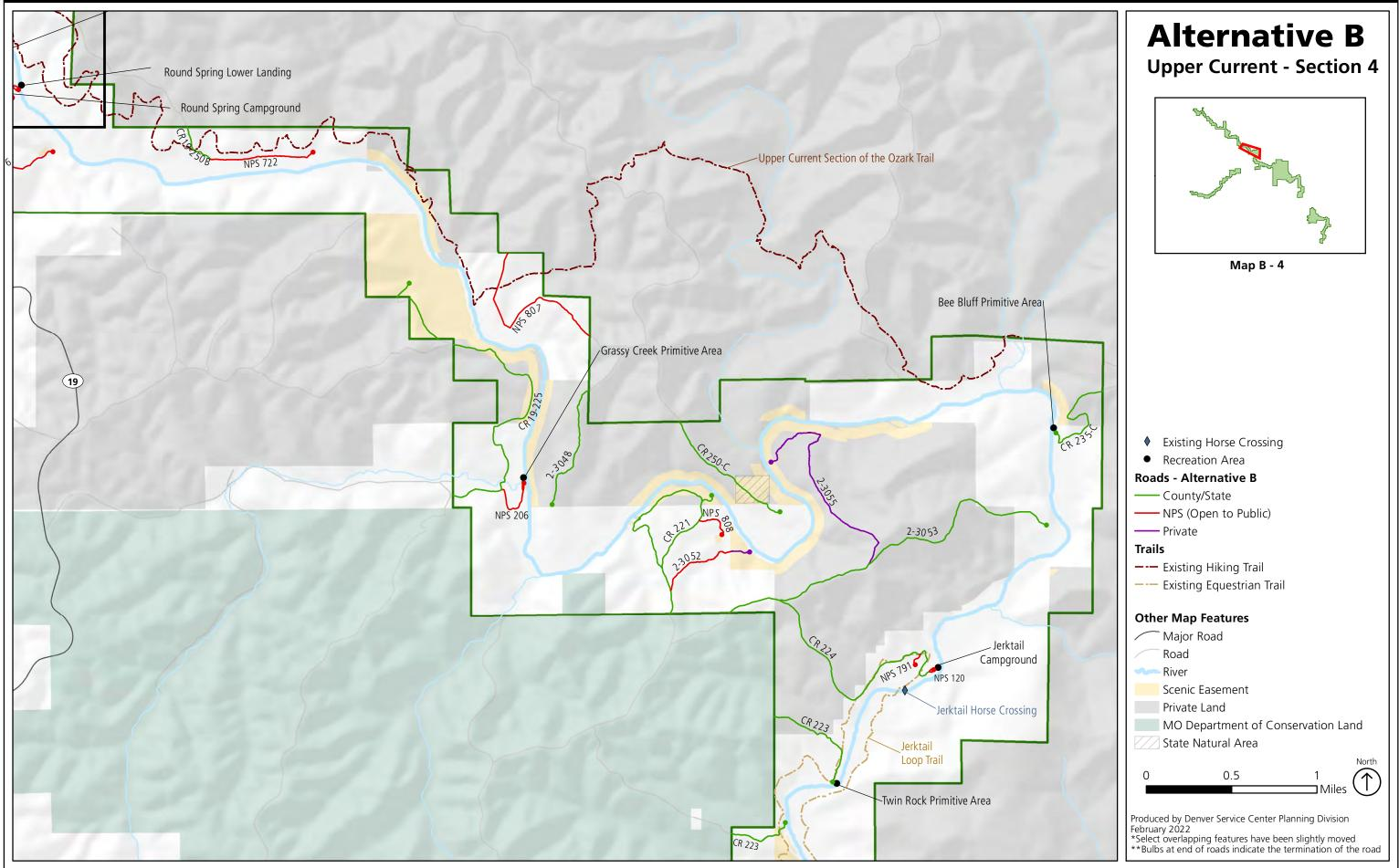
Preferred Alternative





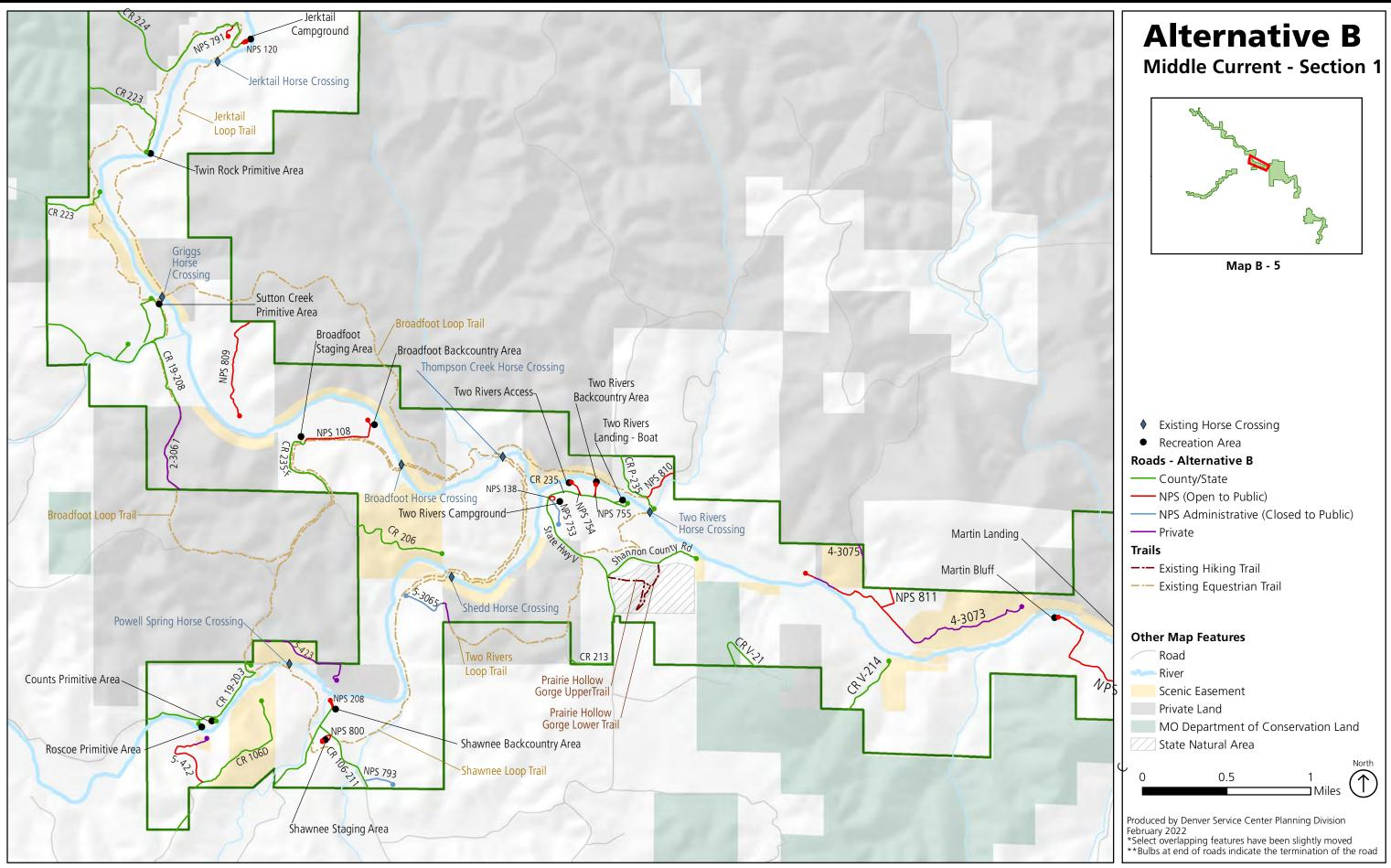
Preferred Alternative

Ozark National Scenic Riverways Missouri





Roads and Trails Management Plan Preferred Alternative

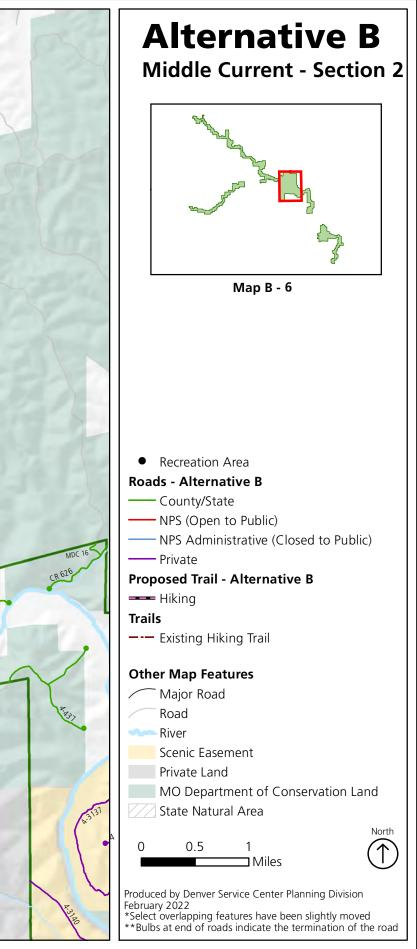




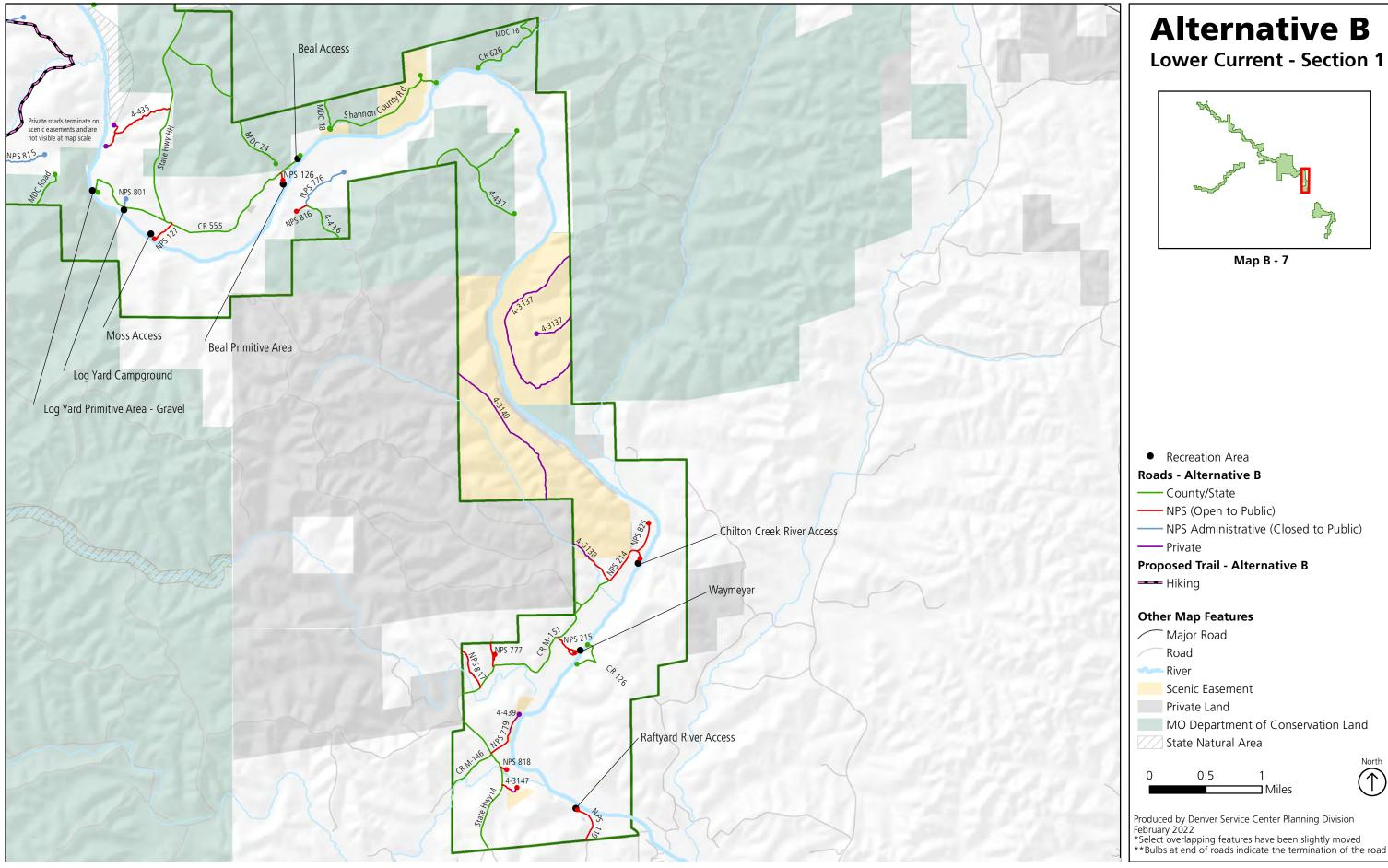
Roads and Trails Management Plan Preferred Alternative

(106) MDC 30 CR 106-B Powder Mill Landing, NOC29 State Hwy 106 Powder Mill Trailhead of the Ozark Trail CR 106-535 se Cross Martin Landing - Powder Mill Campground -NPS 211 NPS 758 NPS 509 Martin Bluff 185151 NPS 759 4-3073 Goose Bay MDC 26 Owls Bend Landing **Primitive Area** CR 106-215a CPKS, -Blue Spring Trail VPS 207 NDC Road -Blue Spring on Current Day Use Area MDC 27 NOC ROad Ozark Trail CR HH-55 106 VPS Button Rock School Trail -**Roberts Field** Beal Access Primitive Area NPS 7 3 VPS 7 Klepzig Mill Day Use Area 4-435 Shann vate roads terminate or scenic easements and are not visible at map scale CRSS NPS 815 NPS 126 16 NPS 801 A. Ŕ NPS 816 R-4-9 CR 555 Rocky Creek Trail NPS 814 NPS 814 Rocky Falls Day Use Area --Ozark Trail Moss Access **Beal Primitive Area** NPS 136 ¹Log Yard Campground Rocky Falls Picnic Trail Log Yard Primitive Area - Gravel Rocky Falls Spur Trail-



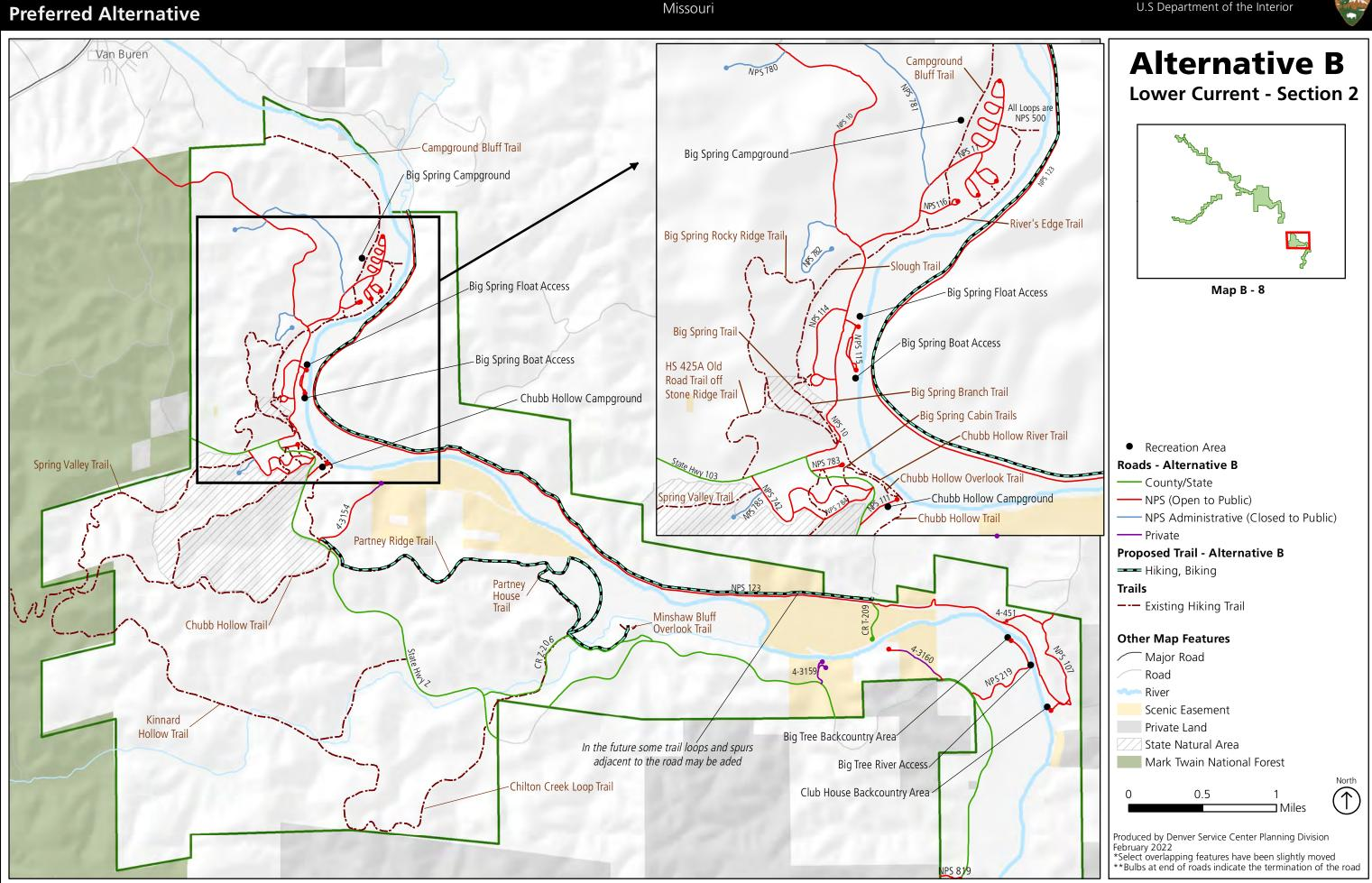


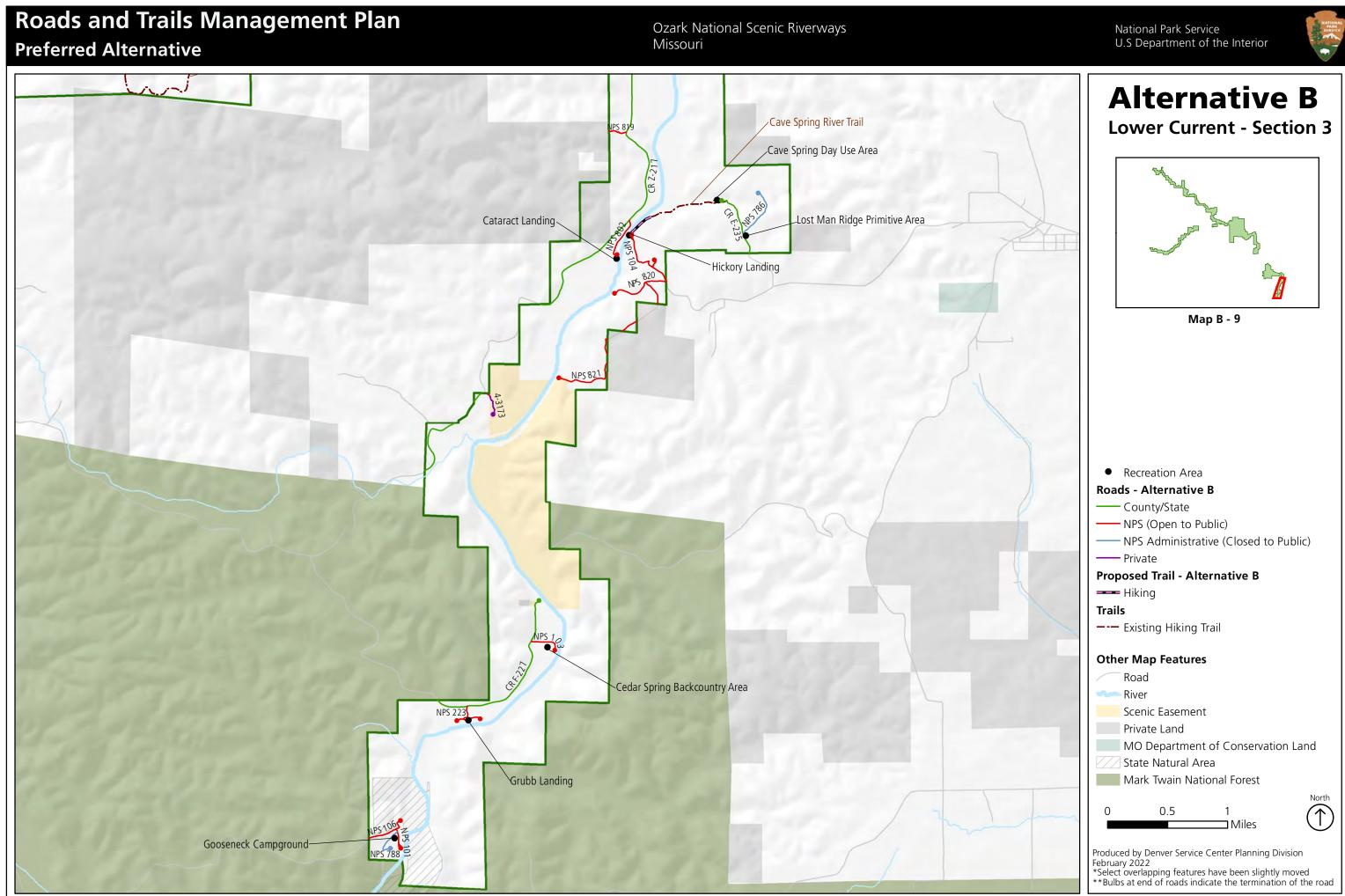
Preferred Alternative





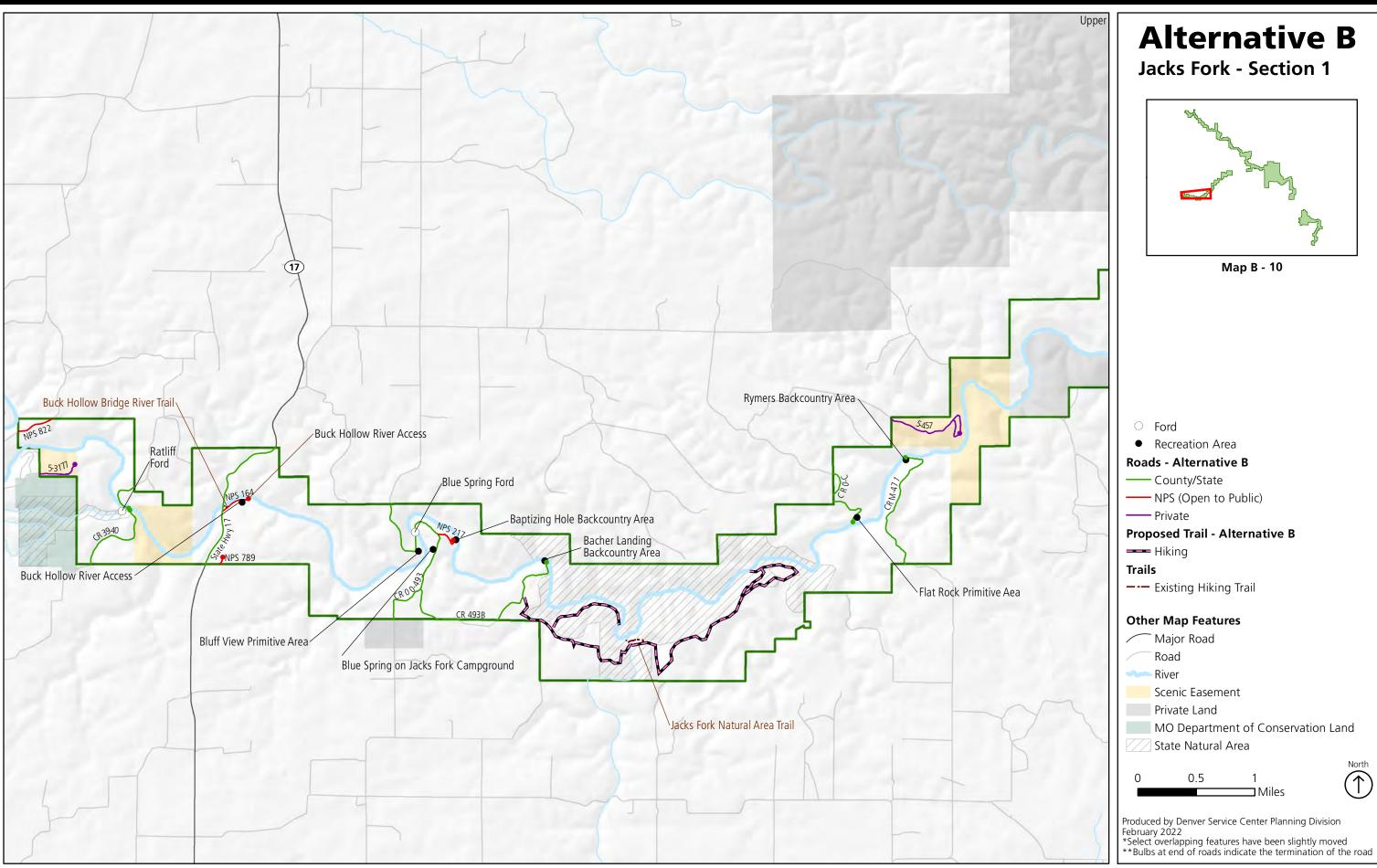
Ozark National Scenic Riverways Missouri





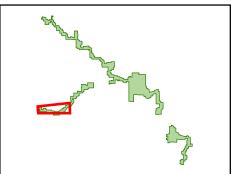


Preferred Alternative



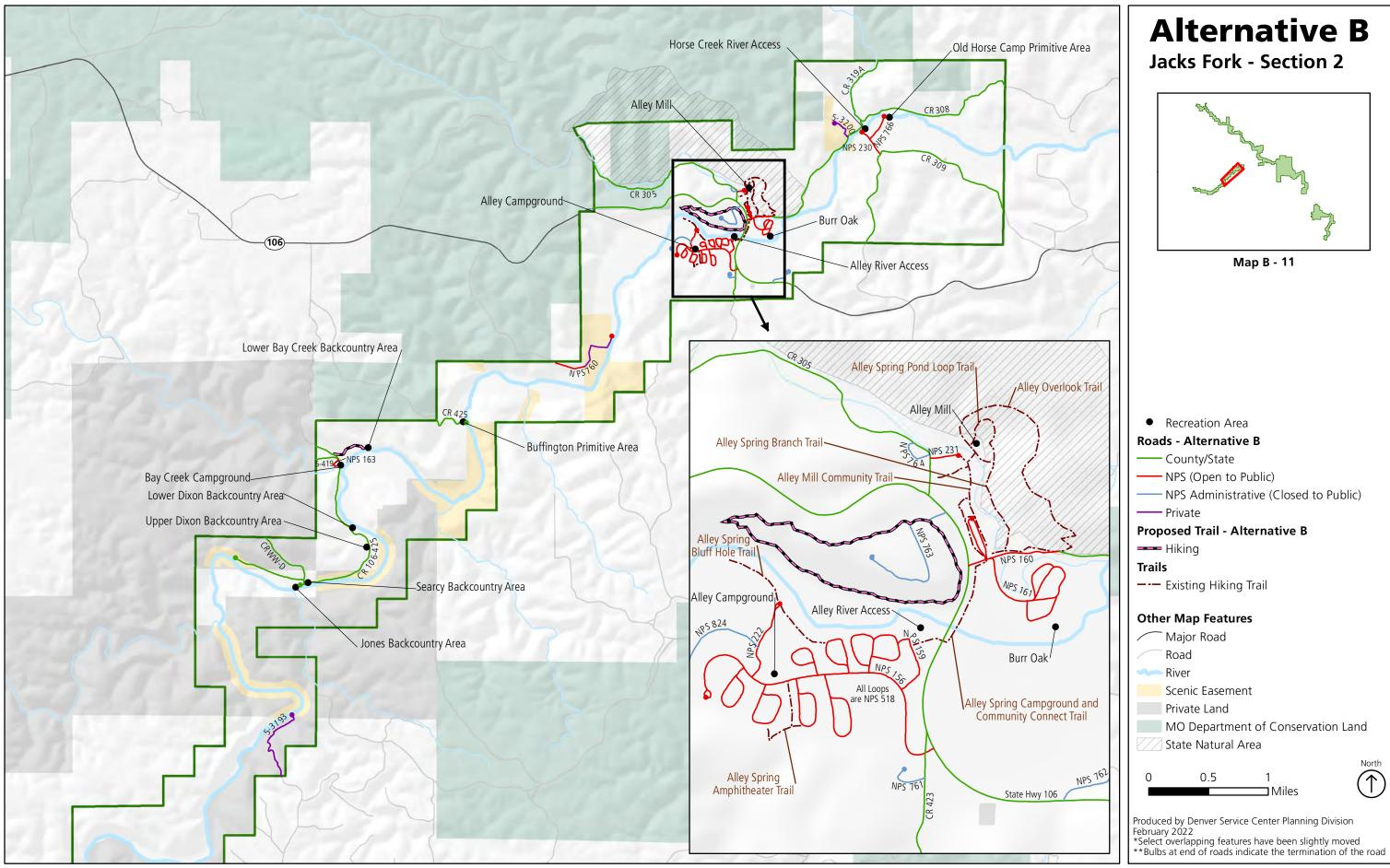
National Park Service U.S Department of the Interior





Preferred Alternative

Ozark National Scenic Riverways Missouri



National Park Service U.S Department of the Interior

