De Soto National Memorial





Junior Ranger Activity Book



EXPLORE . LEARN . PROTECT

To receive your Junior Ranger badge and certificate please:

Complete six activities of your choice + activity 11.

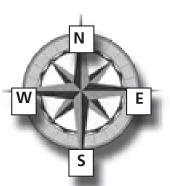
You will find the answers by talking to a Ranger, walking the trails, visiting the museum and viewing the park film.

An too jou co

An astrolabe (image left) was a tool De Soto used to navigate his journey. Today we navigate with compasses and GPS devices.

A Ranger will help you learn how to use your compass.

Through the book you will see the astrolabe image. Each time you see it on the page, stop and take a compass reading and write it down.



When you finish your book return to the Visitor Center to have it checked by a Ranger. They will award you your badge and certificate.





The "De Soto Challenge" symbol tells you when there is a more difficult area of the activity. The challenge sections are designed for older kids but anyone can try them!

The Landing

On May 30, 1539 a Spanish explorer, Hernando de Soto with his army of Conquistadors, landed on the shores of Tampa Bay. He came to the land known as La Florida seeking riches and glory. Hernando de Soto sailed here from Cuba in nine ships with 700 men, women and children, 220 horses, war dogs, and a herd of pigs.

He came ashore near a large Indian village. When his men arrived at the village they found it abandoned. The name of the village was Uzita, named after its cacique, or Chief. This was the first of many Indian villages De Soto would take over for his camps. De Soto stayed at Camp Uzita for several months while the army unloaded the ships. He made contact with several local tribes from here.

One of these tribes was named for its Chief, Mocozo. Mocozo had a Spaniard named Juan Ortiz living in the village. Ortiz had been left in La Florida by a previous expedition. Juan Ortiz was special because he had learned the local Indian language and was able to serve

as De Soto's interpreter. An interpreter is someone who can speak two languages. After the ships were unloaded De Soto and his army started heading North on a journey that would take him four years and a distance of over 4,000 miles.



Eye Spy

Look at the picture on the cover of this book. This is what it might have looked like when Hernando de Soto and his men came onshore in Tampa Bay. While looking at the picture can you pick out several important things?

- 1) The Indian Village named Uzita
- 2) Spanish flags used on the expedition
- 3) Horses coming off the boats
- 4) The first pig in North America
- 5) Shells used by the Florida Indians




 Ibs
 +
 Ibs
 Ibs
 +
 Ibs
 =
 Ibs

 Total Armor
 Your Weight
 Cuirass
 Escaupilla
 TOTAL



While on the expedition through La Florida, Hernando de Soto and his army carried many flags. Just like other European countries, the Spanish carried flags to represent their country, hometown, and family.

Flag of Spain








Be ready to explain your flag when you turn in your book!

Draw your own family flag!






Your Flag

There were very few women on the De Soto expedition. Women supplied the army with food, shoes, clothes, medicine. The women also helped the tradesmen on the journey.

Meet Ana, she was ten years old when she began this expedition. She helped the women and the tradesmen take care of the everyday activities in camp. Match the name of the trade with the tools they would have used







The Chronicles

The most important thing that came from De Soto's expedition was The Chronicles. Chronicles are journals used to keep track of events as they occurred. On De Soto's expedition there were several people who kept their own journals of the expedition. One person was appointed by the King of Spain to ensure his laws were being obeyed. Another kept his chronicles so his adventures would be

known. The picture above shows Rodrigo Rangel, who was Hernando de Soto's personal assistant. His job was to record De Soto's conquests of La Florida. Many years later the accounts written by these men were put together in one book, The Chronicles. This book gives us a complete picture of the expedition and descriptions of the American Indian Tribes that lived over 500 years ago.



Eye Spy

In the campfire scene above Rodrigo Rangel records the day's events which would later appear in De Soto's Chronicles. Canyou pick out several important things?

- 1) Anna Mendez and Jose the Vareadore
- 2) Two ferocious war dogs
- 3) Two captive American Indians
- 4) A Spanish guard with a halberd, an axe like weapon on a pole

Any type of personal exploration or journey is important no matter how small. If we keep track of our history, years from now others will be able to tell those stories and share the truth of the past.

"He [De Soto] gave order to arm and cross to the mainland for the conquest, settlement, and pacification of those provinces that were entrusted to him by his majesty; this history will relate the things that occurred in this enterprise." -Account by Rodrigo Rangel

Just like Rangel during the De Soto expedition, describe what you did today.



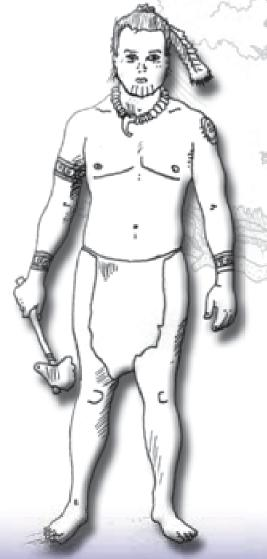
Today's Date:				The Park
		A STATE OF		
				1
The same of the sa				
		the state of the s		A 1964
	2	N SAME		CAM
	The second second			
		/A 40-50-50		
		4,63		
The second second			To C	And
White the same of the		8	SECTION STATE	The state of the s

Before joining the De Soto expedition, Juan Ortiz lived with several different Indian tribes. His ability to speak Spanish and several Indian languages helped Hernando de Soto **Activity Six**

Here are some words from the Timucuan language and their English translations.

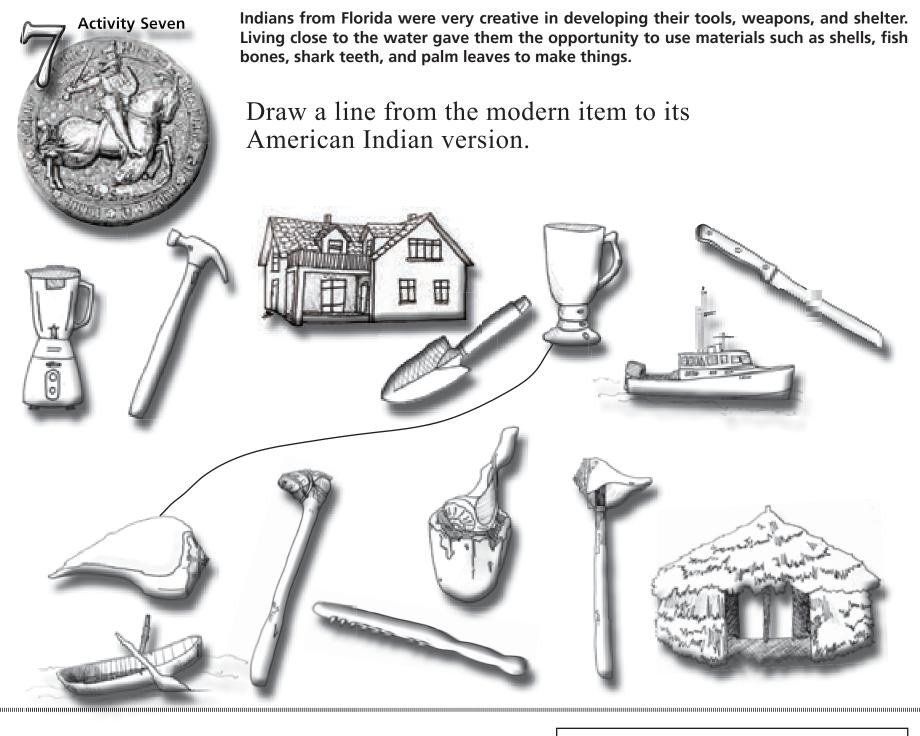
communicate with the different tribes they encountered.

The Timucuan people originally
lived in Northeast Florida and
Southeast Georgia.



TIMUCUAN	ENGLISH
Atulu	Arrow
Cala	Fruit
Caya Caya	Chicken
Chulufi	Bird
Itori	Alligator
Pira	Red
Plato	Dish
Quiti	Spoon
Tuma	Ten
Yabi	Fish Hook

You are a translator. Write a sentence using two of the Timucuan words in place of English.



Imagine being a kid back then and not having electricity, plastic, or batteries. That means no video games, no bicycles, no computer!




Design a Native American toy out of materials they would have had available.

Activity Eight



The American Indians in Florida knew a lot about the plants and animals that were in the forests and waterways. They depended on nature for food and supplies. De Soto brought some animals with him that were new to the Indians.

Meet Perico, he is out hunting with his atlatl and fishing spear. He served as a guide and interpreter for the Spanish. Circle the animals that Perico would have hunted. Put an X on the animals that the Spanish brought with them.





Lady of Cofitachequi

A year after starting the expedition, Hernando de Soto came to a large village located on the banks of a river in present day South Carolina. They were told by Indian guides that they would meet a mighty Chief there.

De Soto saw a woman being carried on a platform from the village by mighty warriors. Then she crossed the river in a canoe draped in furs and white linen. The Spaniards were impressed with the nobility of this woman and called her the Lady of Cofitachequi. She presented De Soto with gifts and told them they could take as much food as they needed. She then offered several strands of freshwater pearls and placed them around De Soto's neck as a gift of friendship.

Eye Spy

In the scene above, can you pick out several important things?

- 1) The string of freshwater pearls
- 2) A headdress with many white plumes and a golden sunrise
- 3) A morion helmet
- 4) A longbow



De Soto's army passed through ten modern states during their four year journey. They had to trust Indian guides to lead them through the country.

Using the map, write the names of the ten states labeled with the letters A-J. Connect dots by number on the map, to trace De Soto's route!

A:	
B:	
C:	
D:	
E:	
F:	
G:	
H:	
l:	
J:	



While traveling through the southeast United States, De Soto came upon many different Indian villages. The tribe that lived nearest Tampa Bay were the Tocobaga.



The houses on this map represent Indian villages. In the visitor center you will find maps to help you fill in the names of the villages. Write their names in the order that they were visited, the dates will help you.

<u> </u>	
July 15, 1539	
⊕ 2	
Late July, 1539	

0	5
	June 28 - July 5, 1540

☆ 4	
May 1, 1540	

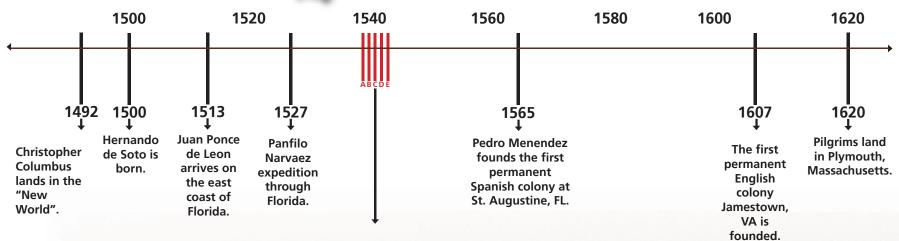
⊕ 6	
October 12 - 18, 1540	




A timeline shows the order things happened. Read this timeline like a sentence - start at the left and move right. The location of the mark tells the date the event occured and the space between the marks tell how much time passed from that event to the next. The red marks represent dates during De Soto's expedition through La Florida.



Try a timeline of your own! Fill in at least 4 dates that represent special events that have happened in your life on the blank line at the bottom of the page.





A: May 30th, 1539 - De Soto lands near Tampa Bay and begins his four year march through Florida and the southeast USA.

B: 1540 - De Soto meets La Senora de Cofitachequi, and eventually crosses the Appalachian Mountains. In October the Battle of Mabila takes place.

C: May 1541 - De Soto and his men become the first Europeans to see the Mississippi River.

D: May 1542 - De Soto dies of fever and is secretly buried in the Mississippi River.

E: 1543 - The remaining survivors of the expedition reach Mexico.

The Escape

Desperate to escape La Florida the survivors of the expedition returned to the banks of the Mississippi River. After four years and over four thousand miles of marching they were hungry and tired. More than half of the Spaniards that started the journey had died, including Hernando de Soto their leader, from illness and warfare.

The new leader of the expedition, Luís Moscoso, ordered the army to cut down trees and melt down their armor and weapons for nails in order to build seven boats.

On July 2, 1543 the last of the Conquistadors set sail down the Mississippi River. During their retreat the Spaniards passed many Indian villages. They were fiercely defended by the village warriors firing arrows at them from dugout canoes. Eventually the survivors would make it to the Spanish colony at Panuco, Mexico. Some of them stayed in Mexico others returned to Spain, including Ana Mendez.

Eye Spy

Pictured above is the escape the conquistadors made down the Mississippi River. Can you pick out these important things?



- 1) An Indian arrow stuck into the side of the boat
- 2) A conquistador loading his crossbow
- 3) Ana Mendez
- 4) Indian warriors attacking from their canoe
- 5) Escaupilla armor (a padded vest worn as armor)







Hike on the trail to complete the map and fill the red landmark boxes with their correct symbol:

Use your compass to mark the direction in the white boxes:

Prepare to use your senses while on the trail!

3 things you saw:	3 things you heard:
1.	1.
2.	2.
3.	3.
2 things you smelled:	2 things you touched:
1.	<u>1</u> .
2.	2.



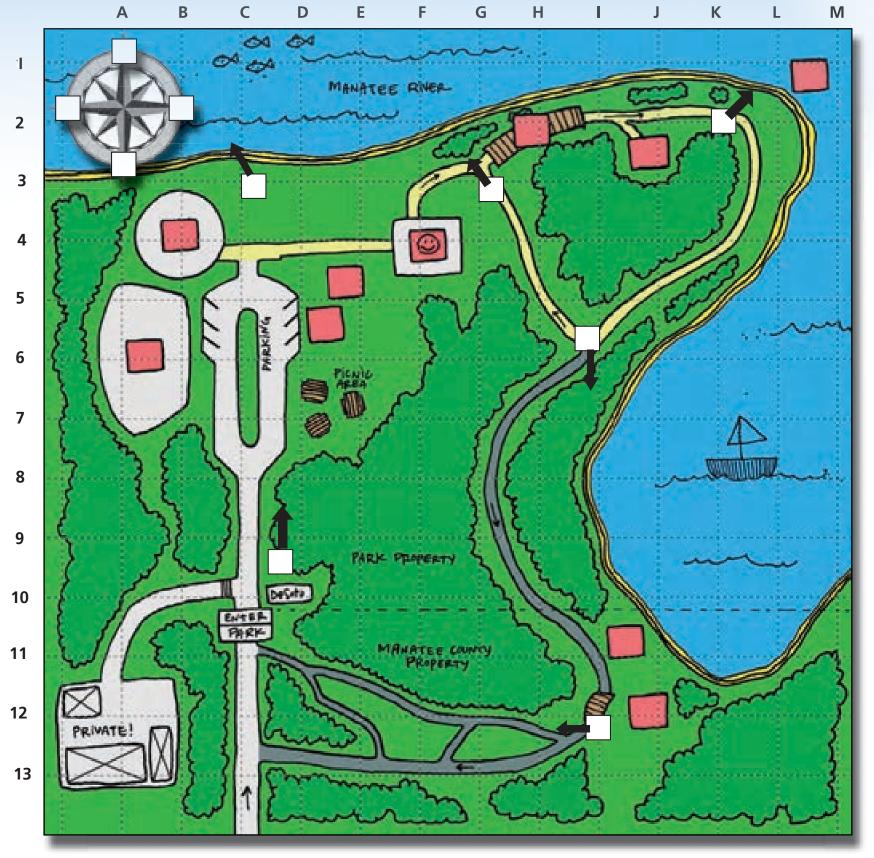
Write in the coordinates for the following markers:

Using orientation coordinates we can locate places on a map. Wherever two lines cross, coordinates can be found. Use your fingers to follow the lines to its letter or number. For example the visitor center is located at 4F.

Visitor Center	4F
Big Chickee	
Boardwalk	
Memorial Cross	



	MEMORIAL CROSS	+
	Lion's DEN	0
	DESOTO POINT	\Rightarrow
DESOTO HOLY E	UCHARIST MEMORIAL	1
	GUMBO LIMBO TREES	\$
В	RTHDAY MONUMENT	
*The visitor center has	CAMP UZITA	义
been done for you as	VISITOR CENTER	0
an example, but be careful	BOARDWALK	11
because not all symbols	MOUNTAIN RANGE	MM
will be needed!	TABBY HOUSE RUINS	合
	4 MILE BRIDGE	=
	BIG CHICKEE	X
GIANT SAND	OCASTLE LANDMARK	*
	DESOTO MONUMENT	•
	GRAFFITI TREE	++++



Please keep in mind that the National Parks are for everyone. Do your part to keep the parks beautiful.



Every Ranger's job is to protect the park and help guests understand and enjoy their visit. For you, as a Junior Ranger, you will take on the responsibility of caring for your National Parks.



Draw yourself as the Park Ranger.

Try and solve these park problems.



You are walking through the park when you see a visitor's dog running without a leash, why is this unsafe?



While on patrol you notice someone feeding the animals, why is this against the rules?



You see a visitor taking shells off of the historic Indian mounds, why should you stop them?



Now what? Most NPS sites have Junior Ranger programs, so when visiting them always be sure to ask!

If you won't be visiting any parks soon, try out our WebRangers site online! Ask an adult to help you get on the website and once there you can make your own Ranger Station and play fun games to learn more about history, the environment, and the NPS!

www.nps.gov/webrangers





Made possible with help and editing from the following people:

Jorge Acevedo, Angie Alvino, Diana Bauman, Meghan Donato, Heather Hill, Andy Loudon, Michelle Marc, Chuck Oshaben, Scott Pardue, Sarah Schoenfelder, Dan Stephens, Bruce Young, and all the volunteers and visitors of De Soto National Memorial.

Special thanks to the 2008 Junior Ranger Camp.

Designed and illustrated by Jessie Lampack.

Cover and large artwork by Hermann Trappman.

De Soto National Memorial





