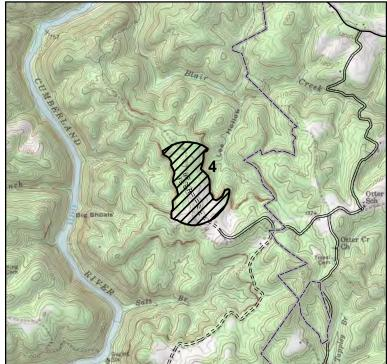
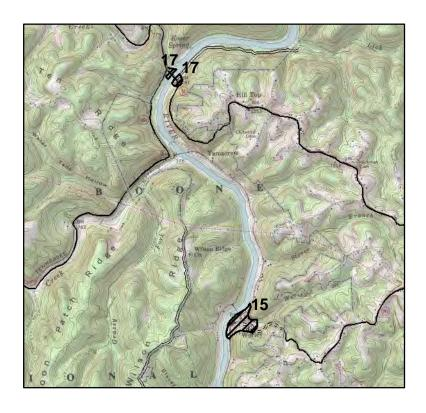
## Kentucky Hunting Safety Zones







Safety zones have been established around major public use areas. They are signed with yellow and red "safety zone" signs on trees. NO HUNTING is permitted within these zones.

Zone boundaries are generalizations only and should not be substituted for actual location of the marked zone boundaries.



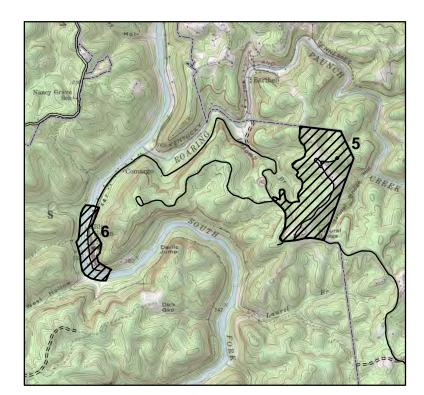
National Park Service Boundary

Safety Zone



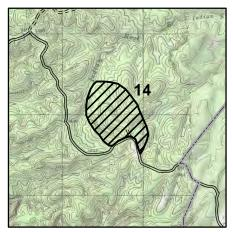
- 4. Bear Creek Horse Camp
- 5. Blue Heron Campground
- 6. Blue Heron River
- 15. Worley
- 16. Yahoo Falls
- 17. Yamacraw





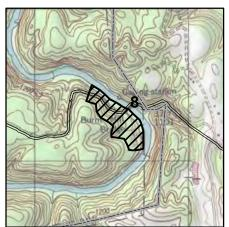
## Tennessee Hunting Safety Zones

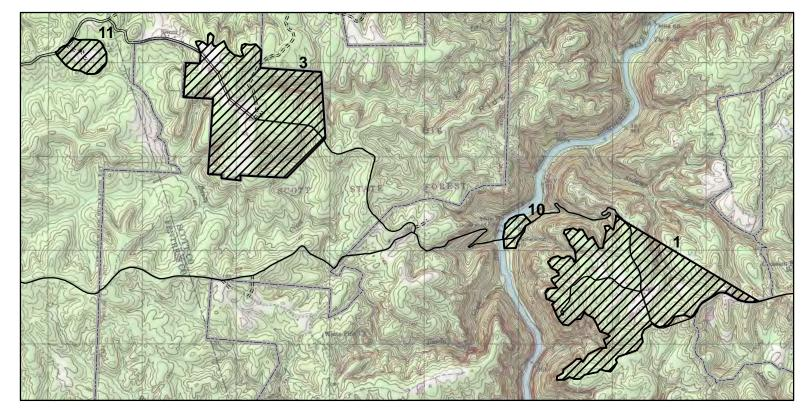


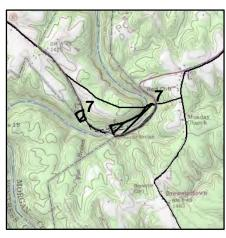


Safety zones have been established around major public use areas. They are signed with yellow and red "safety zone" signs on trees. **NO HUNTING** is permitted within these zones.

> Zone boundaries are generalizations only and should not be substituted for actual location of the marked zone boundaries.



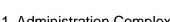






National Park Service Boundary





- 1. Administration Complex
- 3. Bandy Creek Complex
- 7. Brewster Bridge
- 8. Burnt Mill
- 9. Charit Creek
- 10. Leatherwood Ford
- 11. Oscar Blevins Farm
- 12. Peters Bridge
- 13. Station Camp Crossing
- 14. Station Camp Horse Camp



