


United States Army, Directorate of Public Works, Engineering Plans and Services Division Visual Materials, Circa 1820 - 1985

GOGA 39014



Golden Gate NRA, Park Archives, U.S. Army DPW EP&S Division Visual Materials, GOGA 39014 B3 F1

Golden Gate National Recreation Area

ATTN: Park Archives and Records Center Building 201, Fort Mason San Francisco, CA 94123 [Mailing Address]

Park Archives and Records Center

Presidio of San Francisco Building 667 McDowell Ave. San Francisco, CA 94129 [Physical Address]

go.nps.gov/gogacollections

Phone: 415-561-2807 Fax: 415-441-1618

Table of Contents

Introduction	<i>3</i>
Golden Gate National Recreation Area	3
Park Archives and Records Center	3
US Army, DPW, Engineering Plans and Services Division Visual Materials	6
Scope and Content	6
Title	
Dates	6
Collection Number	6
Creator	6
Volume	6
Provenance	
Scope and Content Note	
Organization and Arrangement	
Significance	
Related Collections and Sources	
Condition	
Index	
Formats	
Preferred Citation	
Processing Information	12
History	12
Series Description	14
Container List	20
Appendices	48
1. List of Abbreviations and Acronyms	49

Introduction

Golden Gate National Recreation Area

Park Description

Golden Gate National Recreation Area (GGNRA), a unit of the National Park Service, was established by an Act of Congress on October 27, 1972. The 80,000-acre park encompasses a great diversity of cultural and natural resources in and around the Bay Area of San Francisco, California. It includes Muir Woods National Monument and Fort Point National Historic Site.

The park holds almost five million three-dimensional and documentary artifacts dating from the time before European contact to the present. They are preserved and maintained for the public by the Division of Cultural Resources and Museum Management, which includes the Park Archives and Records Center (PARC).

Park Archives and Records Center

Historical Note

GGNRA and the sites within it have been collecting records since their inception. The PARC was established in 1994 to receive records and archival collections from the U.S. Army and the Presidio Army Museum after the closure of the Presidio of San Francisco as an Army base. The collections continue to grow through the donation of materials by private individuals, transfer of inactive park records by staff, and acquisition of relevant documentary materials.

Scope of Collections

The archival collections in the custody of the GGNRA document the history and activity of the various sites and groups associated with the park, described in the park's Scope of Collection Statement (2009).

The PARC contains U.S. Army and National Park Service facility records for the Presidio of San Francisco, forts and coast defense sites in the area, and various GGNRA sites. Subjects and sites documented include the United States Army (Bear Flag Revolt, Civil War, Spanish-American War, Mexican War, World War I, Army Air Service, Coast Artillery, Army medical facilities and issues, World War II, Army support during natural disasters, Viet Nam War, and Operation Desert Storm); Alcatraz Island (Army fortress, Army Disciplinary Barracks, U.S. Penitentiary, and Indian Occupation); the natural resources conservation movement resulting in the establishment of Muir Woods National Monument; agriculture in the Marin Headlands; Point Reyes Peninsula and Bolinas Lagoon areas; U.S. Lifesaving/Coast Guard Services; San Francisco Earthquake and Fire of 1906; Panama Pacific International Exposition of 1915; natural resources and environmental issues; and preservation of open space in the Bay Area. Also included in the PARC are many of the GGNRA administrative records that document the development and expansion of this park.

Visiting the PARC for Research

The PARC is located in an historic brick building, formerly a cavalry stable, on the Presidio of San Francisco. Collections and archives support services are available for walk-in research during open hours or by appointment. Please contact the PARC (see below) for the current schedule of reference hours.

Copy Services

Black and white photocopy services for standard and oversize materials are available on-site. Color photocopying, photographic duplication, and duplication of other media are available by special arrangement. Researchers are charged for all duplicates on a cost-recovery basis.

Rights and Publications

Copies are provided under the Fair Use provisions of the Copyright Law (Title 17, U.S.C.). Researchers must complete a Permission to Publish Contract form with the Park Archivist for any other intended use of these materials (such as publication or exhibit). Researchers should consult with staff regarding their needs for commercial or public use of materials.

Legal Status of Holdings

Many holdings of the PARC were acquired/transferred prior to the establishment of the archives program, and have little documentation on their provenance (source/chain of custody). All materials received after 1994 have been accessioned and documented. If provenance cannot be determined, the PARC assumes that it owns the property rights, but does <u>not</u> own the copyright. Staff will provide assistance, but it is the responsibility of the researcher to acquire permission from the copyright holder to cite, quote, or reproduce collection materials.

Collections developed by or for government organizations or operations are in the public domain and may be used, cited, and quoted without restriction, provided they are properly credited to the PARC. The archives contain no national security classified materials.

Donations to the Collections

The PARC welcomes donations of a variety of historic materials that meet the criteria in the Scope of Collections Statement and do not duplicate existing holdings. Collections are maintained for research use in perpetuity; there is no guarantee that items will be exhibited. If you own materials that may be relevant to the themes of GGNRA and would like to deposit them in the PARC, please consult with an archivist.

How to Use This Finding Aid

This document contains information on the contents and significance of an archival collection. It includes descriptive information; repository information; collection history; biographical or historical information on creators of the collection; and a container or folder list of everything in

the collection. After reviewing the finding aid, please discuss your specific needs with the archivist who will locate and retrieve the relevant materials.

How to Use the Collections

Please follow all rules and regulations regarding research, the use of the research facility, and the handling of collection materials. This will protect the collections so they continue to be available for generations to come. If anything appears to be out of order or damaged, please notify a staff member.

Contacts

For additional information on the use of archival collections at GGNRA, please contact the Park Archives and Records Center:

Mailing Address:

National Park Service Golden Gate National Recreation Area Attn: Park Archives and Records Center Fort Mason, Bldg. 201 San Francisco, CA 94123

Physical Address:

Park Archives and Records Center Presidio of San Francisco Building 667 McDowell Avenue San Francisco, CA 94129 Phone: (415) 561-2807

Fax: (415) 441-1618

United States Army, Directorate of Public Works, Engineering Plans and Services Division Visual Materials

Scope and Content

Title

United States Army, Directorate of Public Works, Engineering Plans and Services Division Visual Materials

Dates


Inclusive: Circa 1820-1985 Bulk: 1954-1978

Collection Number

Catalog number GOGA 39014 Accession numbers GOGA-02347 Army Records Groups: ADPWE-009

Creator

The creator was the United States Army, Directorate of Public Works (DPW), Engineering Plans and Services Division (EP&S) headquartered in Presidio of San Francisco Building 283.



Volume

7 Linear Feet:

- -3 boxes (12D x 8.25W x 5.5H) (3 LF)
- -3 boxes (10.75D x 8.5W x 5.5H) (3 LF)
- -2 document boxes (5W x 12.5D x 10.5H) (1 LF)

Provenance

The records were maintained and created by the operation of the United States Army, Directorate of Public Works (DPW), Engineering Plans and Services Division (EP&S) headquartered in Presidio of San Francisco Building 283. The records were transferred to the National Park Service (NPS) upon the deactivation of the Presidio of San Francisco (PSF) and the transfer of the Army's property to the NPS in 1994. On September 2, 1994, the National Park Service requested the release of certain records held in the custody of the U.S. Army that concern the facilities and resources the NPS would be managing in place of the Army. These records, with some exceptions, were released

and transferred to the National Park Service in accordance with the terms of cooperative agreements, and partially consisted of the materials in this collection.

Scope and Content Note

The United States Army Directorate of Public Works Engineering Plans and Services Division Visual Materials date from circa 1820 to 1985 with bulk dates from 1954 to 1978. The records document maps, plans, photographs, and other documentary materials that were in the Army's possession circa 1985, at which time the material was replicated into the form of microfiche aperture cards. In addition to aperture cards, the records also include microfiche, photographs, and photographic slides. The records document the United States Army operation and management at the Presidio of San Francisco and its subinstallations including Forts Baker, Barry, Cronkhite, Funston, Mason, Miley, Point, and Winfield Scott as well as coastal defense sites, Nike missile sites, Army Reserve Centers, other military sites, and other non-military sites in the Bay Area. The records relate to real property utilization and land and resource management at these sites.

Note: The Army records group included in this collection was surveyed prior to the processing and some material unrelated to the Golden Gate National Recreation Area's scope was discarded or transferred.

Organization and Arrangement

The United States Army Directorate of Public Works Engineering Plans and Services Division Visual Materials are organized into three series.

Series I: Aperture Cards
Arranged geographically and topically.

Series II: Microfiche Arranged topically.

Series III: Photographic Media Arranged by media.

Significance

The United States Army Directorate of Public Works Engineering Plans and Services Division Visual Materials contain significant information regarding the management of the facilities, utilities, and resources administered by the United States Army at the Presidio of San Francisco. The records provide insight into the historic management of the areas now within the boundaries of the Golden Gate National Recreation Area and will support further management and preservation of these areas. The files are original to the site and are not contained or duplicated elsewhere.

The aperture cards represent a selection of the maps, plans, and other documentation the Army was in possession of at the time of the microfilming project circa 1985. Since that time, the Army records that these aperture cards were made from were transferred to the GGNRA Park Archives and have subsequently been surveyed and select out-of-scope

records were weeded or transferred to other repositories. Also, some of the records captured by the aperture cards were never transferred in hardcopy form to the GGNRA Park Archives. Therefore, the aperture cards represent what was in the Army records holdings at the Presidio of San Francisco at one point in time. Some of the plans that are documented in the aperture cards having been destroyed or transferred to other repositories could not necessarily be located again.

Related Collections and Sources

Please note that this list is not comprehensive. It is intended as an aid to researchers. For more complete information, contact the reference archivist.

Golden Gate National Recreation Area, Park Archives Collections

GOGA-02347	Army Engineering Plans for Forts Baker, Barry, Cronkhite, Funston, and Miley
GOGA-02347	U.S. Army Regulations Collection (AREG)
GOGA-02347	Presidio of San Francisco Building Plans
GOGA-02347	Presidio of San Francisco Infrastructure Plans
GOGA 5333	Army Standard Building Plans
GOGA 6674	Angel Island: United States Army Maps, Aerial Shots, and Drawings c.1864-1976
GOGA 18195	Letterman General Hospital and Letterman Army Institute of Research Building Plans Collection, 1960-1993
GOGA 35159	Presidio of San Francisco Historical Real Estate Records
GOGA 35300	Presidio Department of Engineering Building Plans
GOGA 35301	Presidio Training and Support Center (TASC) Negative Collection
GOGA 35336	U.S. Public Health Service Hospital / Marine Hospital Archives
GOGA 35337	Fort Mason Collection, 1870-1994
GOGA 35338	Army Real Estate Records Collection
GOGA 35344	Nike Ajax and Hercules Plans and Records Collection

GOGA 37024	Sixth U.S. Army Environmental Office Records
GOGA 37252	U.S. Army Project Records
GOGA 38131	Sixth U.S. Army, Directorate of Public Works, Maintenance Shops Records
GOGA 38738	Sixth U.S. Army, Directorate of Public Works, Master Planning Branch Records
GOGA 39004	United States Army Administrative Records
GOGA 39013	Letterman Army Hospital Records

Condition

Overall the records are in good and stable condition. Some of the aperture cards have condition issues including silvering, adhesive failure, and acid burn. The original section dividers were made from acidic card stock and were replaced by acid free stock during the rehousing process. The aperture cards were rehoused into acid free boxes with acid free dividers. Many of the aperture cards have handwritten descriptive notes in pen, pencil, and/or ink stamp. The aperture cards were created through replication of existing Army maps and plans; therefore, the quality and completeness of the microfiche image is dependent upon the quality and completeness of the original plan or map. Some of the aperture cards are overly dark or light in density, or are poorly replicated. Some of the aperture cards are mounted backwards.

Index

Angel Island (Calif.)
Battery Alexander
(Calif.)
Battery Cavallo (Calif.)
Battery Chamberlin
(Calif.)
Battery Cranston
(San Francisco,
Calif.)

Battery Crosby (Calif.) Battery Davis (Calif.)

Battery Duncan (Calif.)

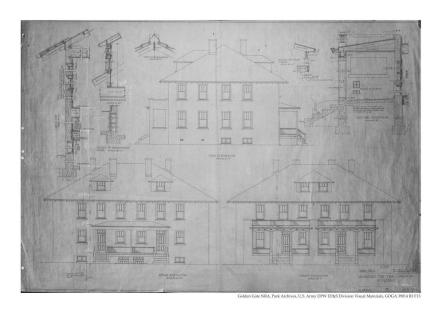
Battery Dynamite (San Francisco, Calif.)

Battery Godfrey (Calif.)

Battery Howe-Wagner (Calif.)

Battery Kirby (Calif.)

Battery Lancaster (Calif.)



Battery Marcus Miller (Calif.)

Battery McIndoe (Calif.)

Battery McKinnon Stotsenberg (Calif.)

Battery Mendell (Calif.)

Battery Number 129 (Calif.)

Battery O'Rourke (Calif.)

Battery Rathbone (Calif.)

Battery Saffold (Calif.)

Battery Sherwood (Calif.)

Battery Slaughter (Calif.)

Battery Smith (Calif.)

Battery Spencer (Calif.)

Battery Townsley (Calif.)

Battery Wallace (Calif.)

Battery Yates (Calif.)

Buildings--Maintenance

California

Camp Parks (Calif.)

Camp Pendleton (Calif.)

Cement Hills (Calif.)

Coast Defenses--California

Construction

Crissy Field (San Francisco, Calif.)

Elmira (Calif.)

Fort Baker (Calif.)

Fort Barry (Calif.)

Fort Cronkhite (Calif.)

Fort Douglas (Utah)

Fort Funston (Calif.)

Fort MacArthur (Calif.)

Fort Mason (Calif.)

Fort Miley (San Francisco, Calif.)

Fort McDowell (Calif.)

Fort McPherson (Ga.)

Fort Ord (Calif.)

Fort Point (San Francisco, Calif.)

Fort Point National Historic Site (San Francisco, Calif.)

Fort Winfield Scott (Calif.)

Golden Gate Bridge (San Francisco, Calif.)

Golden Gate National Recreation Area (Calif.)

Golden Gate National Recreation Area (Calif.)--Buildings, Structures, etc.

Golden Gate National Recreation Area (Calif.)--History

Golden Gate Park (San Francisco, Calif.)

Hamilton Air Force Base (Calif.)

Historic buildings--California

Hunter-Liggett Military Reservation

Lake Chabot (Calif.)

Letterman Army Institute of Research

Letterman Army Medical Center

Letterman General Hospital (San Francisco, Calif.)

Maintenance and Repair

Milagra Ridge (Calif.)

Military administration

Military Architecture

Military bases--California--San Francisco

Military bases--Maintenance

Military maps

Nike Site SF-51

Nike Site SF-88L (Calif.)

Oakland Army Base (Oakland, Calif.)

Photography, Military

Point Bonita (Calif.)

Presidio of San Francisco (San Francisco, Calif.)

Presidio of San Francisco (Calif.)--Buildings

Presidio of San Francisco (Calif.)--History.

Public Health Service Hospital (San Francisco, Calif.)

Rocky Ridge (Calif.)

San Francisco (Calif.)

San Francisco Bay Area (Calif.)--History, Military

San Pablo Ridge (Calif.)

San Pedro (Calif.)

San Rafael (Calif.)

Sausalito (Calif.)

Sutro Heights Park (San Francisco, Calif.)

Sweeney Ridge (Calif.)

Travis Air Force Base (Calif.)

United States. Army.

United States. Army--Facilities

United States. Army--Handbooks, manuals, etc.

United States. Army--Management

United States. Army--Military construction operations

United States. Army--Operations other than war

United States. Army--Personnel.

United States. Army--Regulations

United States. Army Reserve.

Formats

Aperture cards

Microfiche

Photographs

Slides (Photographs)

The aperture cards and microfiche contain the following formats:

Aerial photographs

Building Plans

Cartoon (humorous image)

Certificates

Clippings

Directories

Document

Drawings (visual work)

Floor-plan drawings

Handbooks

Logs (records)

Manuals (instructional materials)

Maps

Military maps

Military records

Newsclippings

Official reports

Organizational Charts

Photographic Prints

Photographs

Publications

Reports

Rosters

Specifications

Surveys (documents)

Technical Manuals

Telephone directories

Preferred Citations

"Golden Gate NRA, Park Archives, United States Army Directorate of Public Works Engineering Plans and Services Division Visual Materials, GOGA 39014, [Box and Folder Number], [Document Title]"

-Or -

"Golden Gate NRA, Park Archives, US Army DPW EP&S Visual Materials, GOGA 39014, [Box and Folder Number], [Document Title]"

Processing Information

Processed by Nicole Hayduk, Completed in July of 2014.

History

The Army at the Presidio of San Francisco

The U.S. Army was stationed at the Presidio of San Francisco from 1846-1994, the last Army headquarters being the Sixth U.S. Army. The Presidio of San Francisco military reservation at the Golden Gate developed into the most important Army post on the Pacific Coast. Over time its armaments evolved from smooth bore cannons to modern missiles. It became the nerve center of a coastal defense system that eventually included Alcatraz and Angel Island and that reached as far north as the Marin Headlands and as far south as Fort Funston. These lands were all incorporated into the Golden Gate National Recreation Area beginning in 1972. Eventually, there were five distinct posts at the Presidio, each with its own commander: the Main Post, Fort Point, Letterman Hospital, Fort Winfield Scott, and Crissy Army Air Field. Also on the 1,491-acre reservation were a Coast Guard lifesaving station and a U.S. Public Health Service Hospital. The Presidio of San Francisco's subinstallations included Forts Baker, Barry, Cronkhite, Funston, Mason, and Miley, as well as various U.S. Army Reserve Centers throughout the San Francisco Bay Area.¹

In 1972, the Presidio of San Francisco, then an active installation, was included within the boundaries of the Golden Gate National Recreation Area. In 1989, the Presidio of San Francisco was selected to close as part of the Base Realignment and Closure Act that was designed to close excess military bases. On October 1, 1994, after the post became excess to military needs, it was transferred to the National Park Service.²

¹ Golden Gate National Recreation Area website. "U.S. Military Period, 1846-1994." Accessed 6/5/2014, http://www.nps.gov/prsf/historyculture/us-military-period.htm>.

² Ibid.

Series Description

The United States Army Directorate of Public Works Engineering Plans and Services Division Visual Materials are organized into three series: Aperture Cards, Microfiche, and Photographic Media.

Series I: Aperture Cards

Volume: 6 linear feet

Box Range: 1-6

Dates: Inclusive: Circa 1820-1985

Bulk: 1954-1973

Arrangement: This series is arranged geographically and topically.

Description:

This series contains apertures cards that document a selection of the maps, plans, and other documentary material the Army was in possession of at the time of the microfilming project circa 1985. The records document land, infrastructure, and resource management of the lands and real estate administered by the Army headquarters at the Presidio of San Francisco, including its Bay Area and regional subinstallations. The aperture cards are organized geographically then topically. Geographic sites include non-military sites in the United States, State of California, and Bay Area; Presidio of San Francisco (PSF); Forts Baker, Barry, Cronkhite, Funston, Mason, Miley, Point, Winfield Scott; and other military sites in the Bay Area and greater United States. Topics include Army and PSF administration, construction drawings, master planning documentation, and other general references and resources. The aperture cards document a variety of formats including aerial and historic photographs; maps and plans; drawings; publications; regulations; news articles; cartoons; reports; surveys; studies; and record books.

Geographical:

United States General: B1 F1 – B1 F2.

Maps of the United States and regional maps including a United States mileage chart.

State of California: B1 F3 – B1 F6.

Maps and plans of highways; Doyle Drive widening and expansion project; State of California Office of Architecture and Construction plans for Army projects; and California State Park system maps.

Bay Area Non-Military Sites

City of San Francisco: B1 F6A – B1 F11.

Maps and plans of the City of San Francisco; earthquake faults; historic lands and real estate; San Francisco Bay; and 49-Mile Scenic Drive. Also

includes mayor and civic rosters; Golden Gate Park news article; and San Francisco Bay Area development and population studies.

Golden Gate (GGB) and Golden Gate Bridge Highway and Transit District (GGBH&TD): B1 F12 – B1 F13.

Plans for Golden Gate Bridge projects; historic photographs; and news articles.

Golden Gate National Recreation Area (GGNRA): B1 F14.

Maps and plans of park boundaries, Fort Point National Historic Site, Baker Beach, Crissy Field, Golden Gate Promenade, and park land use.

Sausalito and Marin County: B1 F15.

Sewage treatment plant site map and Sausalito zoning map.

Presidio of San Francisco (PSF) and Forts Baker, Barry, Cronkhite (BBC):

B1 F16 – B1 F17.

General site maps. Maps and plans of land transfer to Golden Gate National Recreation Area and debris disposal.

Presidio of San Francisco (PSF)

General: B1 F18 – B1 F28.

Historic maps, photographs, general site maps, and detail site plans. Maps and plans of real estate, projects, boundaries, roads, as well as retired plans.

Crissy Army Air Field (Crissy Field): B1 F29.

Site map and maps and plans of infrastructure and transportation.

El Polin: B1 F30.

Aerial photographs, renderings, and building layouts of the El Polin school site.

Letterman Army Hospital Complex: B1 F31 – B1 F43.

Maps and plans of Letterman General Hospital, Letterman Army Medical Center, and Western Medical Institute of Research (later became Letterman Army Institute of Research) documenting grounds maintenance, projects, barracks, site plans, veterinary facility, annex addition, facilities, demolition, and parking. Documents facilities in the Presidio of San Francisco 1000 and 1100 areas.

Presidio Officers' Club: B1 F44.

Redevelopment and interior layouts of Presidio of San Francisco Building 50.

Public Health Service Hospital (PHSH): B1 F45.

As-built plans, assignment plans, and parking plans.

United States Army Reserve Centers (USARC): B1 F46.

Photograph of Golden Gate United States Army Reserve Center (USARC) dedication plaque at the Presidio of San Francisco 25th Avenue gate.

Wherry Housing: B1 F47.

Maps and plans of buildings, utilities, infrastructure, and grounds maintenance for Wherry Housing in Presidio of San Francisco 1500 Area.

Forts Baker, Barry, and Cronkhite (BBC): B1 F48.

Maps of general area, real estate, and bicycle path.

Fort Baker (FOBK)

General: B1 F49 – B1 F51.

Aerial photographs and maps and plans of utilities, infrastructure, Point Cavallo searchlight, and proposed United States Army Reserve (USARC) project.

Horseshoe Cove: B1 F52.

Dredging survey drawings.

Coastal Defenses: B1 F53 – B1 F58.

Maps and plans of Batteries Cavallo, Duncan, Kirby, Spencer, Yates, and mine-associated facilities and equipment.

Fort Barry (FOBR)

General: B1 F59.

Maps and plans of facilities and roads as well as historical records of engineer property.

Point Bonita: B1 F60.

Maps and plans of signal station, topography, and general site plan.

Coastal Defenses: B1 F61 – B1 F68.

Maps, plans, and historical records of engineer property for Batteries SCR 296, Number 129, Alexander, Mendell, O'Rourke, Rathbone, McIndoe, Smith, and Wallace.

Fort Cronkhite (FOCR)

General: B1 F69.

Maps and plans of utilities, Tennessee Point gun emplacements, and fire control station.

Coastal Defenses: B1 F70 – B1 F72.

Maps and plans of Battery Townsley, Battery Townsley Reserve, and PSR Rooms.

Fort Funston (FOFU): B2 F1 – B2 F2.

Maps and plans of real estate, Nike Site SF-59, right-of-ways, utilities, and Battery Davis.

Fort Mason (FOMA): B2 F3 – B2 F5.

General site maps and phasing plans.

Fort Miley (FOMI): B2 F6.

Maps and plans of Fort Miley.

Fort Point (FOPO): B2 F7 – B2 F10.

Maps, plans, and photographs of United States Coast Guard Station, Fort Point National Historic Site, improvement projects, boundaries. Fort Winfield Scott (Fort Point) Fort Record Book.

<u>Fort Winfield Scott (Fort Scott/FOSC) Coastal Defenses:</u> B2 F11 – B2 F26.

Maps and plans of Batteries Chamberlin, Cranston, Crosby, Dynamite, Godfrey, Howe-Wagner, Lancaster, Marcus Miller, McKinnon Stotsenberg, Saffold, Sherwood, Slaughter, as well as mining casemate, Rob Hill, and Fort Scott switchboard.

Other Military Sites

Other Bay Area Military Sites

Angel Island: B2 F27 – B2 F28.

Maps and plans of Fort McDowell, Nike Site SF-91, and Angel Island State Park.

<u>Camp Parks Reserve Forces Training Area (PRFTA):</u> B2 F29.

Maps and plans of Army Reserve Center at Camp Parks.

Fire Control Stations: B2 F30.

Maps and plans of Bay Area fire control stations including sites at Presidio of San Francisco, Pillar Point, Milagra Knob, Devils Slide, Frank Valley, Fort Barry, Fort Baker, Fort Cronkhite, Sutro Heights, and Mussel Rock.

Hamilton Air Force Base (HAFB): B2 F31.

Maps and plans and Hamilton Air Force Base.

Milagra Ridge Military Reservation: B2 F32.

Maps and plans of sewer lines, topography, real estate, and harbor defenses of San Francisco.

Nike Sites: B2 F33 – B2 F44.

Maps and plans for Nike Sites including SF-08-09 San Pablo Ridge, SF-25 Rocky Ridge, SF-31 Lake Chabot, SF-51 Milagra Ridge and Sweeney Ridge, SF-59 Fort Funston, SF-87 Fort Cronkhite, SF-88 Fort Barry, SF-93 San Pedro Point, T-10 Elmira, and T-86 Cement Hills.

Oakland Army Base (OAB): B2 F45.

Space utilization proposals, building floor plans, and United States Army Reserve operational information.

<u>United States Army Reserve Centers (USARC):</u> B2 F46 – B2 F47. Maps and data for California and Nevada Army Reserve Centers.

Greater United States: B2 F48 – B2 F55.

Maps and plans of Fort Douglas, Utah; Rio Vista, California; Maryland; USARC Modesto, Reno, Chico, and Las Vegas; Palo Alto Veterans' Administration Hospital; Fort MacArthur; Camp Pendleton Marine Corps Base; Hunter-Liggett Military Reservation; Fort Ord, California; and FORSCOM Headquarters at Fort McPherson, Georgia

Topical:

General Army and Presidio of San Francisco (PSF) Administration: B2 F56 – B2 F65. Army administrative materials including organizational charts, staff directories, areas of responsibility, office management records, correspondence, signs, graphics, cartoons, employee certificates, menus, and maps of Bay Area military installations.

Construction Projects (Various areas)

General Projects: B2 F66 – B2 F73.

Project renderings and drawings; project guidance, regulations, and specifications; Minor Construction Army Reserve (MCAR) program; and project plans for the Presidio of San Francisco and its subinstallations including Forts Baker, Barry, and Cronkhite and United States Army Reserve Centers (USARC) in California and Nevada.

Construction Drawings and As-Builts, C-1000 through C-7715: B2 F74 – B6 F48.

Arranged by C Series Number. Construction projects at the Presidio of San Francisco and its subinstallations including Bay Area Nike Sites, Fort Winfield Scott, Letterman General Hospital, Western Medical Institute of Research (later became Letterman Army Institute of Research), Fort Baker, Fort Barry, Fort Cronkhite, and coastal defense sites.

Master Planning

Master Plan Basic Information Maps

Presidio of San Francisco: B6 F49 – B6 F67.

Master Plan Basic Information Maps for Presidio of San Francisco lands, infrastructure, utilities, and systems, as well as orthophotographs.

Forts Barry, Baker, and Cronkhite (BBC): B6 F68 – B6 F118.

Master Plan Basic Information Maps for Forts Baker, Barry, and Cronkhite lands, infrastructure, utilities, and systems.

Master Plan Future Development Plans

Presidio of San Francisco: B6 F119 - B6 F138.

Master Plan Future Development Plans for Presidio of San Francisco real estate, land, transportation, infrastructure, utilities, systems, recreation, and Crissy Field.

Forts Barry, Baker, and Cronkhite (BBC): B6 F139 – B6 F141.

Master Plan Future Development Plans for Forts Baker, Barry, and Cronkhite land, infrastructure, utilities, and systems.

References and Resources: B6 F142 – B6 F145.

Facility criteria reference chart, conversion table, operations forms, specifications, regulations, guidance documents, news articles, and technical data package list.

Series II: Microfiche

<u>Volume:</u> 1.8 linear feet <u>Box Range:</u> B7 F1 – B8 F9 <u>Dates:</u> 1978-1985

Arrangement: This series is arranged topically.

Description:

This series is arranged topically. Topics include reports and Army regulations and publications. The reports regard the Integrated Facilities System (IFS) for the Engineering Plans and Services Division; Real Property Inventory and Building

Information Schedule; SAILS (Standard Army Integrated Logistic System); SCIPMIS (Standard Civilian Personnel Management Information System); SIDPERS (Standard Installation / Division Personnel System); STANFINS (Standard Army Finance Information System); and STARFIARS (Standard Army Financial Inventory Accounting and Reporting System). The Army regulations and publications include information about the Army Privacy Program; Army management and structure; FORSCOM publication indexes; technical manuals; lists of abbreviations; Army master data file, and MILSCAP (Military Standard Contract Administration Procedures).

Series III: Photographic Media

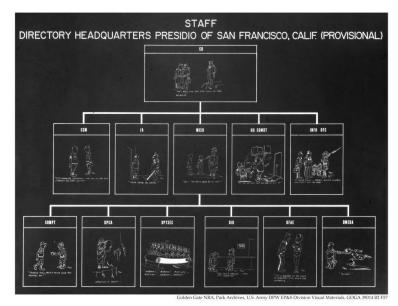
Volume: 0.2 linear feet
Box Range: B8 F10-11
Dates: Undated.

Arrangement: This series is arranged by media: photographs then 35mm slide.

Description:

This series contains one folder of black and white photographs and one folder containing

one black and white 35mm slide. The photographs document coastal defenses and batteries at the Presidio of San Francisco and Forts Baker, Barry, and Cronkhite including Batteries Kirby, Duncan, Alexander, Spencer, Yates, Wagner, and Point Bonita. The 35mm slide depicts the interior of the Programmed Instruction Lab, presumably at the Presidio of San Francisco.



Container List – GOGA 39014 – United States Army, Directorate of Public Works, Engineering Plans and Services Division Visual Materials

Box	Folder	Series	Date	Folder Title
001	001	1 - Aperture Cards	1972	United States Mileage Chart [Aperture cards]
001	002	1 - Aperture Cards	no date	Continental United States Map, California Counties Map, Western USA Map, USA County Map [Aperture cards]
001	003	1 - Aperture Cards	1971	State of CA Highway Dept Drawings-Doyle Drive/Marina Viaduct Widening/Expansion: Boring Sites, Prelim Drainage Design, Widening Prop, Shopping Ctr Complex Area, 3 Radius Turns near Stables, McDowell/Lincoln [Aperture cards]
001	004	1 - Aperture Cards	1971-1973	State of CA Office of Architecture/Construction Plans: Army Std Brks, Enl Women's/WAC/Enlisted Men's Brks, Funston Ave Extension, LAMC Annex Demo Prog, Tree/Ground Cover/Planting & Prkg Area/Access Rd EW Brks [Aperture cards]
001	005	1 - Aperture Cards	no date	State of California: Proposed Unit Motor Pool [Aperture cards]
001	006	1 - Aperture Cards	no date	California State Park System Map [Aperture cards]
001	006A	1 - Aperture Cards	1873-1970	City of San Francisco - Districts Map; Zoning Maps; Mayor and City Rosters; Earthquake Faults; Sale Map of Salt Marsh and Tidelands in City of San Francisco [Aperture cards]
001	007	1 - Aperture Cards	1969	San Francisco Entrance to the Bay - Coast and Geoditic Survey Maps [Aperture cards]
001	800	1 - Aperture Cards	1972	Golden Gate City Park [Golden Gate Park] - California Living Article entitled "What's Where In the Park" [Aperture cards]
001	009	1 - Aperture Cards	1970-1971	San Francisco 49-Mile Scenic Drive: Article about Proposal to make into 59-Mile Scenic Drive, PSF General Site Map showing scenic drive [Aperture cards]
001	010	1 - Aperture Cards	1849-1850c	Official Map of San Francisco - Re-survey by William Eddy, Chief Engineer [Aperture cards]
001	011	1 - Aperture Cards	1970-1972	Metro Plans: SF Bay Area Metropolitan Area Study-Population Stdy, Comprehensive Plan-Regional Rapid Transit, Bay Area Develop, USARC Rpt/Stdy/Plans, HAFB/FOBK Stdy-USAR Strength, Site Maps-SF/Bay Area [Aperture cards]

Box	Folder	Series	Date	Folder Title
001	012	1 - Aperture Cards	1969	Golden Gate Bridge Highway and Transit District [GGBH&TD]: GGB Maintenance Area Project Proposal [Aperture cards]
001	013	1 - Aperture Cards	1936-1973	Golden Gate Bridge: Historic Photograph China Clipper over GGB under construction; Expansion of Toll Plaza - Maintenance Building Elevation & General Plan; Roundhouse Restaurant newsclipping; Photograph [Aperture cards]
001	014	1 - Aperture Cards	1970-1974	GGNRA: Boundary Maps, Fort Point NHS, Baker Beach, Crissy Army Air Field [Crissy Field], Golden Gate Promenade, PSF General Site Maps, Hamilton Air Force Base [HAFB], Land Transfers and Permits [Aperture cards]
001	015	1 - Aperture Cards	1970	Sausalito Marin County Sewage Treatment Plant - Fort Baker [FOBK] General Site Map; Sausalito Zoning Map [Aperture cards]
001	016	1 - Aperture Cards	no date	General Presidio of San Francisco [PSF], Fort Baker [FOBK], Fort Barry [FOBR] Map [Parcels 1-4 Marked in Preparation for transfer to GGNRA] [Aperture cards]
001	017	1 - Aperture Cards	1969-1970	Debris Disposal-PSF & BBC: FOBR Communication Line Relocation in Debris Disposal Area, Plan for Disposal of Excavated Material-Battery Crosby South Site/Bay Site [Aperture cards]
001	018	1 - Aperture Cards	1913-1972	Presidio of San Francisco [PSF]: Historical Maps, Audited Maps, Real Estate, Berthing Pier/Sea Wall Proposal, Bicycle Path, Boundaries, Land Chronology, Record of Survey, Metes & Bounds [Aperture cards]
001	019	1 - Aperture Cards	1929-1971	Presidio of San Francisco [PSF] - Tronoff Southeast Boundary Survey: PSF Boundary - Description of Metes & Bounds, Report of Survey for South & East Boundaries of PSF [Aperture cards]
001	020	1 - Aperture Cards	1970-1971	PSF Aerial Photographs: PSF, Enlisted Women's Barracks/Bachelor Officers' Quarters Sites, Main Post w/Arguello Road Extension/El Polin School Site, Nike Site & New Housing Units, Golf Course Orthophoto [Aperture cards]
001	021	1 - Aperture Cards	1881-1936	PSF Historical Photographs: Alameda, Battery Stotsenberg, Confinement Facility, Crissy Army Air Field [Crissy Field], Montgomery St Brks, Parade Ground/Main Post, China Clipper-Golden Gate Bridge [Aperture cards]
001	022	1 - Aperture Cards	1820-1973	Presidio of San Francisco [PSF] Historical Maps: Cartoons, Vallejo's 1820 Map; Development of Reclaimed Land San Francisco Shoreline 1850-1973; PSF undated, 1895, 1907, 1910 Maps; Fort Scott [FOSC] ca1900 Map [Aperture cards]

Box	Folder	Series	Date	Folder Title
001	023	1 - Aperture Cards	1969-1972	Category Code 800.00 [PSF Roads]: PSF Roads & Intersection Changes, Funston Avenue Extension, Arguello Boulevard Realignment, Intersection of Lombard Street and Presidio Boulevard [Aperture cards]
001	024	1 - Aperture Cards	1958-1976	Retired Plans Card - Presidio of San Francisco [PSF] - Detail Site Plans - Various Construction Projects and Buildings/Facilities/Areas [Aperture cards]
001	025	1 - Aperture Cards	1882-1971	Presidio of San Francisco [PSF] and Fort Scott [FOSC] Maps and Plans [Aperture cards]
001	026	1 - Aperture Cards	1949	Presidio of San Francisco [PSF] - Vehicle Storage Warehouse - Harmon Hall Maintenance Shop (PSF Bldg 649) [Aperture cards]
001	027	1 - Aperture Cards	no date	Presidio of San Francisco [PSF] - Proposed Addition to Firehouse Bldg 218 [Aperture cards]
001	028	1 - Aperture Cards	1972	Presidio of San Francisco [PSF] - Teal Conference Room [Aperture cards]
001	029	1 - Aperture Cards	1967-1974	Crissy Army Airfield [Crissy Field] - PSF: General Site Map, Survey, Location of Railroad Tracks and Facilities in Mason Street Area, Motor Pool - Transportation Motor Pool [TMP] Area, Future Helipad Area [Aperture cards]
001	030	1 - Aperture Cards	1970	El Polin School Site: Oblique Aerial Photograph, Building Layout, Aerial Renderings [Aperture cards]
001	031	1 - Aperture Cards	no date	Letterman Hospital Paving & Landscaping: Site Dimension, Construction Details, Regrading Plan, Irrigation Plan, Planting Plan [Aperture cards]
001	032	1 - Aperture Cards	1970-1972	Letterman General Hospital [LGH]: Site Plans, EM Medical Barracks [Aperture cards]
001	033	1 - Aperture Cards	1972	Letterman General Hospital [LGH] - Veterinary Facility (LGH Project T051) [Aperture cards]
001	034	1 - Aperture Cards	1965	Presidio of San Francisco [PSF] - Letterman General Hospital [LGH] - General Site Plan & Detail Site Plan [Aperture cards]
001	035	1 - Aperture Cards	1968-1970	Letterman General Hospital [LGH] - Annex Area and Detail Site Map [Aperture cards]
001	036	1 - Aperture Cards	1977	Letterman Army Medical Center [LAMC] / Letterman General Hospital [LGH] Annex Redevelopment [Aperture cards]
001	037	1 - Aperture Cards	1972-1977	Letterman Army Medical Center [LAMC]: Annex Addition, Functional Layouts, Facilities/Buildings [Aperture cards]

Box	Folder	Series	Date	Folder Title
001	038	1 - Aperture Cards	1967-1973	Retired Letterman Army Medical Center [LAMC] Annex: Spink Corporation Plans, LGH Annex Future Development Plans, Enlisted Dining Facility, Enlisted Barracks without Dining Facilities [Aperture cards]
001	039	1 - Aperture Cards	1982	Letterman Army Medical Center [LAMC] Alterations to L/UA Vascular Procedures Room LAMC Bldg 1100 [Aperture cards]
001	040	1 - Aperture Cards	1964-1971	LAMC [Letterman Army Medical Center] Demolition: Building Retention Study LGH [Letterman General Hospital], LGH Building Demolition Plans and Lists [Aperture cards]
001	041	1 - Aperture Cards	1970-1977	Letterman Army Medical Center [LAMC]: Building Demolition, LAMC Annex, Parking, Barracks, Generator, Site Plans, WMIR, Boundaries, EM Medical Barracks and Dining Facility, Theater, Spink Corporation Plans [Aperture cards]
001	042	1 - Aperture Cards	1973	Change Parking WMIR [Western Medical Institute of Research] Access [Pedestrian] Overpass [Aperture cards]
001	043	1 - Aperture Cards	1969-1977	Western Medical Institute of Research [WMIR]: LAIR Parking Expansion, Construction, Disposal Sites, LGH Theater, Site Plans, Pedestrian Overpass [Aperture cards]
001	044	1 - Aperture Cards	1955-1972	Presidio of San Francisco [PSF] Officers' Open Mess [POOM]/Officers' Club, PSF Bldg 50: Proposed Extension/Changes, Interior Layout, PSF Location Map [Aperture cards]
001	045	1 - Aperture Cards	1981	Public Health Service Hospital [PHSH] - As-Builts / Assignment Plans; Parking Plan [Aperture cards]
001	046	1 - Aperture Cards	1970	Golden Gate U.S. Army Reserve Center Dedication Plaque at Presidio of San Francisco [PSF] 25th Avenue Gate [Aperture cards]
001	047	1 - Aperture Cards	1970-1972	Wherry Housing, Presidio of San Francisco [PSF] 1500 Area: Building Map, Sanitary Sewer Mains, Grounds Maintenance/Rehabilitation, Landscaping [Aperture cards]
001	048	1 - Aperture Cards	1971	BBC [Fort Baker (FOBK), Fort Barry (FOBR), Fort Cronkhite (FOCR)]: General Maps, Real Estate, Temporary Bicycle Path [Aperture cards]
001	049	1 - Aperture Cards	1970	Fort Baker [FOBK] Aerial Photographs [Aperture cards]
001	050	1 - Aperture Cards	1912-1955	Fort Baker [FOBK]: Utilities, Communications, Infrastructure, Fire Control Station, Searchlight on Point Cavallo near Battery Yates [Aperture cards]
001	051	1 - Aperture Cards	1973	Fort Baker [FOBK] - Proposed 14,000-Man USARC with two 5-Bay Shops and Marine Maintenance Shop [Aperture cards]
001	052	1 - Aperture Cards	1970	Fort Baker [FOBK] - Horseshoe Cove: Dredging Survey Drawings [Aperture cards]

Box	Folder	Series	Date	Folder Title
001	053	1 - Aperture Cards	1968	Battery Cavallo - Fort Baker [FOBK]: Bldgs 664 665 [Aperture cards]
001	054	1 - Aperture Cards	no date	Battery Duncan - Fort Baker [FOBK]: Electric Wiring [Aperture cards]
001	055	1 - Aperture Cards	1934-1963	Battery Kirby - Fort Baker [FOBK] [Aperture cards]
001	056	1 - Aperture Cards	1915-1934	Battery Spencer - Fort Baker [FOBK]: Location of Signal Corps Apparatus, Electrical, Photograph [Aperture cards]
001	057	1 - Aperture Cards	1909-1934	Battery Yates - Fort Baker [FOBK]: Location of Signal Corps Apparatus, Electrical, Finder Station, Magazine Waterproofing [Aperture cards]
001	058	1 - Aperture Cards	1934-1940	Mines - Fort Baker [FOBK]: Mineloading Room, TNT & Detonator Magazines, Submarine Mine Wharf [Aperture cards]
001	059	1 - Aperture Cards	1907-1943	Fort Barry [FOBR]: Mobilization Bldg, Power Supply-Fire Control Station, Roads, Historical Records of Engineer Property-Bldgs 770 773 989 1352 1362 1363 1365, Power House, Battery Mendell/Wallace/Alexander [Aperture cards]
001	060	1 - Aperture Cards	1940-1963	Point Bonita / Bonita Point - Fort Barry [FOBR]: Signal Station, Topography, Location Plan [Aperture cards]
001	061	1 - Aperture Cards	1943-1963	Fort Barry [FOBR] SCR 296: Plans of vicinity, Topography, Historical Record of Engineer Property Bldg 1366 [Aperture cards]
001	062	1 - Aperture Cards	1942-1943	Battery #129 - Fort Barry [FOBR] / Fort Cronkhite [FOCR]: Construction, Fire Control Station, Utilities [Aperture cards]
001	063	1 - Aperture Cards	1907-1963	Battery Alexander - Fort Barry [FOBR]: Historical Record of Engineer Property Bldg 1356; Electrical; Utilities; Location of Apparatus; Plans including Batteries Mendell, Guthrie, O'Rourke [Aperture cards]
001	064	1 - Aperture Cards	1911-1952	Battery Mendell - Fort Barry [FOBR]: Electrical, Utilities, Historical Record of Engineer Property Bldgs 1358 1364 [Aperture cards]
001	065	1 - Aperture Cards	1905-1923	Battery O'Rourke - Fort Barry [FOBR]: Historical Record of Engineer Property Bldg 1351, Electrical [Aperture cards]
001	066	1 - Aperture Cards	1923-1963	Battery Rathbone and Battery McIndoe - Fort Barry [FOBR]: Electrical, Historical Record of Engineer Property Bldg 911 [Aperture cards]
001	067	1 - Aperture Cards	1923-1964	Battery Smith - Fort Barry [FOBR]: Historical Record of Engineer Property Bldg 1351 1354 1359 [Aperture cards]

Box	Folder	Series	Date	Folder Title
001	068	1 - Aperture Cards	1921-1964	Battery Wallace - Fort Barry [FOBR]: Historical Record of Engineer Property Bldg 982 985 999, Plans of battery, modifications, and vicinity [Aperture cards]
001	069	1 - Aperture Cards	1932-1967	Fort Cronkhite [FOCR]: Utilities, Fire Control Station, 16-inch Gun Emplacements Tennessee Point [Aperture cards]
001	070	1 - Aperture Cards	1937-1940	Battery Townsley - Fort Cronkhite [FOCR] [Aperture cards]
001	071	1 - Aperture Cards	1937-1938	Battery Townsley Reserve - Fort Cronkhite [FOCR] [Aperture cards]
001	072	1 - Aperture Cards	1938	PSR Rooms - Fort Cronkhite [FOCR] - Including at Battery Townsley [Aperture cards]
002	001	1 - Aperture Cards	1957-1970	Fort Funston [FOFU]: General Site Map, Real Estate History, Nike Site SF-59 (Disarmed), Military Reservation including Right-of-Way & FOFU Water Line Right-of-Way [Aperture cards]
002	002	1 - Aperture Cards	1930-1940	Fort Funston [FOFU] and Battery Davis [Aperture cards]
002	003	1 - Aperture Cards	1961	Fort Mason [FOMA] General Site Maps [Aperture cards]
002	004	1 - Aperture Cards	1961	Fort Mason [FOMA] General Site Map [Aperture cards]
002	005	1 - Aperture Cards	1978	Fort Mason [FOMA] - Preliminary Site Plan and Phasing Plan, Post Map [Aperture cards]
002	006	1 - Aperture Cards	1902-1919	Fort Miley [FOMI] [Aperture cards]
002	007	1 - Aperture Cards	1970	Fort Point [FOPO] U.S. Coast Guard Station: Site Plan, ACV [Air Cushion Vehicle] Facility-Vehicle Hangar Building [Aperture cards]
002	800	1 - Aperture Cards	1895-1971	Fort Point [FOPO] National Historic Site: Historical Photograph, Topographical Drawings & Boundary Line Survey Data, Plan for Future Improvement, Detail Site Map [NPS/DOI] [Aperture cards]
002	009	1 - Aperture Cards	1954	Fort Winfield Scott [Fort Point (FOPO)] - Fort Record Book [Aperture cards]
002	010	1 - Aperture Cards	1897-1944	Fort Point [FOPO] / Fort Winfield Scott / FOSC including Bldgs 54 1339 [Aperture cards]
002	011	1 - Aperture Cards	1924-1975	Battery Chamberlin - Fort Scott [FOSC] [Aperture cards]

Box	Folder	Series	Date	Folder Title
002	012	1 - Aperture Cards	1912-1913	Battery Cranston - Fort Scott [FOSC] [Aperture cards]
002	013	1 - Aperture Cards	1935	Battery Crosby - Fort Scott [FOSC] [Aperture cards]
002	014	1 - Aperture Cards	1909-1962	Battery Dynamite - Fort Scott [FOSC] [Aperture cards]
002	015	1 - Aperture Cards	1943-1959	Battery Dynamite and Fort Scott [FOSC] - Proposed Combined HECP-HDCP [Aperture cards]
002	016	1 - Aperture Cards	1905-1958	Battery Godfrey - Fort Scott [FOSC] [Aperture cards]
002	017	1 - Aperture Cards	no date	Battery Howe-Wagner - Fort Scott [FOSC] [Aperture cards]
002	018	1 - Aperture Cards	1908	Battery Lancaster - Fort Scott [FOSC] [Aperture cards]
002	019	1 - Aperture Cards	1908-1911	Battery Marcus Miller - Fort Scott [FOSC] [Aperture cards]
002	020	1 - Aperture Cards	no date	Battery McKinnon Stotsenberg - Fort Scott [FOSC] [Aperture cards]
002	021	1 - Aperture Cards	1905-1915	Battery Saffold - Fort Scott [FOSC] [Aperture cards]
002	022	1 - Aperture Cards	no date	Battery Sherwood - Fort Scott [FOSC] [Aperture cards]
002	023	1 - Aperture Cards	no date	Battery Slaughter - Fort Scott [FOSC] [Aperture cards]
002	024	1 - Aperture Cards	1912-1962	Mining Casemate - Fort Scott [FOSC]: Protection and Modification of Fort Scott [FOSC] Mining Casemate/Mine Casemate Baker's Beach [Baker Beach] [Aperture cards]
002	025	1 - Aperture Cards	1907-1908	Rob Hill Fort Scott [FOSC]: Switchboard Room, Fire Control Stations [Aperture cards]
002	026	1 - Aperture Cards	1889-1963	Fort Scott [FOSC] Switchboard - Rob Hill and Battery Wagner: Fire Control Switchboard [Aperture cards]
002	027	1 - Aperture Cards	1943-1973	Angel Island State Park: Topographical Maps, Contour Maps, Master Map, Quarantine Station [Aperture cards]
002	028	1 - Aperture Cards	1909-1954	Angel Island including Fort McDowell, SF-91 Nike Site, State Park, [Aperture cards]
002	029	1 - Aperture Cards	1967	Camp Parks [Parks Reserve Forces Training Area (PRFTA)] [Aperture cards]

Box	Folder	Series	Date	Folder Title
002	030	1 - Aperture Cards	1940-1943	Fire Control Stations - Presidio of San Francisco [PSF], Pillar Point, Milagra Knob, Devils Slide, Frank Valley, Fort Barry [FOBR], Fort Baker [FOBK], Fort Cronkhite [FOCR], Sutro Heights, Mussel Rock [Aperture cards]
002	031	1 - Aperture Cards	1973	Hamilton Air Force Base [HAFB] [Aperture cards]
002	032	1 - Aperture Cards	1969	Milagra Ridge Military Reservation: Sewer Lines, Topography, Real Estate, Harbor Defenses of San Francisco [Aperture cards]
002	033	1 - Aperture Cards	1970	United States Army Air Defense Sites - General Location Map - Bay Area [Nike Sites SF-93, SF-88, SF-87, SF-51, T-86, T-10, SF-31] [Aperture cards]
002	034	1 - Aperture Cards	1965	Air Defense Missile Site SF-08-09 San Pablo Ridge (Inactive) [Nike Site] [Aperture cards]
002	035	1 - Aperture Cards	1955	Air Defense Missile Site SF-25 Rocky Ridge (Inactive) [Nike Site] [Aperture cards]
002	036	1 - Aperture Cards	1970	Air Defense Missile Site SF-31 Lake Chabot (Active) [Nike Site] [Aperture cards]
002	037	1 - Aperture Cards	1943	Nike Site SF-51 Milagra: City of Pacifica, Battery 244 Milagra Ridge Military Reservation Construction Drawing [Aperture cards]
002	038	1 - Aperture Cards	1967-1970	Air Defense Missile Site SF-51C Sweeney Ridge, SF-51 Milagra Ridge Military Reservation, and SF-51A Administration Building Floor Plan (Inactive) [Nike Site] [Aperture cards]
002	039	1 - Aperture Cards	1965	Air Defense Missile Site SF-59L Fort Funston [FOFU] (Inactive) [Nike Site] [Aperture cards]
002	040	1 - Aperture Cards	1970	Air Defense Missile Site SF-87 Fort Cronkhite (FOCR) [Nike Site] [Aperture cards]
002	041	1 - Aperture Cards	1970	Air Defense Missile Site SF-88 Fort Barry (FOBR) General Site Plan and Proposed Location of Ready Building at SF-88L [Nike Site] [Aperture cards]
002	042	1 - Aperture Cards	1970	Air Defense Missile Site SF-93 San Pedro Point [Nike Site] [Aperture cards]
002	043	1 - Aperture Cards	1970	Air Defense Missile Site T-10 Elmira, Solano County [Nike Site] [Aperture cards]
002	044	1 - Aperture Cards	1970	Air Defense Missile Site T-86 Cement Hills (Inactive) [Nike Site] [Aperture cards]
002	045	1 - Aperture Cards	1964-1974	Oakland Army Base: Utilization Proposal, OAB Bldgs 590 & 640 Floor Plans, USAR Acquisition Proposals at OAB [Aperture cards]

Box	Folder	Series	Date	Folder Title
002	046	1 - Aperture Cards	1971-1973	United States Army Reserve Center [USARC] Maps and Data - California and Nevada; General California and Nevada Maps [Aperture cards]
002	047	1 - Aperture Cards	1958-1972	United States Army Reserve Center [USARC] Las Vegas [Aperture cards]
002	048	1 - Aperture Cards	1973	FORSCOM [United States Armed Forces Command] Headquarters Building Location Map and Telephone Numbers, Fort McPherson Georgia [Aperture cards]
002	049	1 - Aperture Cards	1966-1985	Miscellaneous Other Places: Fort Douglas, Utah; Salt Lake City Planning Proposals, Rio Vista Mobilization Form/Work Order for Building Modifications [Aperture cards]
002	050	1 - Aperture Cards	1958-1974	Miscellaneous Other Places: Solar-Powered Project Timonium, Maryland; USARC - Modesto, Reno, Chico; Armed Forces Reserve Center Las Vegas; Palo Alto VA [Veterans' Administration] Hospital [Aperture cards]
002	051	1 - Aperture Cards	1969-1974	Fort MacArthur [Aperture cards]
002	052	1 - Aperture Cards	1974	Camp Pendleton Marine Corps Base [Aperture cards]
002	053	1 - Aperture Cards	1970	Fort Douglas Real Estate [Aperture cards]
002	054	1 - Aperture Cards	1970	Hunter-Liggett Military Reservation [Aperture cards]
002	055	1 - Aperture Cards	1969	Fort Ord - Large Map [each aperture card is a section of a larger map] [Aperture cards]
002	056	1 - Aperture Cards	1978	Facilities Engineering TDA [Table of Distribution and Allowances] / Organizational Chart [Aperture cards]
002	057	1 - Aperture Cards	1970-1975	Admin: Goodbye Alice Mahder, PSF Staff Directory Cartoon, French Bidet, Gorilla Graphic "Thinking is Hard Work", Letter to Secretary of Defense RE Recomputation of Pay/Commissary/PX, Microfilm Test Cards [Aperture cards]
002	058	1 - Aperture Cards	1970-1972	PSF Directories: 92nd Members of Congress Senators & Representatives; Organizational Charts & Staff Directories - Directorate of Facilities Engineering, PSF, HHC 91st Division (Training) FOBK [Aperture cards]
002	059	1 - Aperture Cards	1970-1975	6USA [Sixth United States Army] & FORSCOM Staff Directories, Organizational Charts, and Areas of Responsibility; PSF Area of DFAE [Directorate of Facilities Engineering] Responsibility [Aperture cards]

Box	Folder	Series	Date	Folder Title
002	060	1 - Aperture Cards	1966-1970	Sixth United States Army County Map [Western United States] and Armed Forces Installations San Francisco Bay Area [Aperture cards]
002	061	1 - Aperture Cards	no date	Company "D" 339th Engineer Battalion (Const) Charts, Graphs, and Information [Aperture cards]
002	062	1 - Aperture Cards	1972	Signs and Graphics: "No Swimming or Wading-Sharks-By Order of Commanding Officer", "Off Limits Except Personnel & Guests of 51st Eng Det", "Presidio of San Francisco ABCA TEAL XVI-May 1972" [Aperture cards]
002	063	1 - Aperture Cards	1971	Certificate: Department of the Army Commendation Certificate for Robert E. Sherrill for high quality performance [Aperture cards]
002	064	1 - Aperture Cards	1906	Menus: Ninth Battery-Field Artillery-Presidio of San Francisco [PSF]-Thanksgiving Menu (November 1906), Thanksgiving Day Meal Rates poster (undated) [Aperture cards]
002	065	1 - Aperture Cards	no date	Colonel Powell's Cartoon of the Puba Bird - the Presidio of San Francisco [PSF] Public Affairs Office [PAO] Mascot [Aperture cards]
002	066	1 - Aperture Cards	1970	Project Renderings: Crissy Army Air Field [Crissy Field], PX [Post Exchange]/Main Exchange, Gymnasium Bldg 63, Renderings by Spink Corp., Unknown Buildings, Woodland High School [Aperture cards]
002	067	1 - Aperture Cards	1951-1970	Definitive Drawings Programming Guides: Parking Authorization, Motor Repair Shop, Post Office, Automotive Shop, Arts/Crafts Shop, Maint Dock-Hangar Small Aircraft, Wash Racks-Aircraft, ADPC [Aperture cards]
002	068	1 - Aperture Cards	no date	Construction Drawings: Survey and Alignment of Road in Front of PSF Bldg 1332, General's Residence [Aperture cards]
002	069	1 - Aperture Cards	1969-1973	Minor MCAR [Military Construction, Army Reserve] Plans - United States Army Reserve Centers [USARC] - Chico, Fresno, Mountain View, Reno, Rio Vista, Sacramento, San Pablo, Santa Cruz [Aperture cards]
002	070	1 - Aperture Cards	1957-1972	Presidio of San Francisco [PSF] Minor MCAR [Military Construction, Army Reserve]: Vehicle Exhaust System PSF Bldg T-979, Hospital Supply Site, Standard Fence/Chain Link Fencing [Aperture cards]
002	071	1 - Aperture Cards	no date	Fort Baker [FOBK] Minor MCAR [Military Construction, Army Reserve]: Proposed MEP and Shops - 91st Division FOBK Bldgs 513 514 515 [Aperture cards]

Box	Folder	Series	Date	Folder Title
002	072	1 - Aperture Cards	1969-1977	Detail Site Plans - Presidio of San Francisco [PSF] - Various Projects and Construction Sites [Dividers with indexes on front] [Aperture cards]
002	073	1 - Aperture Cards	1969-1973	Functional Layouts - Presidio of San Francisco [PSF] - Various Construction Projects and Buildings/Facilities [Dividers with indexes on front] [Aperture cards]
002	074	1 - Aperture Cards	1959-1962	C-1000 Modification and Addition to Storm Drainage System - Presidio of San Francisco [PSF] [Aperture cards]
002	075	1 - Aperture Cards	1964-1967	C-1001 Refrigerated Warehouse - Presidio of San Francisco [PSF] [Aperture cards]
002	076	1 - Aperture Cards	1965-1966	C-1002 100-Units Family Housing - Presidio of San Francisco [PSF] [Aperture cards]
002	077	1 - Aperture Cards	1965-1968	C-1003 ADP [Automatic Data Processing] and Communications Center - Presidio of San Francisco [PSF] [Aperture cards]
002	078	1 - Aperture Cards	1965-1969	C-1003A ADP [Automatic Data Processing] and Communications Center Air Condition Alterations - Presidio of San Francisco [PSF] [Aperture cards]
002	079	1 - Aperture Cards	1964-1965	C-1004 Sanitary Sewer System Addition - Presidio of San Francisco [PSF] [Aperture cards]
002	080	1 - Aperture Cards	1964-1965	C-1005 Storm Drain System Alterations (Addition) - Presidio of San Francisco [PSF] [Aperture cards]
002	081	1 - Aperture Cards	1953-1969	C-1006 Housing Additions & Improvements - PSF: Repairs to Damaged Stairwells Presidio Park Apartments, Repair and Improvement of Wherry Housing [PSF 1500 Area], Presidio Park Apartments [Aperture cards]
002	082	1 - Aperture Cards	1966-1969	C-1007 150 Units Family Housing - Presidio of San Francisco [PSF] [Aperture cards]
003	001	1 - Aperture Cards	1972-1973	C-1008 Electrical Distribution System Improvements - Presidio of San Francisco [PSF] FY-73 [Aperture cards]
003	002	1 - Aperture Cards	1954	C-1009 San Francisco Defense Area Control and Launching Areas - SF-89C and SF-89L - Presidio of San Francisco [PSF] (Bldgs 390 392 393) [Aperture cards]
003	003	1 - Aperture Cards	1965	C-1010 Oral Surgery Research Facility - Presidio of San Francisco [PSF] Bldg 668 [Aperture cards]
003	004	1 - Aperture Cards	1966-1967	C-1011 General Purpose Warehouse / Consolidated Supply Warehouse - Presidio of San Francisco [PSF] FY-67 [Aperture cards]

Box	Folder	Series	Date	Folder Title
003	005	1 - Aperture Cards	1970	C-1012 Storm Drainage System Modification and Extension - Presidio of San Francisco [PSF] [Aperture cards]
003	006	1 - Aperture Cards	1970	C-1013 Post Chapel Addition - Presidio of San Francisco [PSF] Bldg 45 [Aperture cards]
003	007	1 - Aperture Cards	1966-1967	C-1014 COSMOS [Centralization of Supply Management Operations] Facility - Presidio of San Francisco [PSF] Bldg 650 [Aperture cards]
003	800	1 - Aperture Cards	1967	C-1015 Exchange Cafeteria - Presidio of San Francisco [PSF] [Aperture cards]
003	009	1 - Aperture Cards	1968-1970	C-1016 102 Units Family Housing - Presidio of San Francisco [PSF] [Aperture cards]
003	010	1 - Aperture Cards	no date	C-1017 San Francisco National Cemetery Lawn Sprinkler System - Presidio of San Francisco [PSF] [Aperture cards]
003	011	1 - Aperture Cards	1966-1967	C-1018 100 Units Family Housing - Water Line and Housing Improvements - Presidio of San Francisco [PSF] [Aperture cards]
003	012	1 - Aperture Cards	1966-1974	C-1019 Addition to Officers' Open Mess / Officers' Club - Presidio of San Francisco [PSF] Bldg 50 [Aperture cards]
003	013	1 - Aperture Cards	1909	C-1021 Quarters for Two Company Officers [Aperture cards]
003	014	1 - Aperture Cards	1938	C-1022 Bakers and Cooks School and Barracks - Presidio of San Francisco [PSF] [Aperture cards]
003	015	1 - Aperture Cards	1950-1954	C-1023 ORC [Organized Reserve Corps] Armory - Presidio of San Francisco [PSF]: Correction of Floor Settlement, Modification of Armory 5-Unit [Aperture cards]
003	016	1 - Aperture Cards	1909	C-1024 Central Power Station in Old Battery Dynamite - Fort Winfield Scott [FOSC] - Presidio of San Francisco [PSF] [Aperture cards]
003	017	1 - Aperture Cards	1970-1971	C-1028 Post Chapel Addition - Presidio of San Francisco [PSF] Bldg 45 [Aperture cards]
003	018	1 - Aperture Cards	1951	C-1029 Rental Housing Development Project - Presidio of San Francisco [PSF] - Wherry Housing Original Construction [Aperture cards]
003	019	1 - Aperture Cards	1969-1970	C-1048 Rehabilitation of E.M. [Enlisted Men's] Barracks - Presidio of San Francisco [PSF] Bldgs 101 103 104 105 [Montgomery Street Barracks] and 1202 1204 1205 1206 1207 1208 1218 [Aperture cards]

Box	Folder	Series	Date	Folder Title
003	020	1 - Aperture Cards	1965	C-1050 Freeway Exit to Gorgas Avenue - Presidio of San Francisco [PSF] [Aperture cards]
003	021	1 - Aperture Cards	1970-1972	C-1055 Post Gymnasium - Presidio of San Francisco [PSF] [Aperture cards]
003	022	1 - Aperture Cards	1971-1973	C-1056 New PX [Post Exchange] (Main) - Presidio of San Francisco [PSF]: Plans and Photographs of Main Exchange Retail Store (Interior and Exterior) [Aperture cards]
003	023	1 - Aperture Cards	1969-1971	C-1057 San Francisco Dissolved Air Floatation Facility: Sewage Treatment, Baker Street Outfall; 22nd Ave & Lake Overflow Sewer Emergency [Aperture cards]
003	024	1 - Aperture Cards	1971-1973	C-1058 Enlisted Women's Barracks / WAC [Women's Army Corps] Barracks - State of California Plans - Presidio of San Francisco [PSF] [Aperture cards]
003	025	1 - Aperture Cards	1975-1977	C-1058 Enlisted Women's Barracks and Administration/Supply Building - Presidio of San Francisco [PSF] [Aperture cards]
003	026	1 - Aperture Cards	1975-1977	C-1058 MCA [Military Construction, Army] Enlisted Women's Barracks and Administration/Supply Building - Presidio of San Francisco [PSF] [Aperture cards]
003	027	1 - Aperture Cards	1970	C-1060 Rehabilitation of EM [Enlisted Men's] Barracks - Presidio of San Francisco [PSF] Bldgs 100 101 103 104 105 [Montgomery Street Barracks] and 1202 1203 1204 1205 1206 1207 1208 1217 1218 [Aperture cards]
003	028	1 - Aperture Cards	1973	C-1065 Relocation of Duplexes - Presidio of San Francisco [PSF] - State of California Project [Aperture cards]
003	029	1 - Aperture Cards	1973	C-1066 Clothing Sales Store - Presidio of San Francisco [PSF] - State of California Project [Aperture cards]
003	030	1 - Aperture Cards	1974	C-1067 Warehouse Addition to Main Store - Presidio of San Francisco [PSF] [Aperture cards]
003	031	1 - Aperture Cards	1976	C-1068 Motor Pool / Warehouse Building - Presidio of San Francisco [PSF] [Aperture cards]
003	032	1 - Aperture Cards	1975	C-1072 Doyle Drive Improvements - Presidio of San Francisco [PSF] [Aperture cards]
003	033	1 - Aperture Cards	1973-1974	C-1074 Recommended Standard Layout Non-Satellite Dining Facility; Presidio of San Francisco [PSF] Bldg 101-B Dining Facilities List; BB&A Standard Bachelor Enlisted Quarters FY-74 [Aperture cards]
003	034	1 - Aperture Cards	1933-1977	C-1083 Funston Avenue Extension & Golden Gate Bridge Low Viaduct - Presidio of San Francisco [PSF] [Aperture cards]

Box	Folder	Series	Date	Folder Title
003	035	1 - Aperture Cards	no date	C-1086 ECIP [Energy Conservation Investment Program] Family Housing Ceiling Insulation - Presidio of San Francisco [PSF] [Aperture cards]
003	036	1 - Aperture Cards	1976	C-1087 General Improvements to USPS [United States Postal Service] - Presidio of San Francisco [PSF] [Aperture cards]
003	037	1 - Aperture Cards	no date	C-1108 Renovation/Conversion of Presidio of San Francisco [PSF] Bldg 105 for Federal Emergency Management Agency [FEMA] [Aperture cards]
003	038	1 - Aperture Cards	1965-1969	C-2000 Letterman General Hospital [LGH] - Index and Volume 1 of 4, Sheets 1-21 [Aperture cards]
003	039	1 - Aperture Cards	1965	C-2000 Letterman General Hospital [LGH] - Volume 1 of 4, Sheets 22-141 - Floor Plans and Functional Layouts [Aperture cards]
004	001	1 - Aperture Cards	1965	C-2000 Letterman General Hospital [LGH] - Volume 2 of 4, Sheets 142-227 [Aperture cards]
004	002	1 - Aperture Cards	1965	C-2000 Letterman General Hospital [LGH] - Volume 3 of 4, Sheets 228-494 [Aperture cards]
004	003	1 - Aperture Cards	1965-1967	C-2000 Letterman General Hospital [LGH] - Volume 4 of 4, Sheets 495-708 and Floor Plans and 1/2 size drawings [Aperture cards]
004	004	1 - Aperture Cards	1968	C-2002 Letterman General Hospital [LGH] 550-Bed Hospital [Aperture cards]
004	005	1 - Aperture Cards	1971-1975	C-2010 WMIR [Western Medical Institute of Research] / LAIR [Letterman Army Institute of Research] - Presidio of San Francisco [PSF] [Aperture cards]
004	006	1 - Aperture Cards	1971-1975	C-2010 WMIR [Western Medical Institute of Research] / LAIR [Letterman Army Institute of Research] - Presidio of San Francisco [PSF] - As-Builts - Phase 1 [Aperture cards]
004	007	1 - Aperture Cards	1970	C-2010 WMIR [Western Medical Institute of Research] / LAIR [Letterman Army Institute of Research] - Presidio of San Francisco [PSF] - Phase 2 [Aperture cards]
005	001	1 - Aperture Cards	1972-1975	C-2010 WMIR [Western Medical Institute of Research] / LAIR [Letterman Army Institute of Research] - Presidio of San Francisco [PSF] - Phase 2 - As-Built Drawings [Aperture cards]
005	002	1 - Aperture Cards	1973-1978	C-2010 WMIR [Western Medical Institute of Research] / LAIR [Letterman Army Institute of Research] - Presidio of San Francisco [PSF] - Phase 3 - As-Builts and Shop Drawings [Aperture cards]
005	003	1 - Aperture Cards	no date	C-2012 LGH [Letterman General Hospital] Theater [Aperture cards]

Box	Folder	Series	Date	Folder Title
005	004	1 - Aperture Cards	1958-1959	C-4000 Fort Baker [FOBK] and Fort Barry [FOBR] Capehart Housing Units; Fort Baker [FOBK] 35 Capehart Housing Units; Fort Barry [FOBR] 63 Capehart Housing Units [Aperture cards]
005	005	1 - Aperture Cards	1944	C-4001 Fort Baker [FOBK] and Fort Barry [FOBR] Plan and Profile [Aperture cards]
005	006	1 - Aperture Cards	1961-1962	C-4002 Fort Baker [FOBK] Storm Sewer System Modifications [Aperture cards]
005	007	1 - Aperture Cards	1958-1960	C-4003 Offsite Facilities for 35 Capehart Housing Units Fort Baker [FOBK]; Offsite Facilities for 63 Capehart Housing Units Fort Barry [FOBR] [Aperture cards]
005	800	1 - Aperture Cards	1968	C-4005 Chlorine Building - Sausalito-Marin City Sanitary District [Aperture cards]
005	009	1 - Aperture Cards	1965-1966	C-5000 Sewage Disposal Facilities - San Francisco Defense Area - SF-87 Fort Cronkhite [FOCR] and SF-88 Fort Barry [FOBR] [Nike sites] [Aperture cards]
005	010	1 - Aperture Cards	1964-1965	C-5001 Fort Barry [FOBR] Battery Facilities - San Francisco Defense Area - SF-88 Fort Barry [FOBR] [Nike site] [Aperture cards]
005	011	1 - Aperture Cards	1964-1965	C-5002 Canine Equipment Storage Bldg-SF Defense Area-Sites SF-31L Lake Chabot, SF-51L Milagra Ridge, SF-87L FOCR, SF-88L FOBR, SF-93L San Rafael, T-10L Elmira/Travis AFB, T-86L Cement Hills [Nike site] [Aperture cards]
005	012	1 - Aperture Cards	1957	C-5003 SF-83R Fort Barry [FOBR] - San Francisco Defense Area - Platform Antennae AN/TPS [Aperture cards]
005	013	1 - Aperture Cards	1953-1954	C-5004 Fort Barry [FOBR] Topography - Vicinity of Battery O'Rourke and Battery Alexander [Aperture cards]
005	014	1 - Aperture Cards	1958	C-5005 SF-88L Nike Battery - Fort Barry [FOBR] - San Francisco Defense Area [Nike site] - As-Builts Topography of Launcher Area [Aperture cards]
005	015	1 - Aperture Cards	1958	C-5006 SF-88L Fort Barry [FOBR] - San Francisco Defense Area [Nike site] - Site Plan [Aperture cards]
005	016	1 - Aperture Cards	1958-1960	C-5007 SF-88L Emergency Power Service - Fort Barry [FOBR] - San Francisco Defense Area [Nike site] [Aperture cards]
005	017	1 - Aperture Cards	1956-1957	C-5008 Erosion Control - San Francisco Defense Area - SF-87C / SF-87L [FOCR], SF-88C / SF-88L [FOBR] [Nike site] [Aperture cards]
005	018	1 - Aperture Cards	1959	C-5009 SF-88L Launcher Area Erosion Control - Fort Barry [FOBR] - San Francisco Defense Area [Nike site] [Aperture cards]

Box	Folder	Series	Date	Folder Title
005	019	1 - Aperture Cards	1953-1954	C-5010 SF-88L Launchers, Underground Missile Storage Structure, Generator Bldg, Acid Storage Shed - Fort Barry [FOBR] - San Francisco Defense Area [Nike site] [Aperture cards]
005	020	1 - Aperture Cards	1957-1960	C-5011 SF-88L Modifications and Improvements to Launcher Area, Underground Missile Storage Structure, Canine Kennels, Sentry Box/Bldg - Fort Barry [FOBR] - San Francisco Defense Area [Nike site] [Aperture cards]
005	021	1 - Aperture Cards	1958-1959	C-5012 SF-88C and SF-88L Launcher Area - Modifications to Bldg 962 Ready Building - Fort Barry [FOBR] - San Francisco Defense Area [Nike site] [Aperture cards]
005	022	1 - Aperture Cards	1958-1959	C-5013 SF-88L Launcher Area, Warheading Building - Fort Barry [FOBR] - San Francisco Defense Area [Nike site] [Aperture cards]
005	023	1 - Aperture Cards	1957	C-5014 SF-88C Launcher Area Topography - San Francisco Defense Area [Nike site] [Aperture cards]
005	024	1 - Aperture Cards	1958-1959	C-5015 SF-88C Launcher Area and Generator Building - San Francisco Defense Area [Nike site] [Aperture cards]
005	025	1 - Aperture Cards	1957	C-5016 SF-88C and SF-88L Launcher Area and Combination Athletic Court - Fort Cronkhite [FOCR] - San Francisco Defense Area [Nike site] [Aperture cards]
005	026	1 - Aperture Cards	1958-1959	C-5017 SF-88C and SF-88L - Nike Site Improvement - Roads and Erosion Control - Fort Cronkhite [FOCR] - San Francisco Defense Area [Nike site] [Aperture cards]
005	027	1 - Aperture Cards	1956-1957	C-5018 SF-88C and SF-88L Launcher Area Erosion Control - Fort Cronkhite [FOCR] - San Francisco Defense Area [Nike site] [Aperture cards]
005	028	1 - Aperture Cards	1961	C-5019 SF-88C Launcher Area - Battery Data Link Facilities / FUIF Facilities - San Francisco Defense Area [Nike site] [Aperture cards]
006	001	1 - Aperture Cards	1954	C-5020 SF-88C and SF-88L Launcher Area, Control Access Road, Ready Room - Fort Cronkhite [FOCR] - San Francisco Defense Area [Nike site] [Aperture cards]
006	002	1 - Aperture Cards	1955	C-5021 SF-88C and SF-88L Launcher Area Perimeter Fencing Plan - Fort Cronkhite [FOCR] - San Francisco Defense Area [Nike site] [Aperture cards]
006	003	1 - Aperture Cards	1956	C-5022 SF-88C Launcher Area Revised Control Area - San Francisco Defense Area [Nike site] [Aperture cards]
006	004	1 - Aperture Cards	1956-1957	C-5023 SF-88C Launcher Area Revised Control Area - San Francisco Defense Area [Nike site] [Aperture cards]

Box	Folder	Series	Date	Folder Title
006	005	1 - Aperture Cards	1958-1959	C-5024 SF-88 Nike Site Improvement - Launcher Area Structures and Utilities - Fort Cronkhite [FOCR] - San Francisco Defense Area [Nike site] [Aperture cards]
006	006	1 - Aperture Cards	1958-1959	C-5025 SF-88C Nike Site Improvement - Launcher Area Latrine Addition to Existing Ready Building - Fort Cronkhite [FOCR] - San Francisco Defense Area [Nike site] [Aperture cards]
006	007	1 - Aperture Cards	1958-1959	C-5026 SF-88L Nike Site Improvement - Launcher Area Operations Room Addition to Generator Building - Fort Cronkhite [FOCR] - San Francisco Defense Area [Nike site] [Aperture cards]
006	800	1 - Aperture Cards	1960-1962	C-5027 SF-88C Launcher Area - Improved Nike-Hercules with HIPAR - San Francisco Defense Area [Nike site] [Aperture cards]
006	009	1 - Aperture Cards	1964-1965	C-5028 SF-88L Launcher Area - Underground Magazine - Stairwells, Electrical Plan, Doors and Handrail Details - Fort Cronkhite [FOCR] - San Francisco Defense Area [Nike site] [Aperture cards]
006	010	1 - Aperture Cards	1952-1953	C-5029 SF-88C Launcher Area - List of Drawings, Vicinity Map, Plot Plan, Tactical Facilities - Fort Cronkhite - San Francisco Defense Area [Nike site] [Aperture cards]
006	011	1 - Aperture Cards	1960-1961	C-5030 Fort Baker [FOBK] and Fort Barry [FOBR] Sewage Treatment Plant & Sewerage Improvements; Battery Mendell Area Sewerage Improvements [Aperture cards]
006	012	1 - Aperture Cards	1962	C-5031 SF-88C Launcher Area - Alteration to HIPAR Facilities - San Francisco Defense Area [Nike site] [Aperture cards]
006	013	1 - Aperture Cards	1958	C-5032 SF-88L Fort Barry [FOBR] Plan and Profile - Proposed Power Line from FOBK to FOBR & FOCR - San Francisco Defense Area [Nike site] [Aperture cards]
006	014	1 - Aperture Cards	1958	C-5033 SF-88L Fort Barry [FOBR] - Proposed Cable Alignment West Launcher to Mendell Barracks - San Francisco Defense Area [Nike site] [Aperture cards]
006	015	1 - Aperture Cards	1958	C-5034 SF-88L Fort Barry [FOBR] - Proposed Cable Alignment & Power Line West Launcher to Mendell Barracks - San Francisco Defense Area [Nike site] [Aperture cards]
006	016	1 - Aperture Cards	1958	C-5035 SF-88L Fort Barry [FOBR] - Proposed Power Line from FOBK to FOBR & FOCR - San Francisco Defense Area [Nike site] [Aperture cards]
006	017	1 - Aperture Cards	1959	C-5036 Fort Barry [FOBR] Plan and Profile - Existing Sewer Facilities [Aperture cards]

Box	Folder	Series	Date	Folder Title
006	018	1 - Aperture Cards	1954-1955	C-5037 SF-88C and SF-88L Launcher Area - San Francisco Defense Area [Nike site] [Aperture cards]
006	019	1 - Aperture Cards	1957	C-5038 SF-88 Fort Cronkhite [FOCR] - Proposed Athletic Court in Cantonment Area - San Francisco Defense Area [Nike site] [Aperture cards]
006	020	1 - Aperture Cards	1958	C-5039 SF-88C Fort Cronkhite [FOCR] - Topography Adjacent to Ready Room - San Francisco Defense Area [Nike site] [Aperture cards]
006	021	1 - Aperture Cards	1942-1944	C-5048 Fort Barry [FOBR] Battery Construction No. 129 - Plotting and Switchboard Structure - Harbor Defenses of San Francisco [Aperture cards]
006	022	1 - Aperture Cards	1960	C-5050 SF-88C Fort Cronkhite [FOCR] - Topography for HIPAR System - San Francisco Defense Area [Nike site] [Aperture cards]
006	023	1 - Aperture Cards	1956	C-5051 SF-88C Fort Cronkhite [FOCR] - Access Road Improvements - San Francisco Defense Area [Nike site] [Aperture cards]
006	024	1 - Aperture Cards	1956	C-5052 SF-88L Fort Cronkhite [FOCR] - Erosion Control - Launcher Area, Control Area, Control Access Road - San Francisco Defense Area [Nike site] [Aperture cards]
006	025	1 - Aperture Cards	1970	C-5053 Fort Barry [FOBR] Water Line Relocation and Fencing in Debris Disposal Area [Aperture cards]
006	026	1 - Aperture Cards	1957-1964	C-6000 SF-51 [Milagra Ridge & Sweeney Ridge], SF-87, and SF-88L Launcher Area [FOBR FOCR] - Generator Building - San Francisco Defense Area [Nike site]; Triangulation Diagram San Francisco Bay Area [Aperture cards]
006	027	1 - Aperture Cards	1956-1964	C-6001 Ready Buildings - SF-87L Fort Cronkhite [FOCR], SF-93L San Rafael - San Francisco Defense Area [Nike site] [Aperture cards]
006	028	1 - Aperture Cards	1964-1966	C-6002 SF-87L Fort Cronkhite [FOCR] Battery Facilities - San Francisco Defense Area [Nike site] [Aperture cards]
006	029	1 - Aperture Cards	1965-1966	C-6051 SF-87 Fort Cronkhite [FOCR] and SF-88 Fort Barry [FOBR] Sewage Disposal Facilities - San Francisco Defense Area [Nike site] [Aperture cards]
006	030	1 - Aperture Cards	1954-1968	C-7401 SF-51 and SF-51L Sweeney Ridge and Milagra Ridge - Site Plan, Launching Area, Barracks Area - San Francisco Defense Area [Nike site] [Aperture cards]
006	031	1 - Aperture Cards	1958-1959	C-7402 SF-51C Sweeney Ridge - Modification and Improvement to Control Area - San Francisco Defense Area [Nike site] [Aperture cards]
006	032	1 - Aperture Cards	1957-1959	C-7404 SF-51C Sweeney Ridge and SF-51L Milagra Ridge - Combination Athletic Court - San Francisco Defense Area [Nike site] [Aperture cards]

Box	Folder	Series	Date	Folder Title
006	033	1 - Aperture Cards	1957-1958	C-7405 SF-51C Sweeney Ridge and SF-51L Milagra Ridge - Nike Site Improvement Roads and Erosion Control - San Francisco Defense Area [Nike site] [Aperture cards]
006	034	1 - Aperture Cards	1958-1959	C-7406 SF-51C Sweeney Ridge and SF-51L Milagra Ridge - Nike Site Improvement Roads and Erosion Control - San Francisco Defense Area [Nike site] [Aperture cards]
006	035	1 - Aperture Cards	1956-1957	C-7407 SF-51C Sweeney Ridge and SF-51L Milagra Ridge - Nike Site Improvement Erosion Control - San Francisco Defense Area [Nike site] [Aperture cards]
006	036	1 - Aperture Cards	1957	C-7408 SF-51 Milagra Ridge - Platform Antenna AN/TPS - San Francisco Defense Area [Nike site] [Aperture cards]
006	037	1 - Aperture Cards	1954	C-7410 SF-51C Sweeney Ridge - Location and Site Plans - San Francisco Defense Area [Nike site] [Aperture cards]
006	038	1 - Aperture Cards	1954	C-7411 SF-51L Milagra Ridge - Launcher Area - San Francisco Defense Area [Nike site] [Aperture cards]
006	039	1 - Aperture Cards	1954	C-7412 SF-51C Sweeney Ridge and SF-51L Milagra Ridge - Cantonment Area - San Francisco Defense Area [Nike site] [Aperture cards]
006	040	1 - Aperture Cards	1956-1957	C-7413 SF-51C Sweeney Ridge and SF-51L Milagra Ridge - Site Plans - San Francisco Defense Area [Nike site] [Aperture cards]
006	041	1 - Aperture Cards	1958	C-7414 SF-51C Sweeney Ridge - Ready Building - San Francisco Defense Area [Nike site] [Aperture cards]
006	042	1 - Aperture Cards	1958-1959	C-7415 SF-51 Milagra Ridge - Nike Site Improvement Launcher Area & Control Area - San Francisco Defense Area [Nike site] [Aperture cards]
006	043	1 - Aperture Cards	1958-1960	C-7417 SF-51L Milagra Ridge - Launcher Area, Site Plan for Canine Kennels, Paving & Drainage Plan, Utility Plan, Photograph - San Francisco Defense Area [Nike site] [Aperture cards]
006	044	1 - Aperture Cards	1961	C-7420 SF-51C Sweeney Ridge - Control Area Site Plan, Improved Nike-Hercules with HIPAR - San Francisco Defense Area [Nike site] [Aperture cards]
006	045	1 - Aperture Cards	1964	C-7423 SF-51L Milagra Ridge - Ready Building - San Francisco Defense Area [Nike site] [Aperture cards]
006	046	1 - Aperture Cards	1954-1969	C-7425 SF-51C Sweeney Ridge and SF-51L Milagra Ridge - Topography, Topography for Clutter Fences - San Francisco Defense Area [Nike site] [Aperture cards]

Box	Folder	Series	Date	Folder Title
006	047	1 - Aperture Cards	1954	C-7427 SF-51C Sweeney Ridge and SF-51L Milagra Ridge - Cantonment Area, Administration & Supply Building, Barracks BOQ [Bachelor Officers' Quarters] Building - San Francisco Defense Area [Nike site] [Aperture cards]
006	048	1 - Aperture Cards	1964	C-7715 SF-93C San Rafael - ABAR Facilities - 17' High ABAR Tower, Equipment Building, Heating and Air Conditioning - San Francisco Defense Area [Nike site] [Aperture cards]
006	049	1 - Aperture Cards	1975-1976	Master Plan of Presidio of San Francisco [PSF] - Basic Information Maps - Current Basic Maps - PSF 1"=400' and 1"=100', LGH, BBC 1"=400' and 1"=100' - E-100 through E-125 [2 sets] [Aperture cards]
006	050	1 - Aperture Cards	1974-1980	Master Plan of Presidio of San Francisco [PSF] - Basic Information Maps - 1" = 400' - E-102 through E-124 [Aperture cards]
006	051	1 - Aperture Cards	1970	Master Plan of Presidio of San Francisco [PSF] - Basic Information Map - Tree Cover [Aperture cards]
006	052	1 - Aperture Cards	1969-1975	Master Plan of Presidio of San Francisco [PSF] - Basic Information Maps - 1" = 400', 2/3 size, Index, June 8, 1971 on 1/2 size - E-102 through E-124 [Aperture cards]
006	053	1 - Aperture Cards	1961-1970	Master Plan of Presidio of San Francisco [PSF] - Basic Information Maps - Sectionals and Site Plans - 1" = 100' [Aperture cards]
006	054	1 - Aperture Cards	1971	Master Plan of Presidio of San Francisco [PSF] - Basic Information Maps - Telephone Maps [Aperture cards]
006	055	1 - Aperture Cards	1970	Master Plan of Presidio of San Francisco [PSF] - Basic Information Maps - Electric Maps [Aperture cards]
006	056	1 - Aperture Cards	1970	Master Plan of Presidio of San Francisco [PSF] - Basic Information Maps - Sanitary Sewer Maps [Aperture cards]
006	057	1 - Aperture Cards	1970	Master Plan of Presidio of San Francisco [PSF] - Basic Information Maps - Storm Drainage Maps [Aperture cards]
006	058	1 - Aperture Cards	1970	Master Plan of Presidio of San Francisco [PSF] - Basic Information Maps - Fire Alarm and Television [TV] Cable Maps [Aperture cards]
006	059	1 - Aperture Cards	1970	Master Plan of Presidio of San Francisco [PSF] - Basic Information Maps - Gas Maps [Aperture cards]
006	060	1 - Aperture Cards	1970-1971	Master Plan of Presidio of San Francisco [PSF] - Basic Information Maps - Water Maps [Aperture cards]

Box	Folder	Series	Date	Folder Title
006	061	1 - Aperture Cards	1970	Master Plan of Presidio of San Francisco [PSF] - Basic Information Maps - Street Lighting Maps [Aperture cards]
006	062	1 - Aperture Cards	1970	Master Plan of Presidio of San Francisco [PSF] - Basic Information Maps - Heating Steam, Compressed Air, and Pneumatic Air Maps [Aperture cards]
006	063	1 - Aperture Cards	1970	Master Plan of Presidio of San Francisco [PSF] - Basic Information Maps - Burglar Alarm and Air Raid Siren Maps [Aperture cards]
006	064	1 - Aperture Cards	1970	Master Plan of Presidio of San Francisco [PSF] - Basic Information Maps - Liquid Fuel Maps [Aperture cards]
006	065	1 - Aperture Cards	1971	Master Plan of Presidio of San Francisco [PSF] - Basic Information Maps - Air Photos [Orthophotographs] 1" = 100', 1"=100' reduced to 1"=200' [Aperture cards]
006	066	1 - Aperture Cards	no date	Master Plan of Presidio of San Francisco [PSF] - Basic Information Maps - Parking Maps [Aperture cards]
006	067	1 - Aperture Cards	1970-1972	Master Plan of Presidio of San Francisco [PSF] - LGH [Letterman General Hospital] Annex [Aperture cards]
006	068	1 - Aperture Cards	1970-1971	Master Plan of BBC [Fort Baker (FOBK), Fort Barry (FOBR), Fort Cronkhite (FOCR)] - Basic Information Maps - Vicinity Maps and Key Maps [Aperture cards]
006	069	1 - Aperture Cards	1970	Master Plan of BBC [Fort Baker (FOBK), Fort Barry (FOBR), Fort Cronkhite (FOCR)] - Basic Information Maps - BBC [Fort Baker (FOBK), Fort Barry (FOBR), Fort Cronkhite (FOCR)] - Regional and Key Map [Aperture cards]
006	070	1 - Aperture Cards	1970	Master Plan of BBC [Fort Baker (FOBK), Fort Barry (FOBR), Fort Cronkhite (FOCR)] - Basic Information Maps - Fort Baker [FOBK] 1" = 400' [Aperture cards]
006	071	1 - Aperture Cards	1970	Master Plan of BBC [Fort Baker (FOBK), Fort Barry (FOBR), Fort Cronkhite (FOCR)] - Basic Information Maps - Fort Cronkhite [FOCR] 1" = 400' [Aperture cards]
006	072	1 - Aperture Cards	1971	Master Plan of BBC [Fort Baker (FOBK), Fort Barry (FOBR), Fort Cronkhite (FOCR)] - Basic Information Maps - Title Sheet [Aperture cards]
006	073	1 - Aperture Cards	1971	Master Plan of BBC [Fort Baker (FOBK), Fort Barry (FOBR), Fort Cronkhite (FOCR)] - Basic Information Maps - Table of Contents [Divider with index on front] [Aperture cards]
006	074	1 - Aperture Cards	1971	Master Plan of BBC [Fort Baker (FOBK), Fort Barry (FOBR), Fort Cronkhite (FOCR)] - Basic Information Maps - E-402 BBC Regional Base Map [Aperture cards]

Box	Folder	Series	Date	Folder Title
006	075	1 - Aperture Cards	1971	Master Plan of BBC [Fort Baker (FOBK), Fort Barry (FOBR), Fort Cronkhite (FOCR)] - Basic Information Maps - E-403 BBC Key Map [Aperture cards]
006	076	1 - Aperture Cards	1968-1970	Master Plan of BBC [Fort Baker (FOBK), Fort Barry (FOBR), Fort Cronkhite (FOCR)] - Basic Information Maps - E-404 and E-405 BBC Contour Maps [Aperture cards]
006	077	1 - Aperture Cards	1971	Master Plan of BBC [Fort Baker (FOBK), Fort Barry (FOBR), Fort Cronkhite (FOCR)] - Basic Information Maps - E-406 BBC Real Estate [Aperture cards]
006	078	1 - Aperture Cards	1971	Master Plan of BBC [Fort Baker (FOBK), Fort Barry (FOBR), Fort Cronkhite (FOCR)] - Basic Information Maps - E-407 BBC Land Use [Aperture cards]
006	079	1 - Aperture Cards	1971	Master Plan of BBC [Fort Baker (FOBK), Fort Barry (FOBR), Fort Cronkhite (FOCR)] - Basic Information Maps - E-409 FOBK Road Map [Aperture cards]
006	080	1 - Aperture Cards	1971	Master Plan of BBC [Fort Baker (FOBK), Fort Barry (FOBR), Fort Cronkhite (FOCR)] - Basic Information Maps - E-410 FOBK Water [Aperture cards]
006	081	1 - Aperture Cards	1971	Master Plan of BBC [Fort Baker (FOBK), Fort Barry (FOBR), Fort Cronkhite (FOCR)] - Basic Information Maps - E-411 FOBK Sanitary Sewer [Aperture cards]
006	082	1 - Aperture Cards	1971	Master Plan of BBC [Fort Baker (FOBK), Fort Barry (FOBR), Fort Cronkhite (FOCR)] - Basic Information Maps - E-412 FOBK Gas [Aperture cards]
006	083	1 - Aperture Cards	1971	Master Plan of BBC [Fort Baker (FOBK), Fort Barry (FOBR), Fort Cronkhite (FOCR)] - Basic Information Maps - E-413 FOBK Liquid Fuel [Aperture cards]
006	084	1 - Aperture Cards	1971	Master Plan of BBC [Fort Baker (FOBK), Fort Barry (FOBR), Fort Cronkhite (FOCR)] - Basic Information Maps - E-414 FOBK Electrical [Aperture cards]
006	085	1 - Aperture Cards	1971	Master Plan of BBC [Fort Baker (FOBK), Fort Barry (FOBR), Fort Cronkhite (FOCR)] - Basic Information Maps - E-415 FOBK Street Lighting [Aperture cards]
006	086	1 - Aperture Cards	1971	Master Plan of BBC [Fort Baker (FOBK), Fort Barry (FOBR), Fort Cronkhite (FOCR)] - Basic Information Maps - E-416 FOBK Telephone [Aperture cards]
006	087	1 - Aperture Cards	1971	Master Plan of BBC [Fort Baker (FOBK), Fort Barry (FOBR), Fort Cronkhite (FOCR)] - Basic Information Maps - E-417 FOBK Fire Alarm and Air Raid Siren [Aperture cards]
006	088	1 - Aperture Cards	1971	Master Plan of BBC [Fort Baker (FOBK), Fort Barry (FOBR), Fort Cronkhite (FOCR)] - Basic Information Maps - E-418 FOBK Storage Drainage [Aperture cards]
006	089	1 - Aperture Cards	1971	Master Plan of BBC [Fort Baker (FOBK), Fort Barry (FOBR), Fort Cronkhite (FOCR)] - Basic Information Maps - E-419 FOBK Tree Cover [Aperture cards]

Box	Folder	Series	Date	Folder Title
006	090	1 - Aperture Cards	1971	Master Plan of BBC [Fort Baker (FOBK), Fort Barry (FOBR), Fort Cronkhite (FOCR)] - Basic Information Maps - E-506 FOBR Real Estate [Aperture cards]
006	091	1 - Aperture Cards	1971	Master Plan of BBC [Fort Baker (FOBK), Fort Barry (FOBR), Fort Cronkhite (FOCR)] - Basic Information Maps - E-507 FOBR Land Use [Aperture cards]
006	092	1 - Aperture Cards	1971	Master Plan of BBC [Fort Baker (FOBK), Fort Barry (FOBR), Fort Cronkhite (FOCR)] - Basic Information Maps - E-508 FOBR Site Map [Aperture cards]
006	093	1 - Aperture Cards	1971	Master Plan of BBC [Fort Baker (FOBK), Fort Barry (FOBR), Fort Cronkhite (FOCR)] - Basic Information Maps - E-509 FOBR Road [Aperture cards]
006	094	1 - Aperture Cards	1971	Master Plan of BBC [Fort Baker (FOBK), Fort Barry (FOBR), Fort Cronkhite (FOCR)] - Basic Information Maps - E-510 FOBR Water [Aperture cards]
006	095	1 - Aperture Cards	1971	Master Plan of BBC [Fort Baker (FOBK), Fort Barry (FOBR), Fort Cronkhite (FOCR)] - Basic Information Maps - E-511 FOBR Sanitary Sewer [Aperture cards]
006	096	1 - Aperture Cards	1971	Master Plan of BBC [Fort Baker (FOBK), Fort Barry (FOBR), Fort Cronkhite (FOCR)] - Basic Information Maps - E-512 FOBR Gas [Aperture cards]
006	097	1 - Aperture Cards	1971	Master Plan of BBC [Fort Baker (FOBK), Fort Barry (FOBR), Fort Cronkhite (FOCR)] - Basic Information Maps - E-513 FOBR Liquid Fuel [Aperture cards]
006	098	1 - Aperture Cards	1971	Master Plan of BBC [Fort Baker (FOBK), Fort Barry (FOBR), Fort Cronkhite (FOCR)] - Basic Information Maps - E-514 FOBR Electrical [Aperture cards]
006	099	1 - Aperture Cards	1971	Master Plan of BBC [Fort Baker (FOBK), Fort Barry (FOBR), Fort Cronkhite (FOCR)] - Basic Information Maps - E-515 FOBR Street Lighting [Aperture cards]
006	100	1 - Aperture Cards	1971	Master Plan of BBC [Fort Baker (FOBK), Fort Barry (FOBR), Fort Cronkhite (FOCR)] - Basic Information Maps - E-516 FOBR Telephone [Aperture cards]
006	101	1 - Aperture Cards	1971	Master Plan of BBC [Fort Baker (FOBK), Fort Barry (FOBR), Fort Cronkhite (FOCR)] - Basic Information Maps - E-517 FOBR Fire Alarm and Air Raid Siren [Aperture cards]
006	102	1 - Aperture Cards	1971	Master Plan of BBC [Fort Baker (FOBK), Fort Barry (FOBR), Fort Cronkhite (FOCR)] - Basic Information Maps - E-518 FOBR Storm Drainage [Aperture cards]
006	103	1 - Aperture Cards	1971	Master Plan of BBC [Fort Baker (FOBK), Fort Barry (FOBR), Fort Cronkhite (FOCR)] - Basic Information Maps - E-519 FOBR Tree Cover [Aperture cards]
006	104	1 - Aperture Cards	1971	Master Plan of BBC [Fort Baker (FOBK), Fort Barry (FOBR), Fort Cronkhite (FOCR)] - Basic Information Maps - E-606 FOCR Real Estate [Aperture cards]

Box	Folder	Series	Date	Folder Title
006	105	1 - Aperture Cards	1971	Master Plan of BBC [Fort Baker (FOBK), Fort Barry (FOBR), Fort Cronkhite (FOCR)] - Basic Information Maps - E-607 FOCR Land Use [Aperture cards]
006	106	1 - Aperture Cards	1971	Master Plan of BBC [Fort Baker (FOBK), Fort Barry (FOBR), Fort Cronkhite (FOCR)] - Basic Information Maps - E-608 FOCR Site [Aperture cards]
006	107	1 - Aperture Cards	1971	Master Plan of BBC [Fort Baker (FOBK), Fort Barry (FOBR), Fort Cronkhite (FOCR)] - Basic Information Maps - E-609 FOCR Road [Aperture cards]
006	108	1 - Aperture Cards	1971	Master Plan of BBC [Fort Baker (FOBK), Fort Barry (FOBR), Fort Cronkhite (FOCR)] - Basic Information Maps - E-610 FOCR Water [Aperture cards]
006	109	1 - Aperture Cards	1971	Master Plan of BBC [Fort Baker (FOBK), Fort Barry (FOBR), Fort Cronkhite (FOCR)] - Basic Information Maps - E-611 FOCR Sewer [Aperture cards]
006	110	1 - Aperture Cards	1971	Master Plan of BBC [Fort Baker (FOBK), Fort Barry (FOBR), Fort Cronkhite (FOCR)] - Basic Information Maps - E-612 FOCR Gas [Aperture cards]
006	111	1 - Aperture Cards	1971	Master Plan of BBC [Fort Baker (FOBK), Fort Barry (FOBR), Fort Cronkhite (FOCR)] - Basic Information Maps - E-614 FOCR Electrical [Aperture cards]
006	112	1 - Aperture Cards	1971	Master Plan of BBC [Fort Baker (FOBK), Fort Barry (FOBR), Fort Cronkhite (FOCR)] - Basic Information Maps - E-615 FOCR Street Lighting [Aperture cards]
006	113	1 - Aperture Cards	1971	Master Plan of BBC [Fort Baker (FOBK), Fort Barry (FOBR), Fort Cronkhite (FOCR)] - Basic Information Maps - E-616 FOCR Telephone [Aperture cards]
006	114	1 - Aperture Cards	1971	Master Plan of BBC [Fort Baker (FOBK), Fort Barry (FOBR), Fort Cronkhite (FOCR)] - Basic Information Maps - E-617 FOCR Fire Alarm [Aperture cards]
006	115	1 - Aperture Cards	1971	Master Plan of BBC [Fort Baker (FOBK), Fort Barry (FOBR), Fort Cronkhite (FOCR)] - Basic Information Maps - E-618 FOCR Storm Drainage [Aperture cards]
006	116	1 - Aperture Cards	1971	Master Plan of BBC [Fort Baker (FOBK), Fort Barry (FOBR), Fort Cronkhite (FOCR)] - Basic Information Maps - E-619 FOCR Tree Cover [Aperture cards]
006	117	1 - Aperture Cards	no date	Master Plan of BBC [Fort Baker (FOBK), Fort Barry (FOBR), Fort Cronkhite (FOCR)] - Basic Information Maps - Sectionals and General Site Maps - Preliminary [Aperture cards]
006	118	1 - Aperture Cards	1960-1975	BBC [Fort Baker (FOBK), Fort Barry (FOBR), Fort Cronkhite (FOCR)] - Basic Information Maps, General Site Maps, Proposed Sewage Treatment Plant FOBR [Aperture cards]

Box	Folder	Series	Date	Folder Title
006	119	1 - Aperture Cards	1971	Master Plan of Presidio of San Francisco [PSF] - Future Development Plans - Title Page [Aperture cards]
006	120	1 - Aperture Cards	1971	Master Plan of Presidio of San Francisco [PSF] - Future Development Plans - Table of Contents [Aperture cards]
006	121	1 - Aperture Cards	1971	Master Plan of Presidio of San Francisco [PSF] - Future Development Plans - F-101 Regional Plan [Aperture cards]
006	122	1 - Aperture Cards	1971	Master Plan of Presidio of San Francisco [PSF] - Future Development Plans - F-102 Real Estate [Aperture cards]
006	123	1 - Aperture Cards	1971	Master Plan of Presidio of San Francisco [PSF] - Future Development Plans - F-103 Land Use Reservation Plan [Aperture cards]
006	124	1 - Aperture Cards	1971	Master Plan of Presidio of San Francisco [PSF] - Future Development Plans - F-104 Training Facility and Danger Areas [Aperture cards]
006	125	1 - Aperture Cards	1969-1976	Master Plan of Presidio of San Francisco [PSF] - Future Development Plans - F-105 Site Plan [Aperture cards]
006	126	1 - Aperture Cards	1971-1974	Master Plan of Presidio of San Francisco [PSF] - Future Development Plans - F-106 Airfield Plan - Crissy Army Air Field [Crissy Field] / Helipad [Aperture cards]
006	127	1 - Aperture Cards	1971	Master Plan of Presidio of San Francisco [PSF] - Future Development Plans - F-107 Road and Railroad Plan [Aperture cards]
006	128	1 - Aperture Cards	1971	Master Plan of Presidio of San Francisco [PSF] - Future Development Plans - F-108 Water Plan [Aperture cards]
006	129	1 - Aperture Cards	1971	Master Plan of Presidio of San Francisco [PSF] - Future Development Plans - F-109 Sanitary Sewer Plan [Aperture cards]
006	130	1 - Aperture Cards	1971	Master Plan of Presidio of San Francisco [PSF] - Future Development Plans - F-110 Electrical Plan [Aperture cards]
006	131	1 - Aperture Cards	1971	Master Plan of Presidio of San Francisco [PSF] - Future Development Plans - F-111 Street Lighting [Aperture cards]
006	132	1 - Aperture Cards	1971	Master Plan of Presidio of San Francisco [PSF] - Future Development Plans - F-112 Telephone Plan [Aperture cards]
006	133	1 - Aperture Cards	1971	Master Plan of Presidio of San Francisco [PSF] - Future Development Plans - F-113 Burglar Alarm and Air Raid Siren [Aperture cards]

Box	Folder	Series	Date	Folder Title
006	134	1 - Aperture Cards	1971	Master Plan of Presidio of San Francisco [PSF] - Future Development Plans - F-114 Fire Alarm Plans [Aperture cards]
006	135	1 - Aperture Cards	1971	Master Plan of Presidio of San Francisco [PSF] - Future Development Plans - F-115 Storm Drainage Plan [Aperture cards]
006	136	1 - Aperture Cards	1971	Master Plan of Presidio of San Francisco [PSF] - Future Development Plans - F-116 Recreation Plan [Aperture cards]
006	137	1 - Aperture Cards	1971	Master Plan of Presidio of San Francisco [PSF] - Future Development Plans - F-117 Tree Cover [Aperture cards]
006	138	1 - Aperture Cards	1973	Letterman Army Medical Center [LAMC] - Future Utility Plan / Utilities Development Plan [Aperture cards]
006	139	1 - Aperture Cards	1968-1971	Master Plan - Basic Information Maps and Future Development Plans - Fort Baker [FOBK] - 2/3 size: E-402 through E-419 [Aperture cards]
006	140	1 - Aperture Cards	1971	Master Plan - Basic Information Maps and Future Development Plans - Fort Barry [FOBR] - 2/3 size: E-506 through E-519 [Aperture cards]
006	141	1 - Aperture Cards	1971	Master Plan - Basic Information Maps and Future Development Plans - Fort Cronkhite [FOCR] - 2/3 size: E-606 through E-619 [Aperture cards]
006	142	1 - Aperture Cards	1970	Facility Criteria Quick Reference Chart; General Conversion Table [Aperture cards]
006	143	1 - Aperture Cards	1944-1973	Points of Interest - Newspaper Articles: Continental (Europe) Edition of Stars and Stripes: San Francisco At Your Feet - A Close Look at the Presidio [PSF] and Fort Point [FOPO] Wharf [Aperture cards]
006	144	1 - Aperture Cards	1978	Forms & Resources: Facilities Engineering Work Request DA Form 4283, Suspense Chart Blank (Monthly), Ex of Critical Path Preparation, MCAR Prog Development-Programming Cycle (AR 140-478), File Cabinet Specs [Aperture cards]
006	145	1 - Aperture Cards	1982	Technical Data Package List 10548062 - Document No. F10548062, Specs MIL-S-50667 - Armament Research and Development Command, October 12, 1982 [Aperture cards]
007	001	2 - Microfiche	1984	IFS [Integrated Facilities System] Reports - Daily, Weekly, Monthly, and Quarterly - EP&S [Engineering Plans and Services Division] [Microfiche]
007	002	2 - Microfiche	1980/03/31	Real Property Inventory [RPI]/Building Information Schedule [BIS] - PSF FOBK FOFU FOMA, USAR HAFB, Nike Travis AFB, Camp Parks, Various USARCs - March 31, 1980 [Microfiche]

Box	Folder	Series	Date	Folder Title
007	003	2 - Microfiche	1982-1983	SAILS [Standard Army Integrated Logistic System or Standard Army Intermediate Level Logistics System Supply] [Microfiche]
007	004	2 - Microfiche	1981-1983	SCIPMIS [Standard Civilian Personnel Management Information System] [Microfiche]
007	005	2 - Microfiche	1978-1985	SIDPERS [Standard Installation / Division Personnel System] [Unit Strength Report] [Microfiche]
007	006	2 - Microfiche	1982	STANFINS [Standard Army Finance Information System] [Microfiche]
007	007	2 - Microfiche	1981-1983	STARFIARS [Standard Army Financial Inventory Accounting and Reporting System] [Microfiche]
007	800	2 - Microfiche	1983/08/15	Army Privacy Notices: The Army Privacy Program - System Notices and Exemption Rules for Facilities Functions (AR 340-21-15) [Microfiche]
007	009	2 - Microfiche	1983/07/01	Office Management - Expendable/Durable Items (Except: Medical, Class V, Repair Parts, and Heraldic Items) (CTA 50-970) [Microfiche]
800	001	2 - Microfiche	1980-1984	Index of FORSCOM Subject-Numbered Publications and Blank Forms (FORSCOM Pamphlet 310-1), Index of Administrative Publications (DA Pamphlet 310-1) [Microfiche]
800	002	2 - Microfiche	1980	Index of Blank Forms (DA Pamphlet 310-2) [Microfiche]
800	003	2 - Microfiche	1980-1981	Index of Doctrinal, Training, and Organizational Publications (DA Pamphlet 310-3) [Microfiche]
800	004	2 - Microfiche	1980-1982	Index of Technical Publications (DA Pamphlet 310-4) [Microfiche]
800	005	2 - Microfiche	1981	Catalog of Abbreviations and Brevity Code (AR 310-50) [Microfiche]
800	006	2 - Microfiche	1980-1983	Index of Obsolete Publications and Forms (DA Pamphlet 310-99) [Microfiche]
800	007	2 - Microfiche	1981-1982	The Army Management Structure (AR 37-100-82) [Microfiche]
800	800	2 - Microfiche	1983	Army Master Data File [AMDF]: I&S Group, I&S Index, Base Level Commercial Data (Parts 1 and 2) [Microfiche]
800	009	2 - Microfiche	1984	Non-Government Organization Codes for Military Standard Contract Administration Procedures [MILSCAP] [Microfiche]
800	010	3 - Photographic Media	no date	Coastal Defenses & Batteries at PSF & BBC [FOBK FOBR FOCR] including Batteries Kirby, Duncan, Alexander[?], Spencer, Yates, Wagner, Point Bonita [Photographs, 4x5-inch Black & White]

Box	Folder	Series	Date	Folder Title
800	011	3 - Photographic Media	no date	Interior Image of Programmed Instruction Lab, PSF? [35mm Slide, Black and White]

Appendices

1. List of Abbreviations and Acronyms

Appendix 1

List of Abbreviations and Acronyms

Note: This list is not exhaustive.

6A Sixth Army

A/E Architect/Engineer

AA&E Arms, Ammunition, and Explosives

AAA Anti-Aircraft Artillery AAA Army Audit Agency AAF Army Air Field

AAFES Army and Air Force Exchange Service

AAP Advanced Acquisition Plan AAP Affirmative Action Program

AAPPES Army Automation Planning Programming and Evaluation System

AAR After Action Report

ABAG Association of Bay Area Governments

ABC Army Back Complaint
AC or A/C Air conditioning
AC Alternating Current

AC/DC Alternating Current / Direct Current

ACCET United States Army Child Care Evaluation Team

ACES Army Continuing Education System

ACHP Advisory Council on Historic Preservation

ACOE Army Community of Excellence
ACS Army Community Services
ACV Air Cuchion Vehicle

ACV Air Cushion Vehicle ADA Air Defense Artillery

ADAPCP Alcohol and Drug Abuse Prevention and Control Program

Adm. Administration Admin. Administration

ADOC United States Army Directorate of Contracting; Army records group code

ADODH United States Army Department of Defense Housing Office;

Army records group code

ADOIM United States Army Directorate of the Office of Information Management;

Army records group code

ADOL United States Army Directorate of the Office of Logistics;

Army records group code

ADP Automatic Data Processing

ADPC Automatic Data Processing Center

ADPCA United States Army Directorate of Personnel and Community Activities;

Army records group code

ADPE Automatic Data Processing Equipment
ADPS Automatic Data Processing System

ADPWA United States Army Directorate of Public Works Administrative Office;

Army records group code

ADPWE United States Army Directorate of Public Works Engineering Plans and

Services Division; Army records group code

ADPWEC United States Directorate of Public Works Army Contract Inspection

Office and Utility Sales Branch; Army records group code

ADPWEE United States Army Directorate of Public Works Environmental Office

under the Office of the Director; Army records group code

ADPWEM United States Army Directorate of Public Works Master Planning Branch

under the Engineering Plans and Services Division;

Army records group code

ADPWEMS United States Army Directorate of Public Works Space Management

Office under the Master Planning Branch within the Engineering Plans

and Services Division; Army records group code

ADPWH United States Army Directorate of Public Works Housing Division;

Army records group code

ADPWO United States Army Directorate of Public Works Operations and

Maintenance Division; Army records group code

ADPWR United States Directorate of Public Works Engineering Resource

Management Division; Army records group code

ADPWRB United States Directorate of Public Works Engineering Resource

Management Division Budget Office; Army records group code

ADPWRW United States Army Directorate of Public Works Work Reception and

Scheduling Branch under the Engineer Resource Management Division;

Army records group code

ADPWS United States Army Directorate of Public Works Supply & Storage

Division; Army records group code

AE Architectural / Engineering

AEC Army Corps of Engineers / Army Engineer Corps

AFB Air Force Base

AFCO Anchor Fence Company AFE Abbreviated Front End

AFGE American Federation of Government Employees

AFH Army Family Housing

AIDS Acquired Immunodeficiency Syndrome /

Acquired Immune Deficiency Syndrome

ALAIR United States Army Letterman Army Institute of Research;

Army records group code

ALAM United States Army Letterman Army Medical Center;

Army records group code

ALAMC United States Army Letterman Army Medical Center;

Army records group code

ALAMIH United States Army Letterman Army Medical Center Industrial Hygiene;

Army records group code

Alt. Alternative

AMC Army Materiel Command

AMEDD Army Medical Department (United States Army)

AMP Army Mobilization Plan

AMSA Area Maintenance Support Activity
ANZAC Australian and New Zealand Army Corps

AOB Annual Operating Budget
AOB Approved Operating Budget
APC Account Processing Codes

APF Appropriated Fund

APMO United States Army Provost Marshal Office; Army records group code

APORS Army Performance Oriented Reviews and Standards

App. Appendix

APPLAN Application Plan Apps. Applications

Apr. April

APWA American Public Works Association

AR Army Regulation

ARADCOM Army Air Defense Command

ARC Army Reserve Center

AREG Army Regulations; Army records group code

ARLOC Army Location

ARMS Automated Renewal Management System

ARNG Army National Guard / Army Reserve National Guard

ARRCOM Army Armament Material Readiness Command

ARTBASS Army Training Battle Simulation System

ASA Assistant Secretary of the Army ASCA Automatic Switch Company

ASIMS Army Standard Information Management System

ASIP Army Stationing and Installation Plan ASLA American Society of Landscape Architects

Asmy. Assembly

ASP Ammunition Storage Point / Ammunition Supply Point

ASPR Armed Services Procurement Regulations

Assess. Assessment
Assist. Assistance
Assoc. Association
Asst. Assistant

ATM Automated Teller Machine / Automatic Teller Machine

Aug. August

AUSA Association of the United States Army

AUV Administrative Use Vehicle

Ave. / Aves. Avenue / Avenues AWP Annual Work Plan

AWS Alternative Work Schedule

AWWA American Water Works Association

B Box Building B/n Between

BAAQMD Bay Area Air Quality Management District

BAQ Basic Allowance for Quarters

BAREPP Bay Area Regional Earthquake Preparedness Project

BART Bay Area Rapid Transit

BASOPS Base Operations

Batt. Battalion Batt. Battery

BBC Fort Baker, Fort Barry, and Fort Cronkhite

BBM Blocking Bracing Material

BBPCT Blocking, Bracing, Packing, Crating, and Tie-Down [Mobilization]

BBQ Barbeque / Barbeque

BCDC Bay Conservation and Development Commission

BFP Backflow Preventer
BG Brigadier General
Biblios. Bibliographies

BIM Basic Information Map

BIS Building Information Schedule

Bldg. / Bldgs. Building / Buildings

Blvd. Boulevard

BMAR Backlog of Maintenance and Repair BOM Bill of Materials / Bills of Materials

BOO Bachelor Officers' Quarters

BP Blueprint
BP Boiler Plant
BP Budget Program

BPA Blanket Purchase Agreement

Br. Branch

BRAC Base Realignment and Closure

BRACEP Base Realignment and Closure Execution Plan

BRACO Base Realignment and Closure Office

Brks. Barracks
Broch. Brochure

BRTF Base Realignment Task Force

BTMS Battalion Training Management System

Btry. Battery
Bull. Bulletin

c. Circa

C&PM Classification and Position Management

ca. Circa CA California

CA DOT California Department of Transportation

CAAF Crissy Army Air Field

CAC Citizen's Advisory Commission
CAC Civilian Advisory Committee
CAC Civilian Advisory Council

CAHHS California Association of Hospitals and Health Systems

Calif. California

CALTECH California Institute of Technology
CALTRANS California Department of Transportation

CAP Citizen's Action on the Presidio of San Francisco

CARC Chemical Agent Resistant Coating
CAS3 Combined Arms Services Staff School
CBR Chemical / Biological / Radiological
CCC California Conservation Corps

CCU Critical Care Unit

CDC Child Development Center

CDHS California Department of Health Services

CDS Child Development Services

CE Cost Estimate

CERFA Community Environmental Response Facilitation Act

CERL Construction Engineering Research Laboratory

CETA Civilian Employment Training Activity

CF Crissy Field

CFA Community and Family Activities

CG Commanding General Chem. / Chems. Chemical / Chemicals

CHEMOPS Corps of Engineers Mobilization and Operations Planning System

CI Cast-iron

CID Criminal Investigation Division

CIDC Criminal Investigation Division Command

Cir. Circular
Circ. Circular
Cl2 Chlorine gas

CLRT Command Logistics Review Team

CMD Command

CMMC California Marine Mammal Center, Fort Cronkhite

CMS Central Material Service

Cntr. Center
Co. Company
CO2 Carbon Dioxide

COB Command Operating Budget

COE Corps of Engineers (United States Army)

COFT Conduct of Fire Trainer

Commissary

COMPACT Consolidation of Military Personnel

COMPT Comptroller

CONARC Continental Army Command

Cond. Condensate
Conf. Conference
CONPLAN Contingency Plan
Consol. Consolidated

Construct. Construction
Consult. Consultation
Contrs. Contracts
Conv. Conversion

CONUS Continental United States

COR Contracting Officer Representative

Corp. Corporation Corresp. Correspondence

COSMOS Centralization of Supply Management Operations
COTR Contracting Officer's Technical Representative

CPB Consolidated Property Book

CPBO Consolidated Property Book Office

CPM Critical Path Method

CPMC Capital Purchase and Minor Construction Program

CPO Civilian Personnel Office CQC Construction Quality Control

CRC Construction Requirement Committee
CRCP Civilian Resource Conservation Program

CRD Community Recreation Division
CSJF Case Study and Justification Folder

CSM Command Sergeant Major

CT Computerized Tomographic (as in CT Scanner)

CTMP Continental United States Telephone Modernization Program

Ctr. Center Cts. Courts

CVWF Centralized Vehicle Washing Facility

CY Calendar Year

DA Department of the Army

DAB Dial-A-Boss

DAIR Detrick Army Institute of Research [Fort Detrick, Maryland]

DARCOM Department of Army Materiel Development and Readiness Command

DARP Defense Access Road Program

DASA Deputy Assistant Secretary of the Army
DAT Developmental Assessment Team
DBFR Domestic Base Factors Report

DC Direct Current

DCDR Deputy Combatant Commander

DCSIM Deputy Chiefs of Staff for Information Management

DCSOPS Deputy Chief of Staff for Operations

DCSPA Deputy Chief of Staff, Personnel, and Administration

DDEH Deputy Director Engineering and Housing

DDN Defense Data Network

DE District Engineer (Sacramento)

Dec. December

Decomm. Decommission / Decommissioning

DEH United States Army Directorate of Engineering and Housing

Demo. Demolition

DENTAC United States Army Dental Activity

Dept. Department
Det. Detachment
Det. Determination
Dev. Development

DFAE Directorate of Facilities and Engineering

DG Design Guide

DHS Department of Health Services
DIS Defense Investigative Service

DISN Defense Information Proposed System Network

Dist. Distribution

Div. / Divs. Division / Divisions

DLI Defense Language Institute
DMAR Deferred Maintenance and Repair

DO Delivery Order

DOC Directorate of Contracting (United States Army)

Doc. / Docs. Document / Documents
DOD Department of Defense

DODHF Department of Defense Housing Facility (Novato, California)

DOI Department of the Interior

DOIM Directorate of Information Management (United States Army)
DOL Directorate of the Office of Logistics (United States Army)

DOT Department of Transportation

DPCA Directorate of Personnel and Community Activities (United States Army)
DPTM Director, Plans, Training, Mobilization (United States Army Corps of

Engineers)

DPTMSEC Directorate of Plans, Training, Mobilization, and Security

DPTSEC Directorate of Plans, Training, and Security
DPW United States Army Directorate of Public Works

DR Design Review

Dr. Doctor Dr. Drive

DRA Defense Relocation Account

DRC Directorate of Reserve Component Support
DRCS Division of Reserve Components Support

DRM Directorate of Resource Management (United States Army)

DRMO Defense Reutilization Marketing Office

DRN Document Reference Number
DSCLOG Deputy Chiefs of Staff for Logistics

Drwg. Drawing
DS Downstream

DSN Defense System Network Dwg. / Dwgs. Drawing / Drawings

DSAH Defense Supply Agency Handbook

DVQ Distinguished Visitors' Quarters
DWQA Drinking Water Quality Analysis
DWSP Drinking Water Surveillance Program

E East

E&S Engineering Services
EA Environmental Assessment
EBS Environmental Baseline Study

ECIP Energy Conservation Investment Program

Econ. Economic

ECT Engineer Center Team

Ed. Education EDATE Effective Date

EDP Environmental Differential Pay

EEAP Energy Engineering Analysis Program

EEO Equal Employment Opportunity

EEOO Equal Employment Opportunity Office / Officer

EFB East Fort Baker

EHASP Engineering and Housing Advanced Studies Program

EIA Environmental Impact Assessment
EIP Engineering Installation Package
EIR Environmental Impact Report

EIRS Engineering Improvement Recommendation System

EIS Environmental Impact Statement

Elec. / Elect. Electric / Electrical
EM Engineer Manual
EM Enlisted Medical
EM Enlisted Men's

EMCS Energy Monitoring and Control Systems

Emergency

EMMCA Exigent Minor Military Construction, Army

EMS Emergency Medical Support Eng. Engineer / Engineering

Engineer. Engineering

Enviro. Environment / Environmental

EO Executive Order

EOC Emergency Operations Center EOD Explosive Ordnance Disposal

EODCC Explosive Ordnance Detachment Charlie Company

EP Engineer Pamphlet (United States Army Corps of Engineers)
EP&S / EPS / EPSD Engineering Plans and Services Division (United States Army)

EPA Environmental Protection Agency EPP Emergency Preparedness Plan

EO Earthquake

EQCC United States Army Environmental Quality Control Committee

Equip. Equipment

ERDA United States Energy Research and Development

ERMD Engineer Resources Management Division

ERP Earthquake Response Plan ES Engineering Services

EtO Ethylene oxide [Type of sterilizer for medical equipment]

Eval. / Evals. Evaluation / Evaluations

EW Enlisted Women

Exec. Executive Extr. Exterior

F Folder F's / Fs Folders

F&AD Finance and Accounting Division

FA Finance and Accounting
FAA Functional Area Assessment

FACAT Family Advocacy Command Assistance Team FACMT Family Advocacy Case Management Team

FAPABS United States Army Forces Command Automated Programming and

Budgeting System

FAR Federal Acquisition Regulation FBI Federal Bureau of Investigation

FC Field Circular FCC Family Child Care

FCCSAP Family Child Care Subsidy Assistance Program

FDA Food and Drug Administration FDMP Future Development Master Plan

FDP Future Development Plan FE Facilities Engineering

FEAP Facilities Engineer Apprenticeship Program
FEMA Federal Emergency Management Agency

FEMCAP Facilities Engineering Military Construction Army Project

FEMS Facilities Engineering Management System
FEORP Federal Equal Opportunity Recruitment Program

FESA Facilities Engineering Support Agency

FH Family Housing

FHO Family Housing Office FISTV Fire Support Team Vehicle

Fldr / Fldrs Folder / Folders
FM Field Manual
FMAS Fort Mason

FMP Forest Management Plan

FMS/AC Facility Mapping System for AutoCAD

FOBK Fort Baker
FOBR Fort Barry
FOCR Fort Cronkhite
FOFU Fort Funston

FOIA Freedom of Information Act

FOMA Fort Mason FOMI Fort Miley FOP Found on Post FOPO Fort Point

FORMDEPS United States Armed Forces Command Mobilization and Deployment

Planning System

FORSCOM United States Armed Forces Command

FOSC Fort Scott

FPBG United States Army Forces Command Program Budget Guidance

FPIC Federal Property Information Checklists

FPORI Fire Protection Operational Readiness Inspection

FRL Facility Requirements List

FSIP United States Armed Forces Command Stationing and Installation Plan

FSP Facility Support Plans

FTLEW United States Army Fort Lewis Sub-installation Engineering Group; Army

records group code

FW Fresh Water [?]

FWS Flight and Weapons Simulator

FWT Fresh Water Tank [?]

FY Fiscal Year

GC Golf Course GE General Electric

Gen. General

GFOQ General/Flag Officer's Quarters

GGB Golden Gate Bridge

GGBH&TD Golden Gate Bridge Highway and Transportation District

GGNRA Golden Gate National Recreation Area

GH Guest Housing

GM General Maintenance GMP General Management Plan

GOGA Golden Gate National Recreation Area Park Acronym

GOQ General Officer Quarters
Govt. / Govts. Government / Governments
GPA General Purpose Administration
GSA General Services Administration
GTE General Telephone and Electronics

Gym. Gymnasium

HAAF Hamilton Army Air Field

HABS Historic American Building Survey

HAFB Hamilton Air Force Base

Harass. Harassment

HASC House Appropriations Subcommittee

Hazard / Hazardous

HAZMAT Hazardous Materials

HEW Health, Education, Welfare

HHD Headquarters and Headquarters Detachment HHIM Health Hazard Information Module (U.S. Army)

Hist. History / Historical

HIV Human Immunodeficiency Virus

HOMES Housing Operations Management System

HPS High Pressure Sodium (Lighting)

HO Headquarters

HQCB United States Army Headquarters Command Battalion;

Army records group code

HQDA Headquarters, Department of the Army

HR Hand Receipt
HR Hospital Regulation
HR House Report

HRA Health Risk Appraisal
HRI Heat Recovery Incineration
HSC Health Services Command

Hsg Housing

HSPS Highway Safety Program Standard

HVAC Heating, Ventilation, and Air Conditioning

IAC Installation Area Coordination
IAMP Integrated Army Mobilization Plan

ICARPUS Installation Commander's Annual Real Property Utilization Survey

ICQ Installation Commander's Quarters

ICU Intensive Care Unit

ID Identification

IDS Intrusion Detection System

IFBInvitation for BidsIFCIntegrated Fire ControlIFEIdeas for Excellence

IFS Integrated Facilities System

IG Inspector General IH Industrial Hygiene

IHIP Industrial Hygiene Implementation Plan
IHPC Installation Historic Preservation Committee

IJO Individual Job Order

IMC Internal Management ControlIMS Installation Management System

IMWRF Installation Morale, Welfare, and Recreation Fund

Inc. Incorporated

Incl. Includes / Including

Info. Information

INSCOM United States Army Intelligence and Security Command

Inspect. Inspection

Inst.InstructionsInv.InventoryInvest.Investigation

IOE Ideas of Excellence

IPB Installation Planning Board

IPR In-Progress Review IQ Indefinite Quantity IRAC Internal Auditors

IRETS Infantry Remoted Target System

ISB Installation Support Book

ISC Information Systems Command
ISSA Interservice Support Agreement
ITE Institute of Transportation Engineers

JACHO Joint Commission on Accreditation of Healthcare Organization

JAG Judge Advocate General

Jan. January

JCAH Joint Commission on Accreditation of Hospitals
JIRSG Joint Interservice Regional Support Group

JO or J/O Job Order

JOC Job Order Contract JOR Job Order Request

J-SIIDS / JSIIDS Joint-Service Interior Intrusion Detection System

Jr. Junior

JRS Joint Reporting Structure
JTPA Job Training Partnership Act

KV Kilovolt KW Kilowatt

L&E Labor and Equipment
LA Letterman Auxiliary
LAH Letterman Army Hospital

LAIR Letterman Army Institute of Research

LAMC Letterman Army Medical Center

LCA Logistics Control Activity
LF Linear Foot / Linear Feet
LGH Letterman General Hospital
LIIP Line Item Improvement Program

LO Lubrication Order

LOGCAP Logistics Civil Augmentation Program

LOHHI Local Occupational Health Hazards Inventory

LOI Letter of Instruction

LR Long Range

LRCP Long Range Construction Program

LT Lieutenant

LTC Lieutenant Colonel LTG Lieutenant General

LUSAH Letterman United States Army Hospital

M&A Management and Administration

M&R Maintenance and Repair M&S Maintenance and Services

MACAP Military Assistance to Civil Authorities Plan

MACOM Army Major Command

Maint. Maintenance

MAIT Major Accident Investigation Team

MAMC Madigan Army Medical Center [Fort Lewis, Washington]

Mar. March

MARFORRES Marine Forces Reserve

MARKS Modern Army Record Keeping System

MARS Military Affiliate Radio System

MASAQHE Major Actions Significantly Affecting the Quality of the Human

Environment

MCA Military Construction, Army

MCAR Military Construction, Army Reserve

MCCET Army Major Command (MACOM) Child Care Evaluation Team

MCIS Multichannel Initial System

M.D. Medical Doctor

Med. Medical

Memo. / Memos. Memorandum / Memoranda MEP Mobilization Expansion Plan

MEPCOM Military Enlistment Processing Command Station

MEPRS Medical Support Equipment Programming and Reporting System

MEPS Military Enlistment Processing Command Station

MES Management Engineering System

MF Microfiche Mgg. Manufacturing

MFM Membrane Filter Method

MFPS Mobilization Facilities Planning System

MG Major General Mgmt. Management MH Manhole

MI Military Intelligence
MIA Missing In Action

Mil. Military

MILES Multiple Integrated Laser Engagement System
MILPERCEN United States Army Military Personnel Center

MILSCAP Military Standard Contract Administration Procedures

Mins. Minutes

MIOH Management Indicators for Occupational Health MIPR Military Interdepartmental Purchase Requests

Misc. Miscellaneous

MLC Military Law Committee

MM Millimeter

MMC Marine Mammal Center

MMCA Minor Military Construction, Army

MMCAR Minor Military Construction, Army Reserve

MMP Mobilization Master Plan MOA Memorandum of Agreement MOBEX Mobilization Exercises

Mobiliz. Mobilization

MOBREM Mobilization Base Requirements Model

MOBTDA Mobilization Table of Distribution and Allowances

Mod. / Mods. Modification / Modifications

Modern. Modernization

MOI Memorandum of Instruction
MOU Memorandum of Understanding

MP Master Plan
MP Military Police
MPH Miles Per Hour

MPI Military Police Investigations
MPRC Multipurpose Range Complex

MS Manual Series

MS-3 Manpower Staffing Standards System
MSA Mine Safety Appliances Company
MSAD Military Sports Administration Branch

MSDS Material Safety Data Sheet

MSO Minor Service Order

Mt. View Mountain View, California

MTBSP Mobilization Troop Basis Stationing Plan

Mtg. / Mtgs. Meetings

MTMC Military Traffic Management Command

MTMCTEA Military Traffic Management Command Transportation Engineering

Agency

MTMTS Military Traffic Management and Terminal System MTOE Modification Table of Organization and Equipment

MUNI San Francisco Municipal Railway

MUSARC Major United States Army Reserve Command

MWR Morale, Welfare, and Recreation Plan

MYPLAN Multi-Year Plan

N North N Number

NAER National Architectural and Engineering Record

NAF Non-Appropriated Funds

NAFMC Non-Appropriated Fund Major Construction Program

NARA National Archives and Records Administration

NASA National Aeronautics and Space Administration

NB New Box

NBS National Bureau of Standards

NCAMP Northern California Association of Military Planners

NCO Non-commissioned Officers'
NDP National Disaster Plan

NE Northeast

NEPA National Environmental Policy Act /

National Environmental Protection Act

NFPA National Fire Protection Agency

NHPA National Historic Preservation Act of 1966

NHS National Historic Site
NIF Non-Industrial Facilities
No. / Nos. Number / Numbers

Nov. November

NPDES National Pollutant Discharge Elimination System

NPS National Park Service

NTFS National Technical Information Service NTSB National Transportation Safety Board

NWRB New Work Review Board NWX Northwest Corridor [Transit]

O Club Officers' Club O2 Oxygen

O&M Operation and Maintenance

O&MA Operation and Maintenance, Army

OAB Oakland Army Base

OAC Office of Architecture and Construction

OAP Operator Assistance Program

OASA Office of the Assistant Secretary of the Army

OCE Office of the Chief of Engineers

Oct. October

Ofc. / Ofcs. Office / Offices
OH Occupational Health

OHMIS Occupational Health Management Information System

OMA Operation and Maintenance, Army

OMAR Operation and Maintenance, Army Reserve

OMB Office of Management and Budget

Ops. Operations

ORC Organized Reserve Corps

Org. / Orgs. Organization / Organizations / Organizational

OS Oversize

OSHA Occupational Safety and Health Act of 1970 OSID Operation and Systems Integration Division

OTAR Over-The-Air-Rekey
OWC Officers' Wives Club

OWCP Office of Workers' Compensation Program

P-TDA Provisional Table of Distribution and Allowances

PAGC Presidio Army Golf Club PAGC Presidio Army Golf Course

Pam. Pamphlet

PAM Presidio Army Museum

Pamph. Pamphlet

PAO Public Affairs Office

PAR Planning Association – Richmond Area (San Francisco)

PARR Program Analysis Resource Review

PAX Programming and Execution

PB Property Book

PBAC Program Budget Advisory Committee

PBB Project Briefing Book PBO Property Book Office PC Personal Computer

PCB Polychlorinated Biphenyls

PCIP Productivity Capital Investment Program

PCTDRS Personal Computer Technical Data Reporting System

PDB Project Development Brochure

PERFACT Performance Factor

Perm. Permanent

PFCU Pentagon Federal Credit Union

PFE Preliminary Front End

PFGGNRA People for a Golden Gate National Recreation Area

PFT Pulmonary Function Test
PG&E Pacific Gas and Electric
PGC Presidio Golf Club
PGC Presidio Golf Course

PH Phase

PHRH Primary Hand Receipt Holder

PHS Public Health Service

PHSH Public Health Service Hospital
PIB Project Information Book
PIF Productivity Investment Fund
PIM Pipeline Insulation Method

PIMDIP Presidio of San Francisco Installation Mobilization and Deployment

Improvement Program

PL Public Law

PM Preventive Maintenance

PM&C Position Management and Classification PMI Preventive Maintenance Inspection

PMO Provost Marshal Office

PN Project Number POC Point of Contact

POC Presidio On Call Crew POE Port of Embarkation

POL Petroleum, Oil, and Lubricants
POOM Presidio Officers' Open Mess
POSH Prevention of Sexual Harassment

POW Prisoner of War

POWC Presidio Officers' Wives' Club

PP Power Plant

PPIE Panama-Pacific International Exposition

PPP Priority Placement Program

PR Post Request

PR&C Purchase Request and Commitment

PRC Presidio Riding Club

Prelim. Preliminary
Prep. Preparation
Preserv. Preservation
Prev. Prevention

PRFTA Parks Reserve Forces Training Area

PRLOG Purchase Request Log PROFS Professional Office System

Prog. / Progs. Program / Programs

Progm. Program

Proj. / Project / Projects

Prop. Property
Prop. Proposition

PROSPECT Proponent Sponsored Engineer Corps Training

PRV Pressure Reducing Valve PSF Presidio of San Francisco

PSF-CIAPS Presidio of San Francisco Customer Integrate Automated Procurement

System

PSF-ROMODNE Reception and Onward Movement of Department of Defense

Noncombatant Evacuees (United States Department of Defense)

Pub. Publication

PVC Polyvinyl Chloride PWB Public Works Bulletin

PWRS Prepositioned War Reserve Materiel Requirements

PWS Performance Work Statement

PX Post Exchange PYC Presidio Yacht Club

QA Quality Assurance
QM Quartermaster
Qtr / Qtrs Quarter / Quarters

R/U Repairs and Utilities
R&I Repair and Improvement

R&U Repairs and Utilities

RAC Religious Activities Center RAP Remedial Action Plan

RBAAP Riverbank Army Ammunition Plant

RC Reserve Center

Rd. Road
RE Real Estate
RE Regarding
Rec. Recreation

Rec. / Recs. Record / Records

Reg. Regiment

Reg. / Regs. Regulation / Regulations

Reorg. Reorganization

Repl. Replace
Req's. Requirements
Res. Resources

Rev. Revised / Revision
RFP Request for Proposal
RIF Reduction in Force

RIJO Reoccurring Individual Job Order / Repetitive Individual Job Order

Rm. Room

ROMODNE Reception and Onward Movement of Department of Defense

Noncombatant Evacuees

RP Real Property

RPI Real Property Inventory

RPMA Real Property Maintenance Activity

Rpr. / Rprs. Repair / Repairs Rpt. / Rpts. Report / Reports

RR Railroad

RTP Richmond Transport Project

RUOL Repairs and Utilities Operating Log

RV Recreational Vehicle

SAACONS Standard Army Acquisition Contract System

Sacto. Sacramento

SAEDA Subversion and Espionage Directed Against the Army

SAILS Standard Army Integrated Logistic System

SAME Society of Military Engineers

SAMUC Surfaced Areas Material Utilization Catalog

SB Supply Bulletin SC Supply Catalog

Sched. Schedule

SCIPMIS Standard Civilian Personnel Management Information System

SCOTT Single Channel Objective Tactical Terminal

SD Storm Drain

SDHS State Department of Health Services

SF San Francisco SF Standard Form

SFBCDC San Francisco Bay Conservation and Development Commission

SFC Sergeant First Class

SFCC San Francisco Conservation Corps

SFLPB San Francisco Landmarks Preservation Board

SFMUNI San Francisco Municipal Railway SFPL San Francisco Public Library

SFUSD San Francisco Unified School District

SH Self Help

SHC Self Help Center

SHCP Sacred Heart Cathedral Preparatory

SHORAD Short Range Air Defense

SHPO State Historic Preservation Office / State Historic Preservation Officer

Shts. Sheets

SIDPERS Standard Installation / Division Personnel System

SIGACTS Significant Activities SJA Staff Judge Advocate

SLEEP Silent Lightweight Electric Energy Plant

SMO Space Management Office SMP Scheduled Maintenance Platform

SO Service Order SO Special Order

SOHAC Safety and Occupational Health Advisory Council

SOO Standing Operation Order

SOP Standing Operating Procedure / Standing Operation Procedure

Spec. / Specs. Specification / Specifications

SPS Supplemental Programs and Services

SPUR San Francisco Planning and Urban Renewal Association

SR Senate Report

SRT Standard Remote Terminal

SSFBA Save San Francisco Bay Association

SSSC Self Service Supply Center

St. Saint

St. / Sts. Street / Streets

STAIRS Stable Annual Investment for Renewal of Systems Program

STAMMIS Standard Army Multi-Command Management Information System

STANFINS Standard Army Finance Information System

STARFIARS Standard Army Financial Inventory Accounting and Reporting System

Stat. / Stats. Statistic / Statistics

STCAP Special Threats Counteraction Plan

Std. Standard Stdy. Study

STOL Short Take-Off and Landing SUBUP Substandard Upgrade Program

Suppl. Supplement

Svc. / Svcs. Service / Services

Swgr. Switchgear

SYETP Summer Youth Employment and Training Program

Sys. / Syst. / Systs. System / Systems

T&T TDA Transfer and Transition Table of Distribution and Allowances

TA Technical Assistance

TAADS The Army Authorization Documents System

TACSATCOM Tactical Satellite Communications

TAG Technical Advisory Group

TAMMS The Army Maintenance Management System

TAP The Army Plan

TASC Training and Audiovisual Support Center

TAV Technical Assistance Visit

TB Technical Bulletin TC Training Circular

TCC Telecommunications Center

TCC/DPI Telecommunications Center / Data Processing Installation

TDA Table of Distribution and Allowances

Tech. Technical

TERF Tabulation of Existing and Required Facilities

THREATCON Threat Condition

Thru Through

TI Treasure Island
TL Technical Letter
TM Technical Manual

TMP Transportation Motor Pool

TN Technical Note

Tng. Training

TOE Table of Organization and Equipment

TR Technical Report

TRADOC Training and Doctrine Command, United States Army

TV Television

TVA Tennessee Valley Authority

UC University of California

UCSF University of California at San Francisco

UFAS Uniform Federal Accessibility Standard (Americans with Disabilities Act)

UFR Unfinanced Requirements
UFRS Unfinanced Requirements
ULP Unfair Labor Practices

Unsched. Unscheduled

UPH Unaccompanied Personnel Housing

UPS Uninterrupted Power Supply / Uninterrupted Power System

URR Unconstrained Requirement Report

US Upstream

US / U.S. United States of America

USA MILPERCEN United States Army Military Personnel Center

USAAA United States Army Audit Agency

USACAPOC United States Army Civil Affairs and Psychological Operations Command

USACC United States Army Communications Command

USACE United States Army Corps of Engineers

USACERL United States Army Construction Engineering Research Laboratory

USACIDC United States Army Criminal Investigation Command USAEHA United States Army Environmental Hygiene Agency

USAEHSC United States Army Engineering and Housing Support Center USAFESA United States Army Facilities Engineering Support Agency

USAG United States Army Garrison

USAIDR United States Army Institute of Dental Research
USAISC United States Army Information Systems Command

USAMC United States Army Material Command

USAMILPERCEN United States Army Military Personnel Center

USAR United States Army Reserve

USARC United States Army Reserve Center USARF United States Army Reserve Forces

USASAC United States Army Security Affairs Command

USATEA United States Army Transportation Engineering Agency
USATHAMA United States Army Toxic and Hazardous Materials Agency

USCG United State Coast Guard

USDA United States Department of Agriculture

USEMCO Universal Sanitary Equipment Manufacturing Company

USF University of San Francisco

USNRC United States Nuclear Regulatory Commission

USO United Service Organization

USPHSH United States Public Health Service Hospital

USPS United States Postal Service

USSR Union of Soviet Socialist Republics

UST Underground Storage Tank

USTR Underground Storage Tank Removal

Utiliz. Utilization

UVB Vacuum Vaporizing Well

V Volume

VA Veterans Administration / Veterans Affairs

VC Visitor Center

VDT Video Display Terminal

Veh. Vehicle Vet. Veterinary

VFR Visual Flight Rule

VHA Variable Housing Allowance

VHS Video Home System; Videotape cassette

Vol. / Vols. Volume / Volumes

VOQ Visiting Officers' Quarters

Vs. Versus

VSIP Voluntary Separation Incentive Pay

VTC Video Teleconferencing

 $\begin{array}{cc} W & West \\ w/ & With \end{array}$

WAC Women's Army Corps WAGs Waste Anesthetic Gas

WH Warehouse

WHP Wellhead Protection Program

WMIR Western Medical Institute of Research [see LAIR]

WO or W/O Work Order

WORSAMS World Wide Organization Structure – Army Medical Support

WRAIR Walter Reed Army Institute of Research WRRC Western Region Recruiting Command

WTP Water Treatment Plant

WWII World War Two

WWMCCS World Wide Military Command and Control System

YCC Youth Conservation Corps

YMCA Young Men's Christian Association

Yr. Year